

CGA LICENCED PREMISES

© 2024 CACI Limited and all other applicable third party notices (CGA) can be found at www.caci.co.uk/copyrightnotices.pdf

Area: P04669_Kings Way, Stoke on Trent, ST4 1JB Base: Great Britain

Year: 2023

Licence Type	Profile	Per 1000 Pop (Area)	Per 1000 Pop (Base)	Index	0	100	200
Pubs & Full On	37	129.9	81.7	159			
Proprietary Club	1	3.5	7.3	48			
Registered Club	6	21.1	28.2	75			
Restaurant	4	14.0	32.1	44			
Residential	0	0.0	2.7	0			

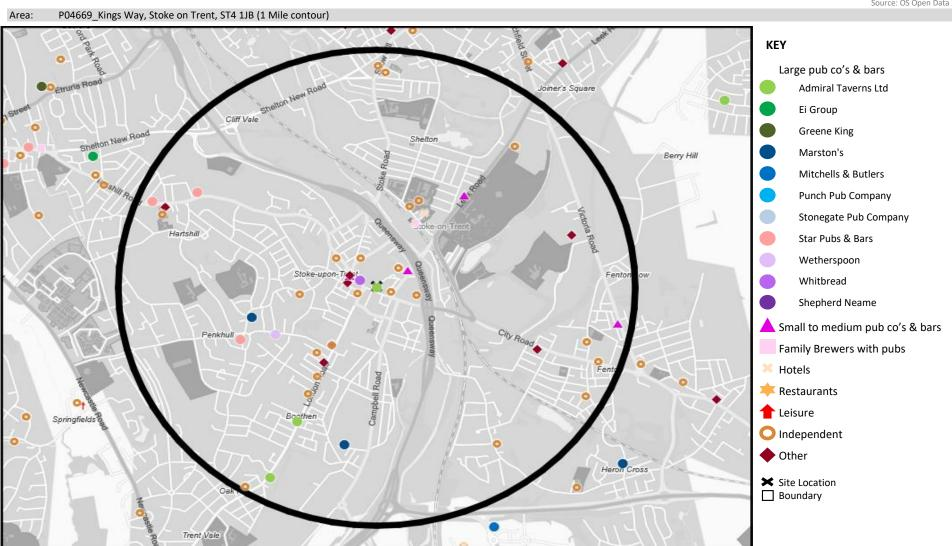
Name	Description	License Type	Owner Name	Postcode
Hanley Masonic Club	Independent Free	Registered Club	Independent Free	ST 1 4NA
Wheatsheaf	Wetherspoons GB	Pubs & Full On	Wetherspoons GB	ST 4 1BU
Liquor Vaults	Amber Taverns	Pubs & Full On	Amber Taverns	ST 4 1DB
Glebe	Joule's Brewery	Pubs & Full On	Joule's Brewery	ST 4 1HG
Stoke Town Hall	Independent Free	Pubs & Full On	Independent Free	ST 4 1HH
White Star	Admiral Taverns Ltd	Pubs & Full On	Admiral Taverns Ltd	ST 4 1JB
Staff Of Life	*Other Small Retail Groups	Pubs & Full On	*Other Small Retail Groups	ST 4 1NL
North Stafford Hotel	Britannia Hotels	Pubs & Full On	Britannia Hotels	ST 4 2AE
Terrace Inn	Dorbiere	Pubs & Full On	Dorbiere	ST 4 2BW
Foaming Tankard	Dorbiere	Pubs & Full On	Dorbiere	ST 4 2JX
British Pottery Mnfrs FedClub	Independent Free	Registered Club	Independent Free	ST 4 2SA
Bench & Bar	Independent Free	Pubs & Full On	Independent Free	ST 4 3AJ
Gardeners Retreat	Marston's	Pubs & Full On	Marston's	ST 4 4BJ
Terrace Inn	*Other Small Retail Groups	Pubs & Full On	*Other Small Retail Groups	ST 4 4NB
Jollees Cabaret Venue	Independent Free	Pubs & Full On	Independent Free	ST 4 5AG
Wellington Inn	Admiral Taverns Ltd	Pubs & Full On	Admiral Taverns Ltd	ST 4 5AN
Cottage Inn	Admiral Taverns Ltd	Pubs & Full On	Admiral Taverns Ltd	ST 4 5AU
Albert	Independent Free	Pubs & Full On	Independent Free	ST 4 5DA
Terrace Inn	Stonegate Pub Company	Pubs & Full On	Stonegate Pub Company	ST 4 5DG
Greyhound Inn	Star Pubs & Bars	Pubs & Full On	Star Pubs & Bars	ST 4 5DW
Oakhill Bowls & Recreation Club	Independent Free	Registered Club	Independent Free	ST 4 5NN
Sutherland Arms	Unknown	Pubs & Full On	Unknown	ST 4 5RW
Beehive Inn	Independent Free	Pubs & Full On	Independent Free	ST 4 7HU
Jolly Potters	Star Pubs & Bars	Pubs & Full On	Star Pubs & Bars	ST 4 7NH
Robin Hood	Unknown	Pubs & Full On	Unknown	ST 4 7NR
Bombay Club	Independent Free	Pubs & Full On	Independent Free	ST 4 7NR
Noahs Ark	Star Pubs & Bars	Pubs & Full On	Star Pubs & Bars	ST 4 7NX
Commercial Inn	*Other Small Retail Groups	Pubs & Full On	*Other Small Retail Groups	ST 4 7QE
Olde Bull & Bush	Independent Free	Pubs & Full On	Independent Free	ST 4 7QT
Fenton Community Centre	Independent Free	Registered Club	Independent Free	ST 4 2PT
Kings Hall	Independent Free	Pubs & Full On	Independent Free	ST 4 1HH
Marquis Of Granby	Marston's	Pubs & Full On	Marston's	ST 4 7LA
Ye Olde Manor Inne	Independent Free	Pubs & Full On	Independent Free	ST 4 2PT
Rep Theatre	Independent Free	Pubs & Full On	Independent Free	ST 4 2TR
Buzz Bingo	Gala Group	Proprietary Club	Gala Group	ST 4 2HX
North Staffs Conference Centre	Independent Free	Pubs & Full On	Independent Free	ST 4 7NY
Musician	Independent Free	Pubs & Full On	Independent Free	ST 4 2QA
Georgia Browns	*Other Small Retail Groups	Pubs & Full On	*Other Small Retail Groups	ST 4 1DB
Haven Suite	Independent Free	Pubs & Full On	Independent Free	ST 4 1LP
Planet Bollywood	Independent Free	Restaurant	Independent Free	ST 4 1HP
Miso	Independent Free	Restaurant	Independent Free	ST 4 7QE
Mirchi	Independent Free	Restaurant	Independent Free	ST 1 4LY
Staffordshire University	Independent Free	Registered Club	Independent Free	ST 4 2DE
Fenton Cricket Club	Independent Free	Registered Club	Independent Free	ST 4 4JU
London Road Ale House	Independent Free	Pubs & Full On	Independent Free	ST 4 5AA
Bod	Titanic	Pubs & Full On	Titanic	ST 4 2AA
Bru	Independent Free	Pubs & Full On	Independent Free	ST 4 1NH
Quarter At Potbank	Independent Free	Restaurant	Independent Free	ST 4 1QQ



MAP OF AREA

© 2024 CACI Limited and all other applicable third party notices (CGA) can be found at www.caci.co.uk/copyrightnotices.pdf

Source: OS Open Data 2018







CATEGORY GROUP TYPE MAP WHAT IS ACORN?

ACORN CATEGORY PROFILE - HOUSEHOLDS

© 2024 CACI Limited and all other applicable third party notices (Acorn) can be found at www.caci.co.uk/copyrightnotices.pd

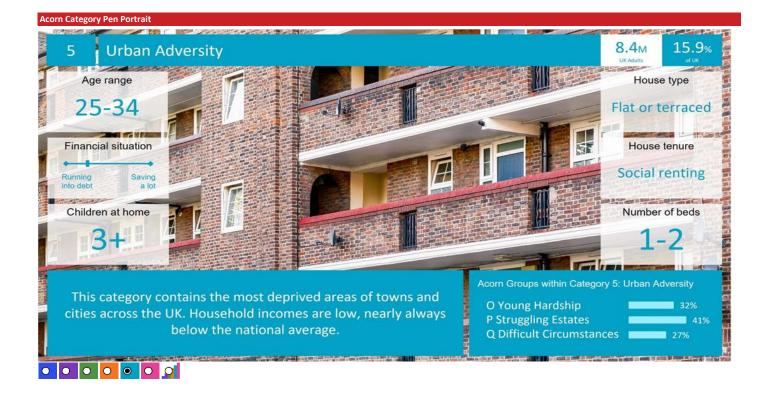
Area: P04669_Kings Way, Stoke on Trent, ST4 1JB (1 Mile contour)

Total households

Base: Great Year: 2023

Acorn Cat	egory D	escription	Area Profile	% for Area	% for Base	Index 0	100	200
0	1	Affluent Achievers	233	1.9	22.1	9		
0	2	Rising Prosperity	395	3.2	10.2	31		
0	3	Comfortable Communities	1,975	16.0	26.5	60		
0	4	Financially Stretched	3,683	29.8	23.7	126		
(5	Urban Adversity	5,941	48.1	17.2	280		
0	6	Not Private Households	134	1.1	0.3	315		
O	Graph	1						

12,361









CATEGORY GROUP TYPE MAP WHAT IS ACORN?

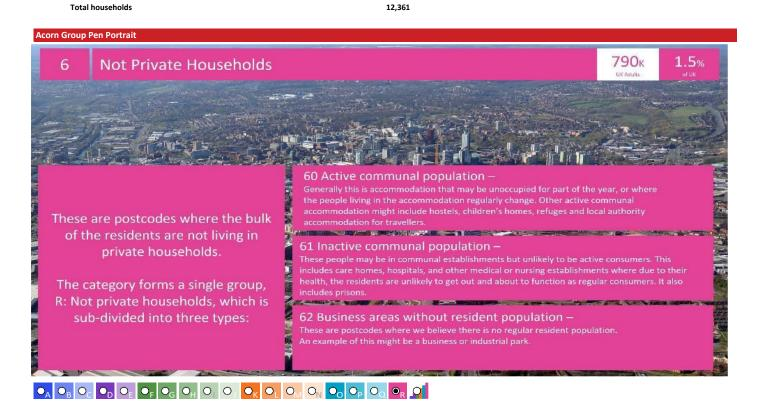
ACORN GROUP PROFILE - HOUSEHOLDS

© 2024 CACI Limited and all other applicable third party notices (Acorn) can be found at www.caci.co.uk/copyrightnotices.pd

Area: P04669_Kings Way, Stoke on Trent, ST4 1JB (1 Mile contour)

Base: Great E Year: 2023

Group De	scription	Area Profile	% for Area	% for Base	Index 0	100	
1. Afflue	nt Achievers						
1.A	Lavish Lifestyles	0	0.0	1.1	0		
1.B	Executive Wealth	29	0.2	11.3	2		
1.C	Mature Money	204	1.7	9.6	17		
2. Rising	Prosperity						
2.D	City Sophisticates	0	0.0	3.8	0		
2.E	Career Climbers	395	3.2	6.4	50		
3. Comfo	rtable Communities						
3.F	Countryside Communities	0	0.0	5.7	0		
3.G	Successful Suburbs	107	0.9	6.0	15		
3.H	Steady Neighbourhoods	651	5.3	7.4	71		
3.1	Comfortable Seniors	71	0.6	2.9	20		
3.J	Starting Out	1,146	9.3	4.6	204		
4. Financ	ially Stretched						
4.K	Student Life	847	6.9	2.5	273		
4.L	Modest Means	1,448	11.7	8.0	147		
4.M	Striving Families	864	7.0	7.4	94		
4.N	Poorer Pensioners	524	4.2	5.8	74		
5. Urban	Adversity						
5.0	Young Hardship	4,891	39.6	6.3	633		
5.P	Struggling Estates	254	2.1	5.7	36		
5.Q	Difficult Circumstances	796	6.4	5.2	123		
6. Not Pr	ivate Households						
6.R	Not Private Households	134	1.1	0.3	315		









CATEGORY GROUP TYPE MAP WHAT IS ACORN?

ACORN TYPE PROFILE - HOUSEHOLDS

P04669_Kings Way, Stoke on Trent, ST4 1JB (1 Mile contour)

Base: Great Britain

2023 Year:



© 2024 CACI Limited and all other applicable third party notices (Acorn) can be found at www.caci.co.uk/copyrightnotices.pdf

							Pofile %
orn Type Description			Area Profile	% for Area	% for Base	Index	0 100
Affluent Achievers 1.A Lavish Lifestyles							
1.B Executive Wealth	1.A.1 1.A.2 1.A.3	Exclusive enclaves Metropolitan money Large house luxury	0 0 0	0.0 0.0 0.0	0.1 0.1 0.9	0 0 0	
1.C Mature Money	1.B.4 1.B.5 1.B.6 1.B.7 1.B.8 1.B.9	Asset rich families Wealthy countryside commuters Financially comfortable families Affluent professionals Prosperous suburban families Well-off edge of towners	22 0 0 0 7 0	0.2 0.0 0.0 0.0 0.1 0.0	2.6 2.5 2.2 0.9 1.5 1.6	7 0 0 0 4 0	
.c. Mature Money	1.C.12	Better-off villagers Settled suburbia, older people Retired and empty nesters Upmarket downsizers	0 193 10 1	0.0 1.6 0.1 0.0	3.1 2.8 2.5 1.3	0 55 3 1	
Rising Prosperity 2.D City Sophisticates							
	2.D.15 2.D.16	Townhouse cosmopolitans Younger professionals in smaller flats Metropolitan professionals Socialising young renters	0 0 0 0	0.0 0.0 0.0 0.0	0.7 1.5 0.7 1.0	0 0 0	
2.E Career Climbers Comfortable Communities	2.E.19	Career driven young families First time buyers in small, modern homes Mixed metropolitan areas	62 333 0	0.5 2.7 0.0	2.0 3.4 1.0	25 79 0	_
3.F Countryside Communities	3.F 21	Farms and cottages	0	0.0	1.5	0	
.G Successful Suburbs	3.F.22 3.F.23	Older couples and families in rural areas Owner occupiers in small towns and villages	0	0.0 0.0	1.0 3.2	0	
.H Steady Neighbourhoods	3.G.25	Comfortably-off families in modern housing Larger family homes, multi-ethnic areas Semi-professional families, owner occupied neighbourhoods	83 24 0	0.7 0.2 0.0	2.7 0.8 2.4	25 23 0	
	3.H.28	Suburban semis, conventional attitudes Owner occupied terraces, average income Established suburbs, older families	645 3 3	5.2 0.0 0.0	3.5 1.6 2.3	151 2 1	
3.I Comfortable Seniors 3.J Starting Out	3.I.30 3.I.31	Older people, neat and tidy neighbourhoods Elderly singles in purpose-built accommodation	71 0	0.6 0.0	2.4 0.5	24 0	_
os starting out	3.J.32 3.J.33	Educated families in terraces, young children Smaller houses and starter homes	618 528	5.0 4.3	2.2 2.4	232 178	
Financially Stretched I.K Student Life							
I.L Modest Means	4.K.34 4.K.35 4.K.36	Student flats and halls of residence Term-time terraces Educated young people in flats and tenements	141 664 42	1.1 5.4 0.3	0.3 0.2 1.9	341 2,157 18	
	4.L.37 4.L.38 4.L.39 4.L.40	Low cost flats in suburban areas Semi-skilled workers in traditional neighbourhoods Fading owner occupied terraces High occupancy terraces, culturally diverse family areas	171 373 529 375	1.4 3.0 4.3 3.0	1.4 2.6 2.9 1.0	96 115 147 305	=
M Striving Families	4.M.42 4.M.43	Labouring semi-rural estates Struggling young families in post-war terraces Families in right-to-buy estates Post-war estates, limited means	0 158 220 486	0.0 1.3 1.8 3.9	1.6 1.6 2.0 2.2	0 78 87 181	
.N Poorer Pensioners	4.N.45 4.N.46 4.N.47	Pensioners in social housing, semis and terraces Elderly people in social rented flats Low income older people in smaller semis Pensioners and singles in social rented flats	16 26 315 167	0.1 0.2 2.5 1.4	0.8 1.0 2.2 1.7	16 20 114 79	
Urban Adversity O Young Hardship	F C 42	Venue femilia in laureach mint. Oct.	400	2.5	2.2	462	
i.P Struggling Estates	5.0.50	Young families in low cost private flats Struggling younger people in mixed tenure Young people in small, low cost terraces	438 810 3,643	3.5 6.6 29.5	2.2 1.8 2.3	162 364 1,301	
	5.P.53 5.P.54 5.P.55	Poorer families, many children, terraced housing Low income terraces Multi-ethnic, purpose-built estates Deprived and ethnically diverse in flats Low income large families in social rented semis	139 0 0 0 115	1.1 0.0 0.0 0.0 0.0	1.6 0.8 1.0 0.7 1.6	72 0 0 0 58	
.Q Difficult Circumstances	5.Q.58	Social rented flats, families and single parents Singles and young families, some receiving benefits Deprived areas and high-rise flats	0 213 583	0.0 1.7 4.7	1.5 1.8 2.0	0 98 239	
Not Private Households 5.R Not Private Households	0.5			_			
	6.R.60 6.R.61 6.R.62	Active communal population Inactive communal population Business areas without resident population	14 120 0	0.1 1.0 0	0.1 0.3 0	191 341 0	
		Total households	12,361				





CATEGORY GROUP TYPE MAP WHAT IS ACORN?

DOMINANT ACORN GROUP - HOUSEHOLDS

 $@\ 2024\ CACI\ Limited\ and\ all\ other\ applicable\ third\ party\ notices\ (Acorn)\ can\ be\ found\ at\ www.caci.co.uk/copyright notices.pdf$

P04669_Kings Way, Stoke on Trent, ST4 1JB (1 Mile contour) Source: OS Open Data 2018 Area: Dominant Acorn Category % Affluent Achievers % Rising Prosperity % Comfortable Communities % Financially Stretched Berry Hi 0 % Urban Adversity ewcastle-under-Lyme Dominant Acorn Group **Acorn Groups** 1.A Lavish Lifestyles 1.B Executive Wealth 1.C Mature Money 2.D City Sophisticates 2.E Career Climbers 3.F Countryside Communities 3.G Successful Suburbs 3.H Steady Neighbourhoods 3.I Comfortable Seniors 3.J Starting Out 4.K Student Life 4.L Modest Means 4.M Striving Families 4.N Poorer Pensioners 5.0 Young Hardship 5.P Struggling Estates 5.Q Difficult Circumstances 6.R Not Private Households Area boundary

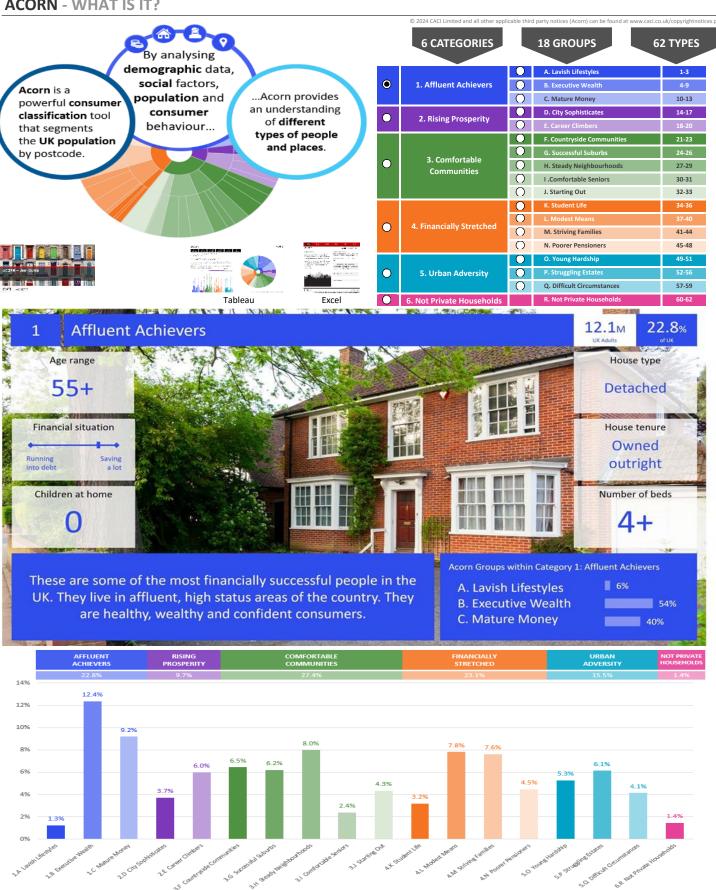






CATEGORY **GROUP** TYPE MAP WHAT IS ACORN?

ACORN - WHAT IS IT?



United Kingdom



MAP OF AREA

© 2024 CACI Limited and all other applicable third party notices can be found at www.caci.co.uk/copyrightnotices.pdf

Source: OS Open Data 2018

Area: P04669_Kings Way, Stoke on Trent, ST4 1JB (1 Mile contour) Berry Hill ınder-Lyme