

# **CGA LICENCED PREMISES**

© 2024 CACI Limited and all other applicable third party notices (CGA) can be found at www.caci.co.uk/copyrightnotices.pdf

Area: P01826\_Winning Post, Wolverhampton, WV Base: Great Britain

Year: 2023

Licence Type	Profile	Per 1000 Pop (Area)	Per 1000 Pop (Base)	Index	0	100	200
Pubs & Full On	20	56.2	81.7	69			
Proprietary Club	5	14.1	7.3	193			
Registered Club	12	33.7	28.2	120			
Restaurant	3	8.4	32.1	26			
Residential	0	0.0	2.7	0			

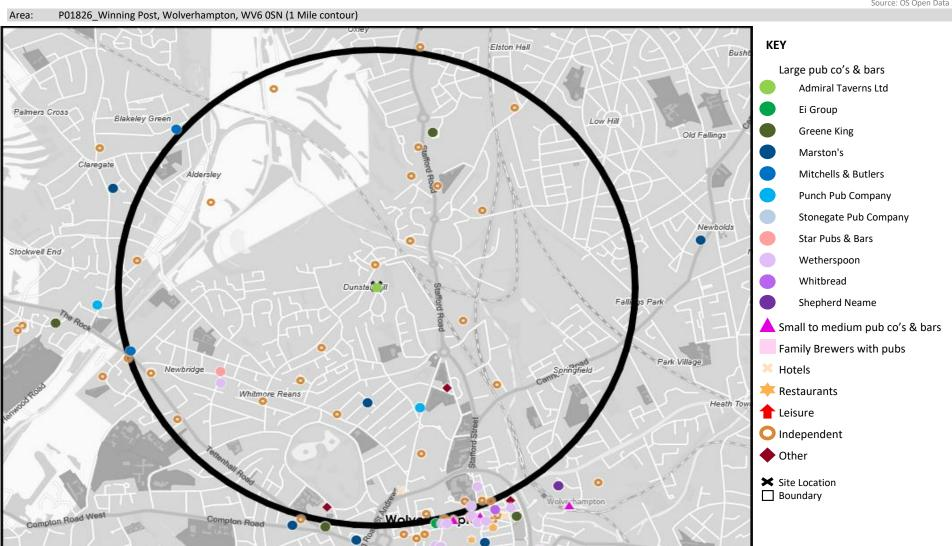
Name	Description	License Type	Owner Name	Postcode
	·			
Leaping Wolf	Punch Pub Company	Pubs & Full On	Punch Pub Company	WV 1 4RB
Students Union	Independent Free	Registered Club	Independent Free	WV 1 1LX
Regency Banqueting Suite	Independent Free	Pubs & Full On	Independent Free	WV 1 1PA
Emerald Social Club	Independent Free	Registered Club	Independent Free	WV 1 1PP
Hatherton Arms	*Other Small Retail Groups	Pubs & Full On	*Other Small Retail Groups	WV 1 1QL
Civic & Wulfrun Halls	Independent Free	Pubs & Full On	Independent Free	WV 1 1RQ
Stile	Marston's	Pubs & Full On	Marston's	WV 1 4PB
Wolverhampton Wanderers Football C	Iι Independent Free	Proprietary Club	Independent Free	WV 1 4QR
Oxley Park Golf Club	Independent Free	Registered Club	Independent Free	WV10 6DE
Polish Catholic Club	Independent Free	Registered Club	Independent Free	WV10 6DQ
Jones Road Working Mens Club	Independent Free	Registered Club	Independent Free	WV10 6JQ
London Midland Railway Club Associati	ic Independent Free	Registered Club	Independent Free	WV10 9TU
Winning Post	Admiral Taverns Ltd	Pubs & Full On	Admiral Taverns Ltd	WV 6 0SN
Heritage Centre	Independent Free	Registered Club	Independent Free	WV 6 0AA
York Hotel	Independent Free	Pubs & Full On	Independent Free	WV 6 0BQ
New Mother India	Independent Free	Restaurant	Independent Free	WV 6 0BQ
Masonic Hall	Independent Free	Registered Club	Independent Free	WV 6 0DD
New Hampton Inn	Stonegate Pub Company	Pubs & Full On	Stonegate Pub Company	WV 6 0DW
Newbridge	Mitchells & Butlers	Pubs & Full On	Mitchells & Butlers	WV 6 0JU
Dunstall Banqueting Suite	Independent Free	Proprietary Club	Independent Free	WV 6 OPE
Whitmore Reans Working Mens Club	Independent Free	Registered Club	Independent Free	WV 6 0QN
Pegasus Banqueting Suite	Independent Free	Pubs & Full On	Independent Free	WV 6 0QQ
Summer House	Star Pubs & Bars	Pubs & Full On	Star Pubs & Bars	WV 6 ORS
Albert Lawn Tennis Club	Independent Free	Registered Club	Independent Free	WV 6 9NA
Aldersley Stadium	Independent Free	Proprietary Club	Independent Free	WV 6 9NW
ECC Sports & Social Club	Independent Free	Registered Club	Independent Free	WV10 9LU
Island House	Independent Free	Pubs & Full On	Independent Free	WV10 6JT
Royal London	Stonegate Pub Company	Pubs & Full On	Stonegate Pub Company	WV 1 1LX
Hogshead	Stonegate Pub Company	Pubs & Full On	Stonegate Pub Company	WV 1 1NA
Zorbas Dance	Independent Free	Restaurant	Independent Free	WV 1 1NA
Wolverhampton Racecourse	Arena Leisure Plc	Proprietary Club	Arena Leisure Plc	WV 6 OPE
Oxley Marine	Independent Free	Registered Club	Independent Free	WV10 6TZ
Little Civic	Independent Free	Pubs & Full On	Independent Free	WV 1 1HP
Holiday Inn	InterContinental Hotels Group	Pubs & Full On	InterContinental Hotels Group	WV 6 OPE
Sheve Punjah	Independent Free	Restaurant	Independent Free	WV 1 4BB
Slade Rooms	Independent Free	Proprietary Club	Independent Free	WV 1 1JA
Redwings Lodge	Redwings Lodge Ltd	Pubs & Full On	Redwings Lodge Ltd	WV 1 4QL
Arena Theatre	Independent Free	Pubs & Full On	Independent Free	WV 1 1SE
Gatehouse	Greene King	Pubs & Full On	Greene King	WV10 6EE
A Park View Hotel	*Other Small Retail Groups	Pubs & Full On	*Other Small Retail Groups	WV 1 4PP
	'		- 1-	



## **MAP OF AREA**

© 2024 CACI Limited and all other applicable third party notices (CGA) can be found at www.caci.co.uk/copyrightnotices.pdf

Source: OS Open Data 2018







CATEGORY GROUP TYPE MAP WHAT IS ACORN?

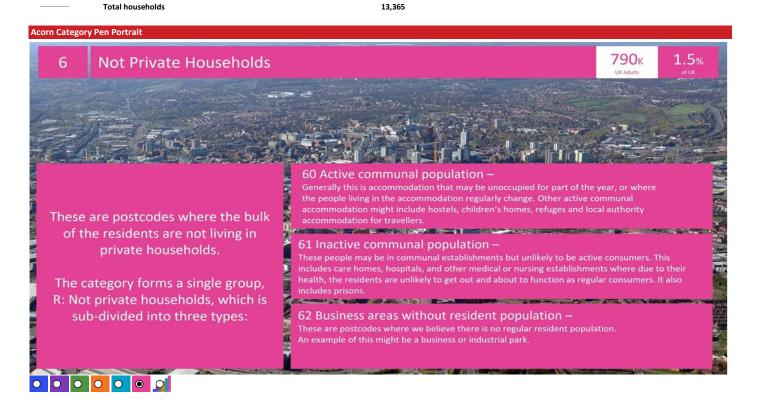
#### **ACORN CATEGORY PROFILE - HOUSEHOLDS**

© 2024 CACI Limited and all other applicable third party notices (Acorn) can be found at www.caci.co.uk/copyrightnotices.pd

Area: P01826\_Winning Post, Wolverhampton, WV6 0SN (1 Mile contour)

Base: Great E

Acorn Cat	egory D	escription	Area Profile	% for Area	% for Base	Index 0	100	200
0	1	Affluent Achievers	110	0.8	22.1	4		
0	2	Rising Prosperity	301	2.3	10.2	22		
0	3	Comfortable Communities	3,359	25.1	26.5	95		
$\bigcirc$	4	Financially Stretched	4,398	32.9	23.7	139		
0	5	Urban Adversity	5,133	38.4	17.2	223		
<b>(</b>	6	Not Private Households	64	0.5	0.3	139		
O	Graph	h						









CATEGORY GROUP TYPE MAP WHAT IS ACORN?

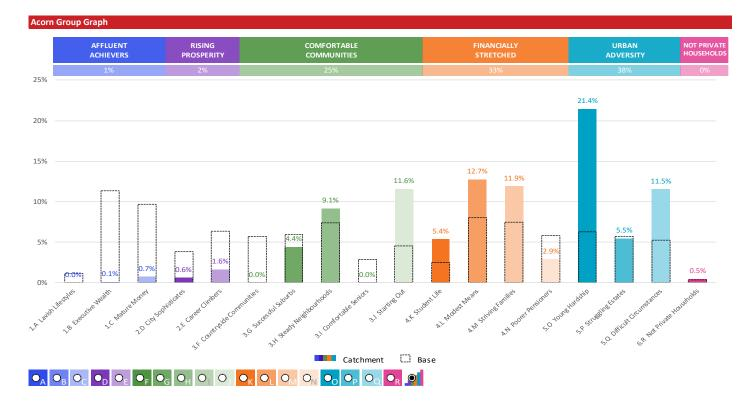
### **ACORN GROUP PROFILE - HOUSEHOLDS**

© 2024 CACI Limited and all other applicable third party notices (Acorn) can be found at www.caci.co.uk/copyrightnotices.pdf

Area: P01826\_Winning Post, Wolverhampton, WV6 0SN (1 Mile contour)

Base: Great Britain Year: 2023

orn Group De	scription	Area Profile	% for Area	% for Base	Index 0	100	200
1. Afflue	nt Achievers						
1.A	Lavish Lifestyles	0	0.0	1.1	0		
1.B	Executive Wealth	11	0.1	11.3	1		
1.C	Mature Money	99	0.7	9.6	8		
2. Rising	Prosperity						
2.D	City Sophisticates	82	0.6	3.8	16		
2.E	Career Climbers	219	1.6	6.4	26		
3. Comfo	ortable Communities						
3.F	Countryside Communities	0	0.0	5.7	0		
3.G	Successful Suburbs	593	4.4	6.0	75		
3.H	Steady Neighbourhoods	1,222	9.1	7.4	123		
3.1	Comfortable Seniors	0	0.0	2.9	0		
3.J	Starting Out	1,544	11.6	4.6	254		
4. Financ	ially Stretched						
4.K	Student Life	716	5.4	2.5	214		
4.L	Modest Means	1,702	12.7	8.0	159		
4.M	Striving Families	1,591	11.9	7.4	160		
4.N	Poorer Pensioners	389	2.9	5.8	51		
5. Urban	Adversity						
5.0	Young Hardship	2,862	21.4	6.3	343		
5.P	Struggling Estates	730	5.5	5.7	96		
5.Q	Difficult Circumstances	1,541	11.5	5.2	220		
6. Not Pr	ivate Households						
6.R	Not Private Households	64	0.5	0.3	139		
Total h	ouseholds	13,365					









CATEGORY GROUP TYPE MAP WHAT IS ACORN?

## **ACORN TYPE PROFILE - HOUSEHOLDS**

P01826\_Winning Post, Wolverhampton, WV6 0SN (1 Mile contour)

Base: Great Britain

2023 Year:







ear: 2023							Pofile %
corn Type Description			Area Profile	% for Area	% for Base	Index	0 100 2
Affluent Achievers  1.A Lavish Lifestyles							
1.B Executive Wealth	1.A.1 1.A.2 1.A.3	Exclusive enclaves Metropolitan money Large house luxury	0 0 0	0.0 0.0 0.0	0.1 0.1 0.9	0 0 0	
	1.B.4 1.B.5 1.B.6 1.B.7 1.B.8 1.B.9	Asset rich families Wealthy countryside commuters Financially comfortable families Affluent professionals Prosperous suburban families Well-off edge of towners	0 0 0 0 11 0	0.0 0.0 0.0 0.0 0.1 0.0	2.6 2.5 2.2 0.9 1.5 1.6	0 0 0 0 5	
1.C Mature Money		Better-off villagers Settled suburbia, older people Retired and empty nesters Upmarket downsizers	0 90 9 0	0.0 0.7 0.1 0.0	3.1 2.8 2.5 1.3	0 24 3 0	
Rising Prosperity 2.D City Sophisticates							
	2.D.15 2.D.16	Townhouse cosmopolitans Younger professionals in smaller flats Metropolitan professionals Socialising young renters	0 0 0 82	0.0 0.0 0.0 0.6	0.7 1.5 0.7 1.0	0 0 0 63	
2.E Career Climbers	2.E.19	Career driven young families First time buyers in small, modern homes Mixed metropolitan areas	0 216 	0.0 1.6 0.0	2.0 3.4 1.0	0 48 2	
Comfortable Communities 3.F Countryside Communities							
3.G Successful Suburbs	3.F.21 3.F.22 3.F.23	Farms and cottages Older couples and families in rural areas Owner occupiers in small towns and villages	0 0 0	0.0 0.0 0.0	1.5 1.0 3.2	0 0 0	
3.H Steady Neighbourhoods	3.G.24 3.G.25 3.G.26		247 346 0	1.8 2.6 0.0	2.7 0.8 2.4	69 <b>311</b> 0	
	3.H.27 3.H.28 3.H.29		1,019 80 123	7.6 0.6 0.9	3.5 1.6 2.3	<b>220</b> 37 39	=
3.I Comfortable Seniors 3.J Starting Out	3.I.30 3.I.31	Older people, neat and tidy neighbourhoods Elderly singles in purpose-built accommodation	0	0.0 0.0	2.4 0.5	0	
3.3 Starting Out	3.J.32 3.J.33	Educated families in terraces, young children Smaller houses and starter homes	634 910	4.7 6.8	2.2 2.4	220 284	
Financially Stretched 4.K Student Life							
4.L Modest Means	4.K.34 4.K.35 4.K.36	Student flats and halls of residence Term-time terraces Educated young people in flats and tenements	436 43 237	3.3 0.3 1.8	0.3 0.2 1.9	<b>974</b> <b>129</b> 92	- 5
	4.L.37 4.L.38 4.L.39 4.L.40	Low cost flats in suburban areas Semi-skilled workers in traditional neighbourhoods Fading owner occupied terraces High occupancy terraces, culturally diverse family areas	30 264 74 1,334	0.2 2.0 0.6 10.0	1.4 2.6 2.9 1.0	16 75 19 <b>1,004</b>	=_
4.M Striving Families	4.M.42 4.M.43	Labouring semi-rural estates Struggling young families in post-war terraces Families in right-to-buy estates Post-war estates, limited means	0 165 1,268 158	0.0 1.2 9.5 1.2	1.6 1.6 2.0 2.2	0 75 <b>465</b> 54	=-
4.N Poorer Pensioners	4.N.46 4.N.47	Pensioners in social housing, semis and terraces Elderly people in social rented flats Low income older people in smaller semis Pensioners and singles in social rented flats	22 170 2 195	0.2 1.3 0.0 1.5	0.8 1.0 2.2 1.7	21 <b>123</b> 1 85	
Urban Adversity 5.0 Young Hardship	5 0 40	Voung families in low cost private flats	522	4.0	2.2	107	
5.P Struggling Estates	5.O.50 5.O.51	Young families in low cost private flats Struggling younger people in mixed tenure Young people in small, low cost terraces	533 1,206 1,123	4.0 9.0 8.4	2.2 1.8 2.3	182 501 371	
	5.P.53 5.P.54 5.P.55	Poorer families, many children, terraced housing Low income terraces Multi-ethnic, purpose-built estates Deprived and ethnically diverse in flats Low income large families in social rented semis	402 3 0 19 306	3.0 0.0 0.0 0.1 2.3	1.6 0.8 1.0 0.7 1.6	193 3 0 19 143	=
5.Q Difficult Circumstances	5.Q.58	Social rented flats, families and single parents Singles and young families, some receiving benefits Deprived areas and high-rise flats	114 554 873	0.9 4.1 6.5	1.5 1.8 2.0	57 <b>235</b> <b>332</b>	
Not Private Households 6.R Not Private Households							
	6.R.61	Active communal population Inactive communal population Business areas without resident population	47 17 0	0.4 0.1 0	0.1 0.3 0	<b>592</b> 45 0	_
		Total households	13,365				





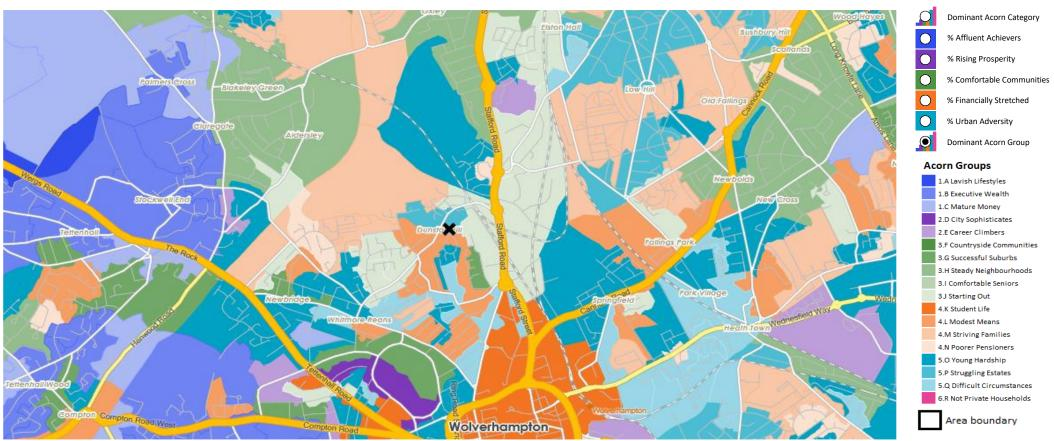
Source: OS Open Data 2018

CATEGORY GROUP TYPE MAP WHAT IS ACORN?

## **DOMINANT ACORN GROUP - HOUSEHOLDS**

 $@ \ 2024 \ CACI \ Limited \ and \ all \ other \ applicable \ third \ party \ notices \ (Acorn) \ can \ be \ found \ at \ www.caci.co.uk/copyright notices.pdf$ 

Area: P01826\_Winning Post, Wolverhampton, WV6 0SN (1 Mile contour)



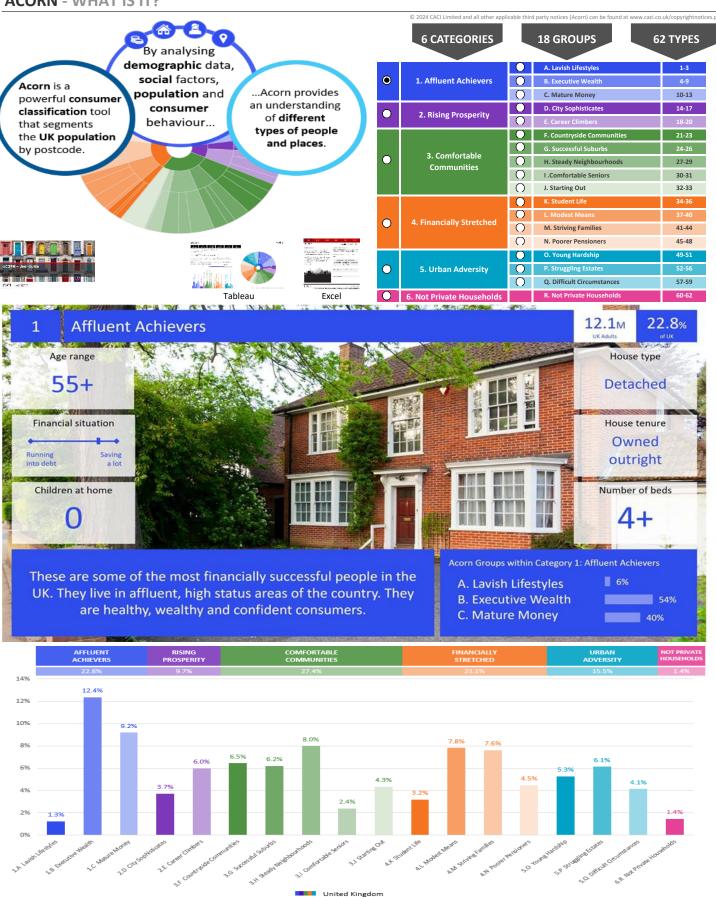






CATEGORY GROUP TYPE MAP WHAT IS ACORN?

#### **ACORN - WHAT IS IT?**





## **MAP OF AREA**

© 2024 CACI Limited and all other applicable third party notices can be found at www.caci.co.uk/copyrightnotices.pdf

Source: OS Open Data 2018

Area: P01826\_Winning Post, Wolverhampton, WV6 0SN (1 Mile contour) Stockwell End Whitmore Reans Wolverhampton