

CGA LICENCED PREMISES

© 2024 CACI Limited and all other applicable third party notices (CGA) can be found at www.caci.co.uk/copyrightnotices.pdf

Area: P04572_Stag & Pheasant, Carmarthenshire, Base: Great Britain

Year: 2023

Licence Type	Profile	Per 1000 Pop (Area)	Per 1000 Pop (Base)	Index	0	100 200
Pubs & Full On	25	207.8	81.7	254		
Proprietary Club	1	8.3	7.3	114		
Registered Club	4	33.2	28.2	118		
Restaurant	3	24.9	32.1	78		
Residential	2	16.6	2.7	621		

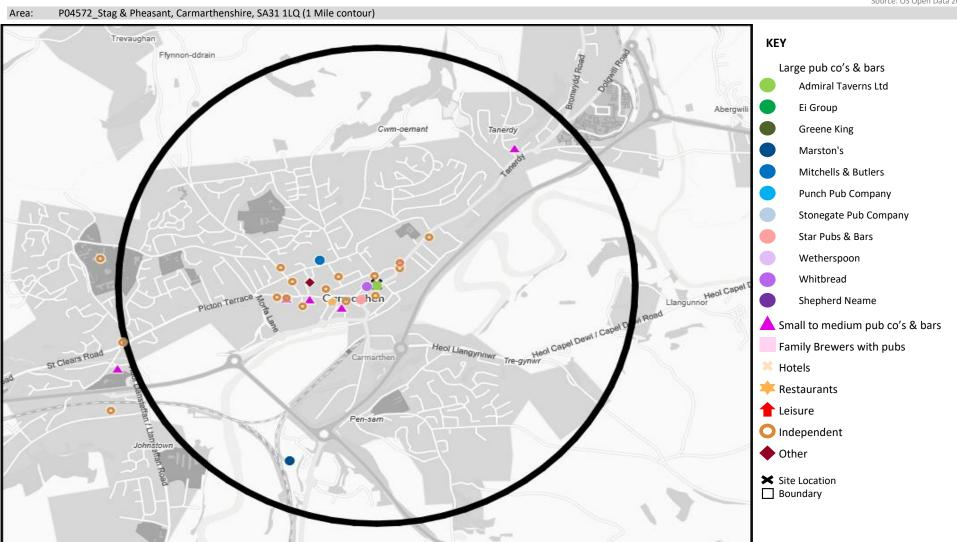
Name	Description	License Type	Owner Name	Postcode
New Curiosity	Independent Free	Restaurant	Independent Free	SA31 1BH
Spillman Hotel	Independent Free	Residential	Independent Free	SA31 1LQ
Ivy Bush Royal Hotel	Independent Free	Pubs & Full On	Independent Free	SA31 1LG
Stag & Pheasant	Admiral Taverns Ltd	Pubs & Full On	Admiral Taverns Ltd	SA31 1LQ
Castle Hotel	Felinfoel	Pubs & Full On	Felinfoel	SA31 1LR
Old Priory Guest House	Independent Free	Residential	Independent Free	SA31 1NE
Gremlin Club	Independent Free	Pubs & Full On	Independent Free	SA31 1PR
Mansel Arms	*Other Small Retail Groups	Pubs & Full On	*Other Small Retail Groups	SA31 1QX
Dog & Piano	Independent Free	Pubs & Full On	Independent Free	SA31 1PY
Coracle Tavern	Independent Free	Pubs & Full On	Independent Free	SA31 1QG
New Stags Head	Independent Free	Pubs & Full On	Independent Free	SA31 1QL
Dairies Sports & Social Club	Independent Free	Registered Club	Independent Free	SA31 1RG
Plume Of Feathers	Marston's	Pubs & Full On	Brain	SA31 1TN
Rose & Crown	Tomos Watkin & Son	Pubs & Full On	Tomos Watkin & Son	SA31 3AE
Boars Head Hotel	Felinfoel	Pubs & Full On	Felinfoel	SA31 3AE
Park Hotel	Independent Free	Pubs & Full On	Independent Free	SA31 3AP
Golden Lion	Felinfoel	Pubs & Full On	Felinfoel	SA31 3AP
Drovers Arms	Felinfoel	Pubs & Full On	Felinfoel	SA31 3AP
Falcon Hotel	Independent Free	Pubs & Full On	Independent Free	SA31 3AP
Queensway Restaurant	Star Pubs & Bars	Pubs & Full On	Star Pubs & Bars	SA31 1JR
Athletic Rugby Club	Independent Free	Registered Club	Independent Free	SA31 3AN
Tafarn Tanerdy	Marston's	Pubs & Full On	Brain	SA31 2EZ
Cwrw	Independent Free	Pubs & Full On	Independent Free	SA31 1BS
Fortune House	Independent Free	Restaurant	Independent Free	SA31 1LS
Bro-Myrddinindoor Bowling Centre	Independent Free	Proprietary Club	Independent Free	SA31 3BG
Yr Hen Dderwen	Wetherspoons GB	Pubs & Full On	Wetherspoons GB	SA31 1BH
St Peters Civic Hall	Independent Free	Registered Club	Independent Free	SA31 1PG
Lyric Theatre	Independent Free	Pubs & Full On	Independent Free	SA31 1BH
Pizza Express	Hony Capital	Restaurant	Hony Capital	SA31 1GA
Vue	Omers Private Equity	Pubs & Full On	Omers Private Equity	SA31 1GA
Toby Carvery	Mitchells & Butlers	Pubs & Full On	Mitchells & Butlers	SA31 1GA
Harvester St Catherine's Walk	Mitchells & Butlers	Pubs & Full On	Mitchells & Butlers	SA31 1GA
Carmarthen Town Afc	Independent Free	Registered Club	Independent Free	SA31 1LR
Caraway	Marston's	Pubs & Full On	Marston's	SA31 2NG
Cofio Lounge	Loungers	Pubs & Full On	Loungers	SA31 1PR



MAP OF AREA

© 2024 CACI Limited and all other applicable third party notices (CGA) can be found at www.caci.co.uk/copyrightnotices.pdf

Source: OS Open Data 2018







CATEGORY GROUP TYPE MAP WHAT IS ACORN?

ACORN CATEGORY PROFILE - HOUSEHOLDS

© 2024 CACI Limited and all other applicable third party notices (Acorn) can be found at www.caci.co.uk/copyrightnotices.p

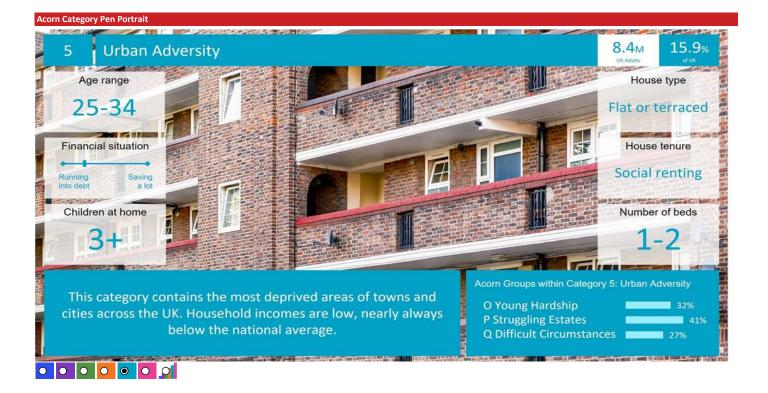
Area: P04572_Stag & Pheasant, Carmarthenshire, SA31 1LQ (1 Mile contour)

Total households

Base: Great Year: 2023

Acorn Cat	egory D	escription	Area Profile	% for Area	% for Base	Index 0	100	200
0	1	Affluent Achievers	836	15.0	22.1	68		
0	2	Rising Prosperity	61	1.1	10.2	11		
0	3	Comfortable Communities	1,244	22.3	26.5	84		
\bigcirc	4	Financially Stretched	2,696	48.3	23.7	204		
<u> </u>	5	Urban Adversity	739	13.2	17.2	77		
0	6	Not Private Households	3	0.1	0.3	16		
	Grapl	h						

5,579









CATEGORY GROUP TYPE MAP WHAT IS ACORN?

ACORN GROUP PROFILE - HOUSEHOLDS

© 2024 CACI Limited and all other applicable third party notices (Acorn) can be found at www.caci.co.uk/copyrightnotices.pc

Area: P04572_Stag & Pheasant, Carmarthenshire, SA31 1LQ (1 Mile contour)

Base: Great Year: 2023

Group De	scription	Area Profile	% for Area	% for Base	Index 0	100	2
1. Afflue	nt Achievers						
1.A	Lavish Lifestyles	0	0.0	1.1	0		
1.B	Executive Wealth	321	5.8	11.3	51		
1.C	Mature Money	515	9.2	9.6	96		
2. Rising	Prosperity						
2.D	City Sophisticates	0	0.0	3.8	0		
2.E	Career Climbers	61	1.1	6.4	17		
3. Comfo	rtable Communities						
3.F	Countryside Communities	490	8.8	5.7	153		
3.G	Successful Suburbs	260	4.7	6.0	78		
3.H	Steady Neighbourhoods	286	5.1	7.4	69		
3.1	Comfortable Seniors	114	2.0	2.9	72		
3.J	Starting Out	94	1.7	4.6	37		
4. Financ	ially Stretched						
4.K	Student Life	1	0.0	2.5	1		
4.L	Modest Means	1,260	22.6	8.0	283		
4.M	Striving Families	555	9.9	7.4	134		
4.N	Poorer Pensioners	880	15.8	5.8	274		
5. Urban	Adversity						
5.0	Young Hardship	626	11.2	6.3	180		
5.P	Struggling Estates	86	1.5	5.7	27		
5.Q	Difficult Circumstances	27	0.5	5.2	9		
6. Not Pr	ivate Households						
6.R	Not Private Households	3	0.1	0.3	16		







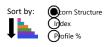
CATEGORY GROUP TYPE MAP WHAT IS ACORN?

ACORN TYPE PROFILE - HOUSEHOLDS

P04572_Stag & Pheasant, Carmarthenshire, SA31 1LQ (1 Mile contour) Base: Great Britain

2023 Year:





orn Type Description		Area Profile	% for Area	% for Base	Index	0 100 2
Affluent Achievers						
1.A Lavish Lifestyles	1.A.1 Exclusive enclaves 1.A.2 Metropolitan money 1.A.3 Large house luxury	0 0 0	0.0 0.0 0.0	0.1 0.1 0.9	0 0 0	
1.B Executive Wealth	1.B.4 Asset rich families 1.B.5 Wealthy countryside commuters 1.B.6 Financially comfortable families 1.B.7 Affluent professionals 1.B.8 Prosperous suburban families 1.B.9 Well-off edge of towners	184 0 136 0 0	3.3 0.0 2.4 0.0 0.0	2.6 2.5 2.2 0.9 1.5 1.6	125 0 110 0 0 1	\equiv
1.C Mature Money	1.C.10 Better-off villagers 1.C.11 Settled suburbia, older people 1.C.12 Retired and empty nesters 1.C.13 Upmarket downsizers	6 113 384 12	0.1 2.0 6.9 0.2	3.1 2.8 2.5 1.3	3 72 279 17	=-
Rising Prosperity 2.D City Sophisticates						
2.E Career Climbers	2.D.14 Townhouse cosmopolitans 2.D.15 Younger professionals in smaller flats 2.D.16 Metropolitan professionals 2.D.17 Socialising young renters	0 0 0	0.0 0.0 0.0 0.0	0.7 1.5 0.7 1.0	0 0 0 0	
Comfortable Communities	Career driven young families First time buyers in small, modern homes Mixed metropolitan areas	60 1 0	1.1 0.0 0.0	2.0 3.4 1.0	54 1 0	
3.F Countryside Communities	2.F.21 Forms and sottogos	2	0.0	1 5	2	
3.G Successful Suburbs	3.F.21 Farms and cottages 3.F.22 Older couples and families in rural areas 3.F.23 Owner occupiers in small towns and villages	116 372	2.1 6.7	1.5 1.0 3.2	207 208	
3.H Steady Neighbourhoods	3.G.24 Comfortably-off families in modern housing 3.G.25 Larger family homes, multi-ethnic areas 3.G.26 Semi-professional families, owner occupied neighbourhoods	216 0 44	3.9 0.0 0.8	2.7 0.8 2.4	144 0 33	
	3.H.27 Suburban semis, conventional attitudes 3.H.28 Owner occupied terraces, average income 3.H.29 Established suburbs, older families	212 1 73	3.8 0.0 1.3	3.5 1.6 2.3	110 1 56	
3.I Comfortable Seniors 3.J Starting Out	3.I.30 Older people, neat and tidy neighbourhoods 3.I.31 Elderly singles in purpose-built accommodation	54 60	1.0 1.1	2.4 0.5	41 221	
3.3 Starting Out	3.J.32 Educated families in terraces, young children 3.J.33 Smaller houses and starter homes	0 94	0.0 1.7	2.2 2.4	0 70	
Financially Stretched 4.K Student Life						
41 Madash Massa	4.K.34 Student flats and halls of residence 4.K.35 Term-time terraces 4.K.36 Educated young people in flats and tenements	1 0 0	0.0 0.0 0.0	0.3 0.2 1.9	5 0 0	
4.L Modest Means	Lux cost flats in suburban areas Lux Semi-skilled workers in traditional neighbourhoods Lux Fading owner occupied terraces Lux High occupancy terraces, culturally diverse family areas	107 626 527 0	1.9 11.2 9.4 0.0	1.4 2.6 2.9 1.0	133 427 324 0	_=
I.M Striving Families	4.M.41 Labouring semi-rural estates 4.M.42 Struggling young families in post-war terraces 4.M.43 Families in right-to-buy estates 4.M.44 Post-war estates, limited means	107 37 135 276	1.9 0.7 2.4 4.9	1.6 1.6 2.0 2.2	120 40 119 227	
4.N Poorer Pensioners	4.N.45 Pensioners in social housing, semis and terraces 4.N.46 Elderly people in social rented flats 4.N.47 Low income older people in smaller semis 4.N.48 Pensioners and singles in social rented flats	70 91 385 334	1.3 1.6 6.9 6.0	0.8 1.0 2.2 1.7	159 158 309 351	
Urban Adversity 5.0 Young Hardship						
	5.0.49 Young families in low cost private flats 5.0.50 Struggling younger people in mixed tenure 5.0.51 Young people in small, low cost terraces	278 170 178	5.0 3.0 3.2	2.2 1.8 2.3	228 169 141	
5.P Struggling Estates	5.P.52 Poorer families, many children, terraced housing 5.P.53 Low income terraces 5.P.54 Multi-ethnic, purpose-built estates 5.P.55 Deprived and ethnically diverse in flats 5.P.56 Low income large families in social rented semis	86 0 0 0 0	1.5 0.0 0.0 0.0 0.0	1.6 0.8 1.0 0.7 1.6	99 0 0 0 0	
5.Q Difficult Circumstances	5.Q.57 Social rented flats, families and single parents 5.Q.58 Singles and young families, some receiving benefits 5.Q.59 Deprived areas and high-rise flats	0 27 0	0.0 0.5 0.0	1.5 1.8 2.0	0 27 0	
Not Private Households 6.R Not Private Households						
rouse rouserous	6.R.60 Active communal population 6.R.61 Inactive communal population 6.R.62 Business areas without resident population	0 3 0	0.0 0.1 0	0.1 0.3 0	0 19 0	
	Total households	5,579				





Source: OS Open Data 2018

CATEGORY GROUP TYPE MAP WHAT IS ACORN?

DOMINANT ACORN GROUP - HOUSEHOLDS

 $@ \ 2024 \ CACI \ Limited \ and \ all \ other \ applicable \ third \ party \ notices \ (Acorn) \ can \ be \ found \ at \ www.caci.co.uk/copyright notices.pdf$

Area: P04572_Stag & Pheasant, Carmarthenshire, SA31 1LQ (1 Mile contour)



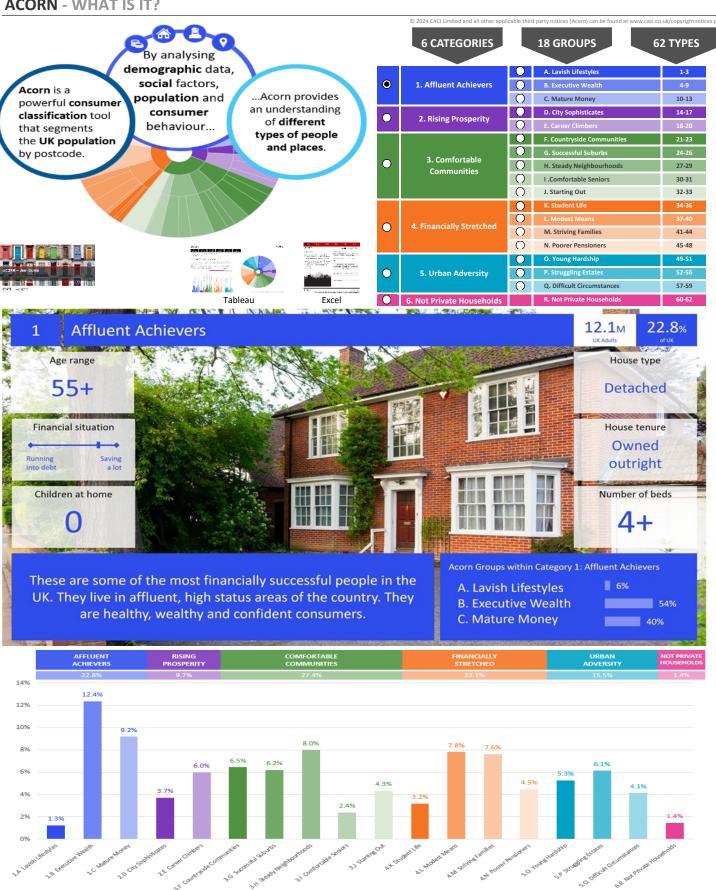






CATEGORY **GROUP** TYPE MAP WHAT IS ACORN?

ACORN - WHAT IS IT?



United Kingdom



MAP OF AREA

© 2024 CACI Limited and all other applicable third party notices can be found at www.caci.co.uk/copyrightnotices.pdf

Source: OS Open Data 2018

P04572_Stag & Pheasant, Carmarthenshire, SA31 1LQ (1 Mile contour) Area: Trevaughan Ffynnon-ddrain Haol Capel Dewl T Capel Dewl Road Carmarthen Tre-gynwr Heof Llangynnwr