

CGA LICENCED PREMISES

© 2024 CACI Limited and all other applicable third party notices (CGA) can be found at www.caci.co.uk/copyrightnotices.pdf

Area: P03679_Harrow, West IIsley, RG20 7AR (1 M
Base: Great Britain
Year: 2023

Licence Type	Profile	Per 1000 Pop (Area)	Per 1000 Pop (Base)	Index	0	100	200
Pubs & Full On	1	309.6	81.7	379			
Proprietary Club	0	0.0	7.3	0			
Registered Club	1	309.6	28.2	1099			
Restaurant	0	0.0	32.1	0			
Residential	0	0.0	2.7	0			

Name	Description	License Type	Owner Name	Postcode
Harrow Inn West Ilsley Cricket Club	Admiral Taverns Ltd Independent Free	Pubs & Full On Registered Club	Admiral Taverns Ltd Independent Free	RG20 7AR RG20 7AT

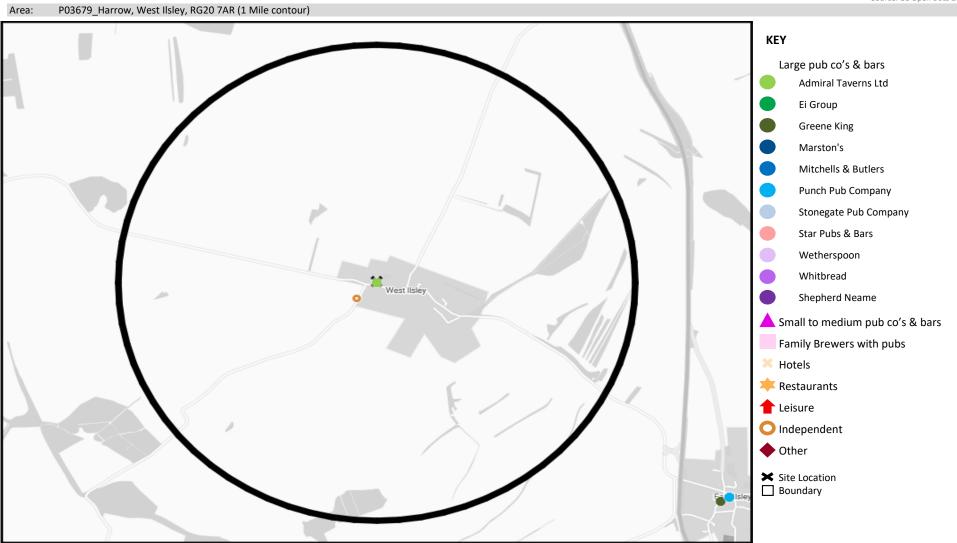




MAP OF AREA

© 2024 CACI Limited and all other applicable third party notices (CGA) can be found at www.caci.co.uk/copyrightnotices.pdf

Source: OS Open Data 2018







CATEGORY GROUP TYPE MAP WHAT IS ACORN?

ACORN CATEGORY PROFILE - HOUSEHOLDS

© 2024 CACI Limited and all other applicable third party notices (Acorn) can be found at www.caci.co.uk/copyrightnotices.p

Area: P03679_Harrow, West Ilsley, RG20 7AR (1 Mile contour)

Base: Great Britain

Year: 2023

Acorn Cat	egory D	escription	Area Profile	% for Area	% for Base	Index 0	100	200
0	1	Affluent Achievers	120	93.0	22.1	421		
(2)	2	Rising Prosperity	0	0.0	10.2	0		
	3	Comfortable Communities	5	3.9	26.5	15		
\bigcirc	4	Financially Stretched	4	3.1	23.7	13		
(5	Urban Adversity	0	0.0	17.2	0		
	6	Not Private Households	0	0.0	0.3	0		
O	Graph	1						
	-	Total households	129					









CATEGORY GROUP TYPE MAP WHAT IS ACORN?

ACORN GROUP PROFILE - HOUSEHOLDS

© 2024 CACI Limited and all other applicable third party notices (Acorn) can be found at www.caci.co.uk/copyrightnotices.pdf

Area: P03679_Harrow, West Ilsley, RG20 7AR (1 Mile contour)

Base: Great Britain

Year: 2023

1. Affluent						
	Achievers					
1.A	Lavish Lifestyles	0	0.0	1.1	0	
1.B	Executive Wealth	15	11.6	11.3	103	
1.C	Mature Money	105	81.4	9.6	844	
2. Rising Pr	osperity					
2.D	City Sophisticates	0	0.0	3.8	0	
2.E	Career Climbers	0	0.0	6.4	0	
3. Comfort	able Communities					
3.F	Countryside Communities	5	3.9	5.7	68	
3.G	Successful Suburbs	0	0.0	6.0	0	
3.H	Steady Neighbourhoods	0	0.0	7.4	0	
3.1	Comfortable Seniors	0	0.0	2.9	0	
3.J	Starting Out	0	0.0	4.6	0	
4. Financia	lly Stretched					
4.K	Student Life	0	0.0	2.5	0	
4.L	Modest Means	0	0.0	8.0	0	
4.M	Striving Families	4	3.1	7.4	42	
4.N	Poorer Pensioners	0	0.0	5.8	0	
5. Urban A	dversity					
5.0	Young Hardship	0	0.0	6.3	0	
5.P	Struggling Estates	0	0.0	5.7	0	
5.Q	Difficult Circumstances	0	0.0	5.2	0	
6. Not Priva	ate Households					
6.R	Not Private Households	0	0.0	0.3	0	

Acorn Group Pen Portrait

2 D

City Sophisticates

1.9_M

3.7%

Younger individuals enjoying the city lifestyle with lots of opportunities to socialise and spend. These affluent younger people generally rent flats in major towns and cities. Whilst incomes are well above average, their level of disposable income is restricted due to high rents.







CATEGORY GROUP TYPE MAP WHAT IS ACORN?

ACORN TYPE PROFILE - HOUSEHOLDS

P03679_Harrow, West Ilsley, RG20 7AR (1 Mile contour)

Base: Great Britain 2023 Year:

© 2024 CACI Limited and all other applicable third party notices (Acorn) can be found at www.caci.co.uk/copyrightnotices.pdf





ear: 2023							Pofile %
corn Type Description			Area Profile	% for Area	% for Base	Index	0 100 2
Affluent Achievers 1.A Lavish Lifestyles							
	1.A.1 1.A.2 1.A.3	Exclusive enclaves Metropolitan money Large house luxury	0 0 0	0.0 0.0 0.0	0.1 0.1 0.9	0 0 0	
1.B Executive Wealth	1.B.4 1.B.5 1.B.6 1.B.7 1.B.8 1.B.9	Asset rich families Wealthy countryside commuters Financially comfortable families Affluent professionals Prosperous suburban families Well-off edge of towners	0 15 0 0 0	0.0 11.6 0.0 0.0 0.0 0.0	2.6 2.5 2.2 0.9 1.5 1.6	0 471 0 0 0	
1.C Mature Money		Better-off villagers Settled suburbia, older people Retired and empty nesters Upmarket downsizers	105 0 0 0	81.4 0.0 0.0 0.0	3.1 2.8 2.5 1.3	2,646 0 0 0	
Rising Prosperity 2.D City Sophisticates							
	2.D.15 2.D.16	Townhouse cosmopolitans Younger professionals in smaller flats Metropolitan professionals Socialising young renters	0 0 0 0	0.0 0.0 0.0 0.0	0.7 1.5 0.7 1.0	0 0 0 0	
2.E Career Climbers		Career driven young families First time buyers in small, modern homes Mixed metropolitan areas	0 0 0	0.0 0.0 0.0	2.0 3.4 1.0	0 0 0	
Comfortable Communities 3.F Countryside Communities	3.F.21 3.F.22 3.F.23	Farms and cottages Older couples and families in rural areas Owner occupiers in small towns and villages	5 0 0	3.9 0.0 0.0	1.5 1.0 3.2	255 0 0	
3.G Successful Suburbs	3.G.25	Comfortably-off families in modern housing Larger family homes, multi-ethnic areas Semi-professional families, owner occupied neighbourhoods	0 0 0	0.0 0.0 0.0	2.7 0.8 2.4	0 0 0	
3.H Steady Neighbourhoods	3.H.28	Suburban semis, conventional attitudes Owner occupied terraces, average income Established suburbs, older families	0 0 0	0.0 0.0 0.0	3.5 1.6 2.3	0 0 0	
3.1 Comfortable Seniors 3.J Starting Out	3.I.30 3.I.31	Older people, neat and tidy neighbourhoods Elderly singles in purpose-built accommodation	0	0.0 0.0	2.4 0.5	0	
3.3 Starting Out	3.J.32 3.J.33	Educated families in terraces, young children Smaller houses and starter homes	0 0	0.0 0.0	2.2 2.4	0 0	
Financially Stretched 4.K Student Life							
4.L Modest Means	4.K.34 4.K.35 4.K.36	Student flats and halls of residence Term-time terraces Educated young people in flats and tenements	0 0 0	0.0 0.0 0.0	0.3 0.2 1.9	0 0 0	
	4.L.37 4.L.38 4.L.39 4.L.40	Low cost flats in suburban areas Semi-skilled workers in traditional neighbourhoods Fading owner occupied terraces High occupancy terraces, culturally diverse family areas	0 0 0 0	0.0 0.0 0.0 0.0	1.4 2.6 2.9 1.0	0 0 0	
4.M Striving Families	4.M.42 4.M.43	Labouring semi-rural estates Struggling young families in post-war terraces Families in right-to-buy estates Post-war estates, limited means	4 0 0 0	3.1 0.0 0.0 0.0	1.6 1.6 2.0 2.2	194 0 0 0	
4.N Poorer Pensioners	4.N.46 4.N.47	Pensioners in social housing, semis and terraces Elderly people in social rented flats Low income older people in smaller semis Pensioners and singles in social rented flats	0 0 0 0	0.0 0.0 0.0 0.0	0.8 1.0 2.2 1.7	0 0 0	
Urban Adversity 5.0 Young Hardship	F O 40	Vaccas faccilias in lacu anak microka flata	0	0.0	2.2	0	
5.P Struggling Estates	5.0.50	Young families in low cost private flats Struggling younger people in mixed tenure Young people in small, low cost terraces	0 0 0	0.0 0.0 0.0	2.2 1.8 2.3	0 0 0	
	5.P.53 5.P.54 5.P.55	Poorer families, many children, terraced housing Low income terraces Multi-ethnic, purpose-built estates Deprived and ethnically diverse in flats Low income large families in social rented semis	0 0 0 0 0	0.0 0.0 0.0 0.0 0.0	1.6 0.8 1.0 0.7 1.6	0 0 0 0	
5.Q Difficult Circumstances	5.Q.58	Social rented flats, families and single parents Singles and young families, some receiving benefits Deprived areas and high-rise flats	0 0 0	0.0 0.0 0.0	1.5 1.8 2.0	0 0 0	
Not Private Households 6.R Not Private Households	6 P 60	Active communal population	0	0.0	0.1	0	
	6.R.61	Inactive communal population Business areas without resident population	0	0.0 0	0.3 0	0 0	



Area:

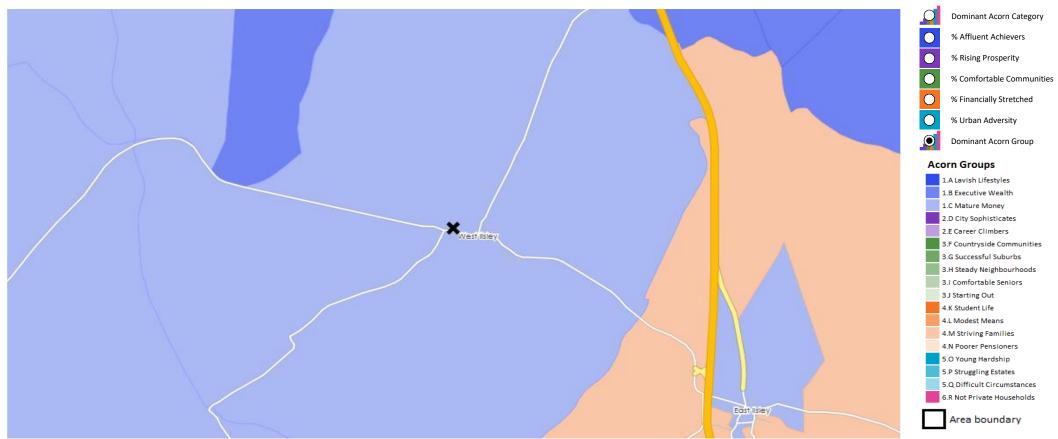


CATEGORY GROUP TYPE MAP WHAT IS ACORN?

DOMINANT ACORN GROUP - HOUSEHOLDS

 $@ \ 2024\ CACI\ Limited\ and\ all\ other\ applicable\ third\ party\ notices\ (Acorn)\ can\ be\ found\ at\ www.caci.co.uk/copyright notices.pdf$

P03679_Harrow, West Ilsley, RG20 7AR (1 Mile contour)



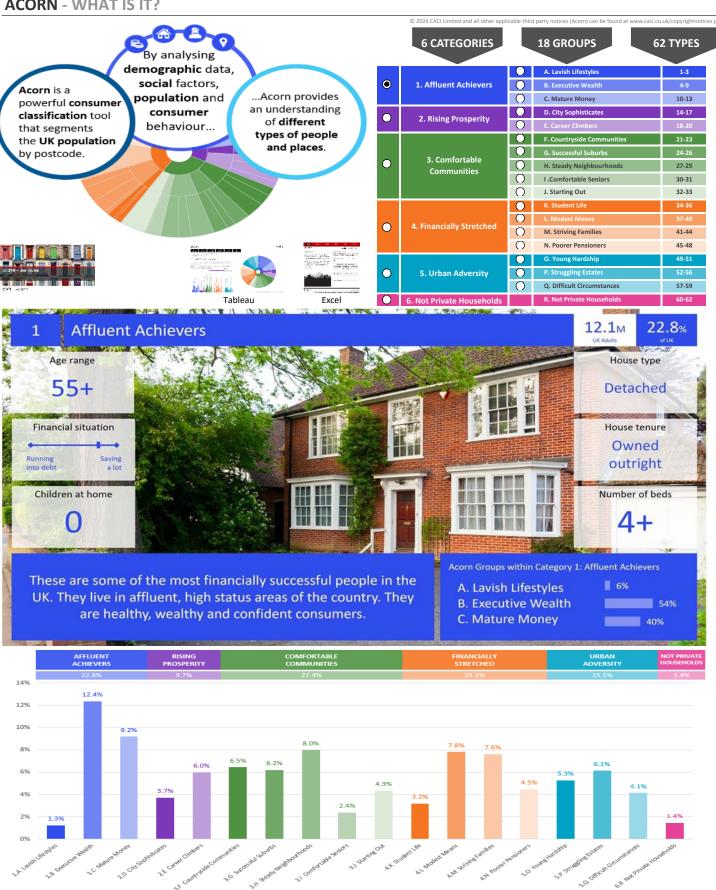






CATEGORY **GROUP** TYPE MAP WHAT IS ACORN?

ACORN - WHAT IS IT?



United Kingdom



MAP OF AREA

© 2024 CACI Limited and all other applicable third party notices can be found at www.caci.co.uk/copyrightnotices.pdf

Source: OS Open Data 2018

Area: P03679_Harrow, West Ilsley, RG20 7AR (1 Mile contour) East listey