

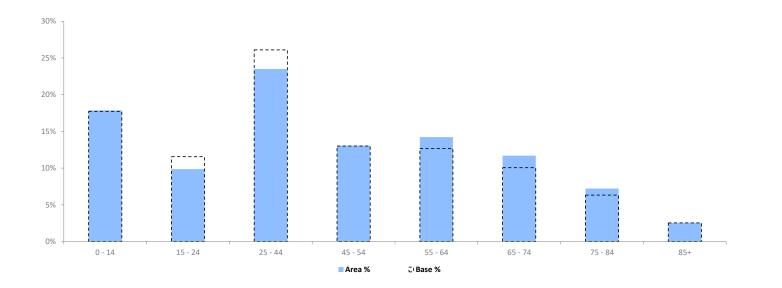
POPULATION PROJECTIONS

© 2022 CACI Limited and all other applicable third party notices (Population Estimates and Projections) can be found at www.caci.co.uk/copyrightnotices.pdf

Area: P03855_Travellers Rest Inn, Tickhill, DN11 9NQ (5 Mile contour)

Base: Great Britain Year: 2021

	Area Profile	Area %	Base %	Index av=100	0	100	200
0 - 14	13,714	17.9	17.7	101			
15 - 24 25 - 44	7,580 18,043	9.9 23.5	11.6 26.1	85 90			
45 - 54 55 - 64	10,026 10,925	13.1 14.2	13.0 12.7	100 112			
65 - 74 75 - 84	8,973 5,537	11.7 7.2	10.1 6.3	116 114			
85+ Total population	1,958 76,756	2.6	2.5	100			





CGA LICENCED PREMISES

© 2022 CACI Limited and all other applicable third party notices (CGA) can be found at www.caci.co.uk/copyrightnotices.pdf

Area: P03855_Travellers Rest Inn, Tickhill, DN11 9I
Base: Great Britain

Base: Great Year: 2021

Licence Type	Profile	Per 1000 Pop (Area)	Per 1000 Pop (Base)	Index	0	100	200
Pubs & Full On	53	69.0	85.9	80			
Proprietary Club	3	3.9	8.2	48			
Registered Club	32	41.7	30.1	139			
Restaurant	15	19.5	35.3	55			
Residential	0	0.0	3.5	0			

Name	Description	License Type	Owner Name	Postcode
Pilgrim Fathers	Stonegate Pub Company	Pubs & Full On	Stonegate Pub Company	DN10 6AT
Serlby Park Golf Club	Independent Free	Registered Club	Independent Free	DN10 6BA
King William IV	Independent Free	Pubs & Full On	Independent Free	DN10 6BL
Ship Inn	Trust Inns Limited	Pubs & Full On	Trust Inns Limited	DN10 6DJ
Turnpike	Stonegate Pub Company	Pubs & Full On	Stonegate Pub Company	DN10 6JE
Crown Hotel	Independent Free	Pubs & Full On	Independent Free	DN10 6JW
China Rose Cantonese Restaurant	Independent Free	Restaurant	Independent Free	DN10 6JH
Dower House	Independent Free	Restaurant	Independent Free	DN10 6JL
White Hart	Punch Pub Company	Pubs & Full On	Punch Pub Company	DN10 6JQ
Bawtrys Bar & Brasserie	Independent Free	Pubs & Full On	Independent Free	DN10 6JA
Bawtry Golf Club	Independent Free	Registered Club	Independent Free	DN10 6RF
Rossington Miners Welfare	Independent Free	Registered Club	Independent Free	DN11 0DU
Styrrup	Stonegate Pub Company	Pubs & Full On	Stonegate Pub Company	DN11 0XY
Mount Pleasant Hotel	Independent Free	Pubs & Full On	Independent Free	DN11 0HW
Rossington Colliery Officials Club	Independent Free	Registered Club	Independent Free	DN11 0LH
Rossington Labour Club	Independent Free	Registered Club	Independent Free	DN11 ONR
Rossington Ex-Services Club	Independent Free	Registered Club	Independent Free	DN11 0PQ
White Rose	Sam Smith	Pubs & Full On	Sam Smith	DN11 0QZ
Poacher	Punch Pub Company	Pubs & Full On	Punch Pub Company	DN11 0SH
Rossington Club	Independent Free	Registered Club	Independent Free	DN11 OTS
Harworth And Bircotes Sports Pavilion	Independent Free	Registered Club	Independent Free	DN11 8JT
Harworth Comrades	Independent Free	Registered Club	Independent Free	DN11 8JW
Blacksmiths Arms	Independent Free	Pubs & Full On	Independent Free	DN11 8LB
Gamecock Hotel	Sam Smith	Pubs & Full On	Sam Smith	DN11 8NT
White Hart	Star Pubs & Bars	Pubs & Full On	Star Pubs & Bars	DN11 9AZ
Tickhill Cricket Club	Independent Free	Registered Club	Independent Free	DN11 9EU
Royal Oak	Stonegate Pub Company	Pubs & Full On	Stonegate Pub Company	DN11 9HZ
Tickhill Institute	Independent Free	Registered Club	Independent Free	DN11 9HZ
Taj Cottage Restaurant	Independent Free	Restaurant	Independent Free	DN11 9HZ
Carpenters Arms	Punch Pub Company	Pubs & Full On	Punch Pub Company	DN11 9NE
Travellers Rest	Admiral Taverns Ltd	Pubs & Full On	Admiral Taverns Ltd	DN11 9NQ
Scarborough Arms	Stonegate Pub Company	Pubs & Full On	Stonegate Pub Company	DN11 9QJ
Yorkshire Main Officials Club	Independent Free	Registered Club	Independent Free	DN12 1BZ
Yorkshire Main Miners Welfare Club	Independent Free	Registered Club	Independent Free	DN12 1DP
Top Club	Independent Free	Registered Club	Independent Free	DN12 1DL
Tumbler	Amber Taverns	Pubs & Full On	Amber Taverns	DN12 1LH
Crookhill Park Golf Club House	Independent Free	Registered Club	Independent Free	DN12 2AH
Miller & Carter	Mitchells & Butlers	Pubs & Full On	Mitchells & Butlers	DN 4 7PB DN 4 7PD
Dome	Independent Free	Proprietary Club	Independent Free	
Campanile Hotel	Campanile Hotels	Pubs & Full On	Campanile Hotels	DN 4 7PD
Alverley Inn	Independent Free *Other Small Retail Groups	Pubs & Full On Pubs & Full On	Independent Free	DN 4 9DL S 66 7AW
Butchers Arms	·		*Other Small Retail Groups Admiral Taverns Ltd	
Sheppey	Admiral Taverns Ltd	Pubs & Full On		S 66 7DN
Queens Hotel	Wetherspoons GB Sam Smith	Pubs & Full On Pubs & Full On	Wetherspoon	S 66 7NQ
Lumley Arms Maltby Progresive Working Mens Club			Sam Smith Independent Free	S 66 7PW S 66 7NX
Maltby Miners Welfare Institute	Independent Free	Registered Club	•	
•	Independent Free	Registered Club	Independent Free	S 66 7JQ
Three Tunns	Independent Free	Pubs & Full On	Independent Free	S 66 7RB S 66 7RR
Grazing Hart	Stonegate Pub Company	Pubs & Full On Pubs & Full On	Stonegate Pub Company	S 66 8HZ
Hay Nook Manor Hotel	Greene King Sam Smith		Greene King	
		Pubs & Full On	Sam Smith	S 66 8JT
Don Jon Brooklands Club	Punch Pub Company	Pubs & Full On	Punch Pub Company	S 66 8LH
Brooklands Club	Independent Free	Registered Club	Independent Free	S 66 8NA



CGA LICENCED PREMISES

© 2022 CACI Limited and all other applicable third party notices (CGA) can be found at www.caci.co.uk/copyrightnotices.pdf

Area: P03855_Travellers Rest Inn, Tickhill, DN11 9I

Base: Great Britain Year: 2021

Licence Type	Profile	Per 1000 Pop (Area)	Per 1000 Pop (Base)	Index	0	100	200
Pubs & Full On	53	69.0	85.9	80			
Proprietary Club	3	3.9	8.2	48			
Registered Club	32	41.7	30.1	139			
Restaurant	15	19.5	35.3	55			
Residential	0	0.0	3.5	0			

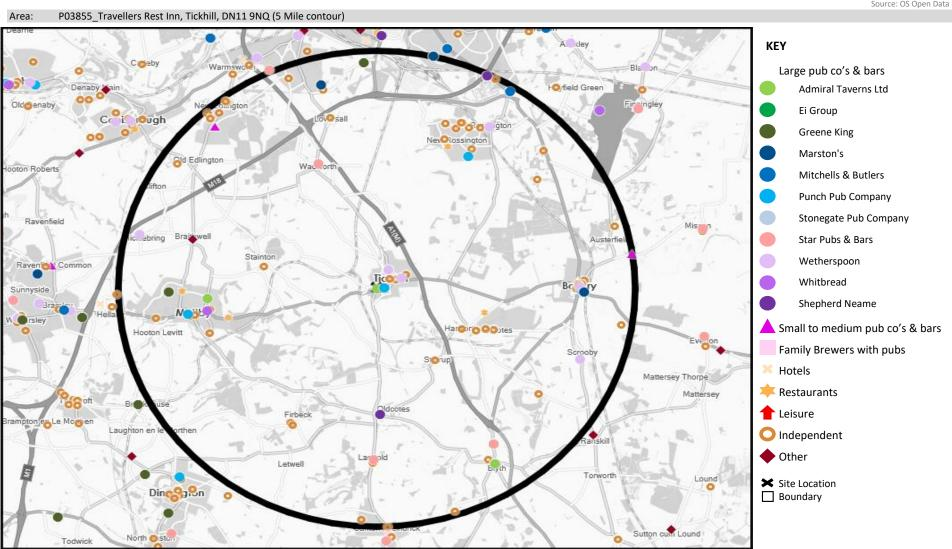
Name	Description	License Type	Owner Name	Postcode
Fourways Hotel	Admiral Taverns Ltd	Pubs & Full On	Admiral Taverns Ltd	S 81 8EW
Barnaby Memorial Hall	Independent Free	Registered Club	Independent Free	S 81 8EW
Blyth Cricket Club	Independent Free	Registered Club	Independent Free	S 81 8HF
Angel Inn	Greene King	Pubs & Full On	Greene King	S 81 8HG
Red Hart	Star Pubs & Bars	Pubs & Full On	Star Pubs & Bars	S 81 8HG
King William IV Hotel	Whitbread	Pubs & Full On	Whitbread	S 81 8HU
Black Lion	Independent Free	Pubs & Full On	Independent Free	S 81 8JY
Park Hill Social Club	Independent Free	Registered Club	Independent Free	S 81 8LA
Carlton-In-Lindrick Working Mens Club	·	Registered Club	Independent Free	S 81 9HH
Legion Public House	Star Pubs & Bars	Pubs & Full On	Star Pubs & Bars	S 81 9QH
Pocket	Independent Free	Proprietary Club	Independent Free	S 81 9QL
New Rossington Ex-Servicemens	Independent Free	Registered Club	Independent Free	DN11 OPQ
Tenpin	Tenpin Ltd	Proprietary Club	Tenpin Ltd	DN 4 7PD
Cheswold Lodge	Whitbread	Pubs & Full On	Whitbread	DN 4 7PD
Zinis Wine Bar & Restaurant	Independent Free	Restaurant	Independent Free	DN10 6JL
Emilios Italian Restaurant	Independent Free	Restaurant	Independent Free	DN10 6LS
Zaras	Independent Free	Restaurant	Independent Free	DN11 9PT
Hill Top Club	Independent Free	Registered Club	Independent Free	S 81 9QL
Royal British Legion Club	Independent Free	Registered Club	Independent Free	DN12 1AB
White Swan Inn	Stonegate Pub Company	Pubs & Full On	Stonegate Pub Company	S 81 8EQ
O'grill	Independent Free	Restaurant	Independent Free	DN12 1BX
Maltby Catholic Club	Independent Free	Registered Club	Independent Free	S 66 7LE
Ship	Marston's	Pubs & Full On	Marston's	DN10 6HT
Jamps	Independent Free	Restaurant	Independent Free	DN11 9LX
Styrrup Hall Golf & Country	Independent Free	Registered Club	Independent Free	DN11 8NB
Express By Holiday Inn	Atlas Hotels	Pubs & Full On	Atlas Hotels	DN 4 8SJ
Maple Tree	Marston's	Pubs & Full On	Marston's	DN 4 8RZ
Woodfield Farm	Greene King	Pubs & Full On	Greene King	DN 4 8SJ
Jaishu	Independent Free	Restaurant	Independent Free	DN11 8JN
Rocco	Independent Free	Restaurant	Independent Free	DN11 9LX
Wesley Community Centre	Independent Free	Registered Club	Independent Free	S 66 8JD
Doncaster Golf Club	Independent Free	Registered Club	Independent Free	DN 4 7NY
Hodsock Priory	Independent Free	Pubs & Full On	Independent Free	S 81 0TY
31 Market Place	Independent Free	Restaurant	Independent Free	DN10 6JL
Rossington Hall	Independent Free	Pubs & Full On	Independent Free	DN11 0HR
Lotties	Independent Free	Pubs & Full On	Independent Free	DN11 9PT
Harworth Colliery Football Club	Independent Free	Registered Club	Independent Free	DN11 8JT
Rioja Tapas	Independent Free	Restaurant	Independent Free	DN 4 8RT
Pangea	Independent Free	Pubs & Full On	Independent Free	DN10 6JA
Town House Tea Rooms & Pantry	Independent Free	Pubs & Full On	Independent Free	DN10 6JL
Phoenix Theatre	Independent Free	Pubs & Full On	Independent Free	DN10 6PT
Bawtry Hall	Independent Free	Pubs & Full On	Independent Free	DN10 6JH
Royal Grand	Independent Free	Restaurant	Independent Free	DN11 8JN
Sloe Badger	Independent Free	Restaurant	Independent Free	DN10 6LS
Unique Occasions	Independent Free	Pubs & Full On	Independent Free	DN11 9DD
Rossington Cricket Club	Independent Free	Registered Club	Independent Free	DN11 0TD
Fika Coffee And Wine Lounge	Independent Free	Pubs & Full On	Independent Free	DN11 0XZ
Famous At Fridays	TGI Fridays UK Limited	Restaurant	TGI Fridays UK Limited	DN 4 7PD
Rossington Main Fc	Independent Free	Registered Club	Independent Free	DN11 OTE
Blind Librarian	Independent Free	Pubs & Full On	Independent Free	DN10 6HW



MAP OF AREA

© 2022 CACI Limited and all other applicable third party notices (CGA) can be found at www.caci.co.uk/copyrightnotices.pdf

Source: OS Open Data 2018







CATEGORY GROUP TYPE MAP WHAT IS ACORN?

ACORN CATEGORY PROFILE - HOUSEHOLDS

© 2022 CACI Limited and all other applicable third party notices (Acorn) can be found at www.caci.co.uk/copyrightnotices.p

Area: P03855_Travellers Rest Inn, Tickhill, DN11 9NQ (5 Mile contour)

Base: Great Year: 2021

Acorn Cat	egory D	escription	Area Profile	% for Area	% for Base	Index 0	100	200
0	1	Affluent Achievers	6.350	10.1	22.0	07	_	
	1	Amuent Achievers	6,250	19.1	22.0	87		
O	2	Rising Prosperity	911	2.8	10.1	27		
0	3	Comfortable Communities	9,743	29.7	26.2	113		
(4	Financially Stretched	12,355	37.7	23.7	159		
0	5	Urban Adversity	3,397	10.4	17.6	59		
0	6	Not Private Households	101	0.3	0.3	93		
O	Graph	h						









CATEGORY **GROUP** TYPE MAP WHAT IS ACORN?

ACORN GROUP PROFILE - HOUSEHOLDS

© 2022 CACI Limited and all other applicable third party notices (Acorn) can be found at www.caci.co.uk/copyrightnotices.pdf

Area: P03855_Travellers Rest Inn, Tickhill, DN11 9NQ (5 Mile contour) Great Britain Base:

Year: 2021

Group De	scription	Area Profile	% for Area	% for Base	Index 0	100	
1. Afflue	nt Achievers						
1.A	Lavish Lifestyles	0	0.0	1.1	0		
1.B	Executive Wealth	3,478	10.6	11.2	95		
1.C	Mature Money	2,772	8.5	9.6	88		
2. Rising	Prosperity						
2.D	City Sophisticates	0	0.0	4.0	0		
2.E	Career Climbers	911	2.8	6.2	45		
3. Comfo	rtable Communities						
3.F	Countryside Communities	3,640	11.1	5.7	194		
3.G	Successful Suburbs	1,985	6.1	5.9	103	1	
3.H	Steady Neighbourhoods	2,238	6.8	7.4	93		
3.1	Comfortable Seniors	1,052	3.2	2.9	111		
3.J	Starting Out	828	2.5	4.3	58		
4. Financ	ially Stretched						
4.K	Student Life	11	0.0	2.4	1		
4.L	Modest Means	3,352	10.2	7.9	129		
4.M	Striving Families	4,693	14.3	7.5	190		
4.N	Poorer Pensioners	4,299	13.1	5.9	222		
5. Urban	Adversity						
5.0	Young Hardship	1,429	4.4	6.1	71		
5.P	Struggling Estates	1,544	4.7	6.1	77		
5.Q	Difficult Circumstances	424	1.3	5.3	24		
6. Not Pr	ivate Households					_	
6.R	Not Private Households	101	0.3	0.3	93		







Household income





















41%



% Disposable income





37%









Financial situation













This group are more likely to watch TV on demand on a mobile





CATEGORY GROUP TYPE MAP WHAT IS ACORN?

ACORN TYPE PROFILE - HOUSEHOLDS

P03855_Travellers Rest Inn, Tickhill, DN11 9NQ (5 Mile contour)

Base: Great Britain







'ear: 2021						Pofile %
Acorn Type Description		Area Profile %	for Area %	for Base	Index	0 100 20
Affluent Achievers 1.A Lavish Lifestyles	1.A.1 Exclusive enclaves	0	0.0	0.1	0	
	1.A.1 Exclusive enclaves 1.A.2 Metropolitan money 1.A.3 Large house luxury	0 0 0	0.0 0.0 0.0	0.1 0.2 0.9	0 0 0	
1.B Executive Wealth	1.B.4 Asset rich families 1.B.5 Wealthy countryside commuters	949 484	2.9 1.5	2.6 2.4	111 61	
	1.B.6 Financially comfortable families 1.B.7 Affluent professionals	1,679 0	5.1 0.0	2.2 0.9	233 0	
1.C Mature Money	1.B.9 Well-off edge of towners	0 366	0.0 1.1	1.5 1.6	0 69	_
	1.C.10 Better-off villagers 1.C.11 Settled suburbia, older people 1.C.12 Retired and empty nesters	984 68 1,586	3.0 0.2 4.8	3.0 2.9 2.5	101 7 195	
. Rising Prosperity	1.C.13 Upmarket downsizers	134	0.4	1.3	31	
2.D City Sophisticates	2.D.14 Townhouse cosmopolitans 2.D.15 Younger professionals in smaller flats	0	0.0 0.0	0.7 1.5	0	
2.5. Carrier Ollarkan	2.D.16 Metropolitan professionals 2.D.17 Socialising young renters	0	0.0 0.0	0.8 1.0	0	
2.E Career Climbers	2.E.18 Career driven young families 2.E.19 First time buyers in small, modern homes	793 118	2.4 0.4	1.9 3.3	129 11	
Comfortable Communities 3.F Countryside Communities	2.E.20 Mixed metropolitan areas	0	0.0	1.0	0	
3.1 Countryside Communities	Farms and cottages Glder couples and families in rural areas	238 479	0.7 1.5	1.5 1.1	49 137	
3.G Successful Suburbs	3.F.23 Owner occupiers in small towns and villages 3.G.24 Comfortably-off families in modern housing	2,923 1,434	8.9 4.4	3.2 2.6	281 166	
2 II Staadu Naiakhaushaada	3.G.25 Larger family homes, multi-ethnic areas 3.G.26 Semi-professional families, owner occupied neighbourhoods	0 551	0.0 1.7	0.8 2.4	0 69	
3.H Steady Neighbourhoods	3.H.27 Suburban semis, conventional attitudes 3.H.28 Owner occupied terraces, average income	1,874 0	5.7 0.0	3.4 1.6	166 0	
3.I Comfortable Seniors	3.H.29 Established suburbs, older families 3.I.30 Older people, neat and tidy neighbourhoods	364 999	1.1 3.0	2.3	48 126	
3.J Starting Out	3.I.31 Elderly singles in purpose-built accommodation	53 70	0.2	0.5	33	
Financially Stretched	3.J.32 Educated families in terraces, young children 3.J.33 Smaller houses and starter homes	758	0.2 2.3	2.3	103	1
4.K Student Life	4.K.34 Student flats and halls of residence 4.K.35 Term-time terraces	11 0	0.0 0.0	0.4 0.3	9	
4.L Modest Means	4.K.36 Educated young people in flats and tenements	0	0.0	1.7	0	
	4.L.37 Low cost flats in suburban areas 4.L.38 Semi-skilled workers in traditional neighbourhoods 4.L.39 Fading owner occupied terraces	333 1,756 1,263	1.0 5.4 3.9	1.4 2.6 2.9	72 204 134	
4.M Striving Families	4.L.40 High occupancy terraces, culturally diverse family areas 4.M.41 Labouring semi-rural estates	0 817	0.0 2.5	1.0	0 156	
	4.M.42 Struggling young families in post-war terraces4.M.43 Families in right-to-buy estates	327 2,266	1.0 6.9	1.6 1.7 2.1	60 333	
4.N Poorer Pensioners	4.M.44 Post-war estates, limited means 4.N.45 Pensioners in social housing, semis and terraces	1,283 1272	3.9 3.9	2.2 0.8	178 495	
	4.N.46 Elderly people in social rented flats 4.N.47 Low income older people in smaller semis	97 2,729	0.3 8.3	1.1 2.3	27 366	
. Urban Adversity 5.0 Young Hardship	4.N.48 Pensioners and singles in social rented flats	201	0.6	1.8	35	
	5.0.49 Young families in low cost private flats 5.0.50 Struggling younger people in mixed tenure 5.0.51 Young people in small, low cost terraces	47 287 1,095	0.1 0.9 3.3	2.1 1.7 2.3	7 50 148	
5.P Struggling Estates	5.P.52 Poorer families, many children, terraced housing	1,237	3.8	1.6	232	
	5.P.53 Low income terraces 5.P.54 Multi-ethnic, purpose-built estates 5.P.55 Deprived and ethnically diverse in flats	0 0 0	0.0 0.0 0.0	0.9 1.2 0.8	0 0 0	
5.Q Difficult Circumstances	5.P.56 Low income large families in social rented semis	307	0.9	1.6	57	_
	 5.Q.57 Social rented flats, families and single parents 5.Q.58 Singles and young families, some receiving benefits 5.Q.59 Deprived areas and high-rise flats 	15 362 47	0.0 1.1 0.1	1.5 1.8 2.0	3 62 7	
Not Private Households Not Private Households	6.R.60 Active communal population	8	0.0	0.1	42	_
	6.R.60 Active communal population 6.R.61 Business areas without resident population	93 0	0.0 0.3 0	0.3	103 0	
	Total households	32,757				



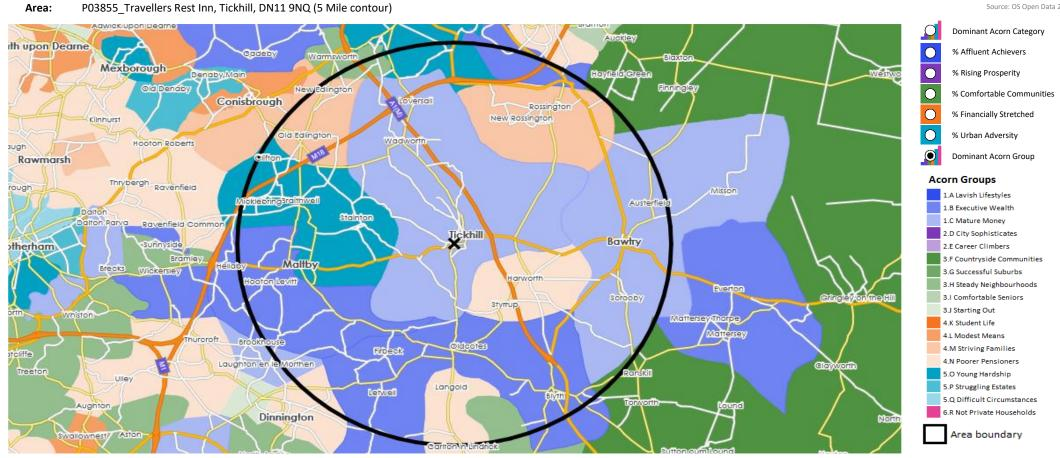


CATEGORY GROUP TYPE MAP WHAT IS ACORN?

DOMINANT ACORN GROUP - HOUSEHOLDS

© 2022 CACI Limited and all other applicable third party notices (Acorn) can be found at www.caci.co.uk/copyrightnotices.pdf

Source: OS Open Data 2018



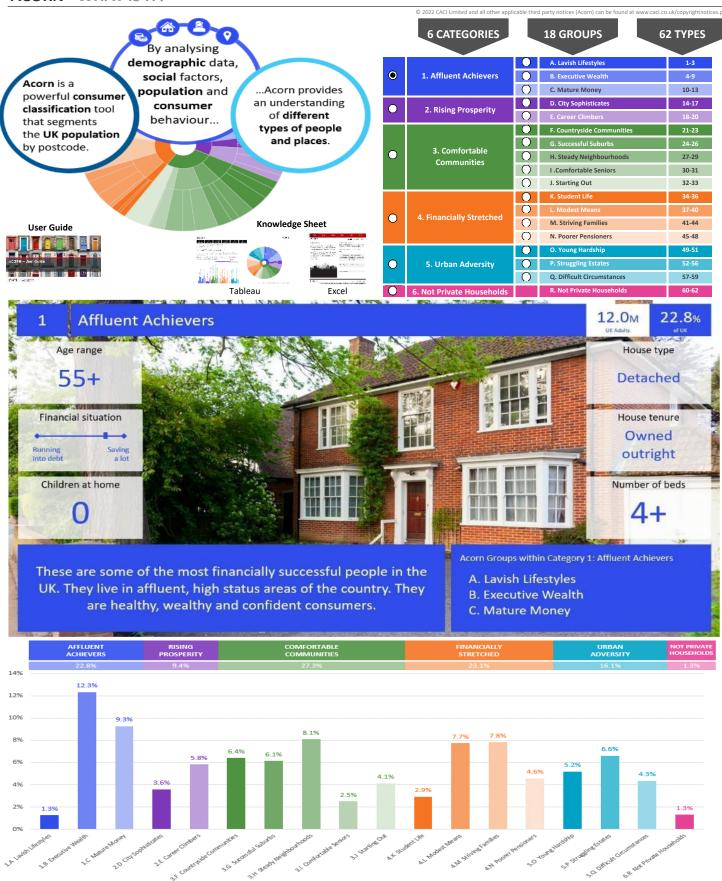






CATEGORY GROUP TYPE MAP WHAT IS ACORN?

ACORN - WHAT IS IT?



United Kingdom