

# **POPULATION PROJECTIONS**

© 2022 CACI Limited and all other applicable third party notices (Population Estimates and Projections) can be found at www.caci.co.uk/copyrightnotices.pdf

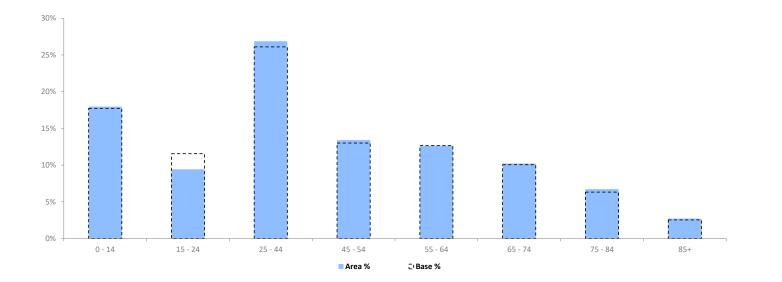
Area: P01463\_Samuel Pepys, Huntington, PE29 3TF (5 Mile contour)

Base: **Great Britain** Year: 2021

**Total population** 

	Area Profile	Area %	Base %	Index av=100	0	100	200
0 - 14	13,324	18.0	17.7	101		1	
15 - 24	6,997	9.4	11.6	82			
25 - 44	19,923	26.9	26.1	103		1	
45 - 54	9,935	13.4	13.0	103		I	
55 - 64	9,371	12.6	12.7	100			
65 - 74	7,576	10.2	10.1	102		1	
75 - 84	4,989	6.7	6.3	106			
85+	2,016	2.7	2.5	107			

74,131





## **CGA LICENCED PREMISES**

© 2022 CACI Limited and all other applicable third party notices (CGA) can be found at www.caci.co.uk/copyrightnotices.pdf

Area: P01463\_Samuel Pepys, Huntington, PE29 3T Base: Great Britain

Base: Great Year: 2021

Licence Type	Profile	Per 1000 Pop (Area)	Per 1000 Pop (Base)	Index	0	100 2	00
Pubs & Full On	56	75.5	85.9	88			
Proprietary Club	5	6.7	8.2	82			
Registered Club	25	33.7	30.1	112			
Restaurant	15	20.2	35.3	57			
Residential	2	2.7	3.5	76			

Name	Description	License Type	Owner Name	Postcode
Hartford Mill	Greene King	Pubs & Full On	Greene King	PE28 2AA
Three Jolly Butchers Wyton	Wellington	Pubs & Full On	Wellington	PE28 2AD
Three Horseshoes	Stonegate Pub Company	Pubs & Full On	Stonegate Pub Company	PE28 2BE
Crown	Independent Free	Pubs & Full On	Independent Free	PE28 3AY
White Hart	Stonegate Pub Company	Pubs & Full On	Stonegate Pub Company	PE27 5AH
Falcon Tavern	Independent Free	Pubs & Full On	Independent Free	PE29 3NR
Oliver Cromwell	Wells & Co	Pubs & Full On	Wells & Co	PE27 5AZ
P R Massala	Independent Free	Restaurant	Independent Free	PE27 5AZ
St Ives Rowing Club	Independent Free	Registered Club	Independent Free	PE27 5BX
Floods Tavern	Elgood	Pubs & Full On	Elgood	PE27 5BX
Ivy Leaf Club	Independent Free	Registered Club	Independent Free	PE27 5BX
St Ivo Recreation Centre	Independent Free	Proprietary Club	Independent Free	PE27 6WU
Nelsons Head	Greene King	Pubs & Full On	Greene King	PE27 5ED
Montaz Tandoori	Independent Free	Restaurant	Independent Free	PE27 5ED
Cherry Valley Restaurant	Independent Free	Restaurant	Independent Free	PE27 5EG
Dolphin Hotel	Independent Free	Pubs & Full On	Independent Free	PE27 5EP
Sultan Tandoori	Independent Free	Restaurant	Independent Free	PE27 5ES
Olivers Lodge Hotel	Independent Free	Residential	Independent Free	PE27 5JP
Seven Wives	Stonegate Pub Company	Pubs & Full On	Stonegate Pub Company	PE27 5RF
St Ives Golf Club	Independent Free	Registered Club	Independent Free	PE27 6DH
Three Horseshoes	Independent Free	Pubs & Full On	Independent Free	PE28 4AH
Stukeleys Country Hotel	Stonegate Pub Company	Pubs & Full On	Stonegate Pub Company	PE28 4AL
Manor Hotel	Independent Free	Pubs & Full On	Independent Free	PE28 4DY
Alconbury Sports & Social Club	Independent Free	Registered Club	Independent Free	PE28 4EX
King Of The Belgians	Wellington	Pubs & Full On	Wellington	PE29 1XU
Haywain	Mitchells & Butlers	Pubs & Full On	Mitchells & Butlers	PE27 3ER
Crown & Pipes	Wells & Co	Pubs & Full On	Wells & Co	PE28 9LQ
Hunts Sailing Club	Independent Free	Registered Club	Independent Free	PE27 4YA
Hemingford Sports & Social Club	Independent Free	Registered Club	Independent Free	PE28 9BX
Buckden Village Club	Independent Free	Registered Club	Independent Free	PE19 5UY
Huntingdon Boat Club	Independent Free	Registered Club	Independent Free	PE29 3RP
George Hotel	Greene King	Pubs & Full On	Greene King	PE29 3AB
Hinchingbrook House & Performing A	rts Independent Free	Pubs & Full On	Independent Free	PE29 3BN
Darjeeling Restaurant	Independent Free	Restaurant	Independent Free	PE29 3DN
Three Tuns	Stonegate Pub Company	Pubs & Full On	Stonegate Pub Company	PE29 3NF
147 Snooker Centre	Independent Free	Proprietary Club	Independent Free	PE29 3PN
Montague Working Mens Club	Independent Free	Registered Club	Independent Free	PE29 3QD
Samuel Pepys	Admiral Taverns Ltd	Pubs & Full On	Admiral Taverns Ltd	PE29 3TF
Old Bridge Hotel	Huntsbridge Inns	Pubs & Full On	Huntsbridge Inns	PE29 3TQ
Lord Protector	Stonegate Pub Company	Pubs & Full On	Stonegate Pub Company	PE29 1NH
Golden Knight	Admiral Taverns Ltd	Pubs & Full On	Admiral Taverns Ltd	PE29 7LB
Barley Mow	Wells & Co	Pubs & Full On	Wells & Co	PE29 1XZ
Black Bull	Stonegate Pub Company	Pubs & Full On	Stonegate Pub Company	PE29 2AQ
Comrades Club	Independent Free	Registered Club	Independent Free	PE29 2AY
Chinese Bridge Restaurant	Independent Free	Restaurant	Independent Free	PE29 2BA
White Hart	Stonegate Pub Company	Pubs & Full On	Stonegate Pub Company	PE29 2BW
Royal Oak	Stonegate Pub Company	Pubs & Full On	Stonegate Pub Company	PE29 2HA
Leeks Restaurant	Independent Free	Restaurant	Independent Free	PE29 2HA
Exhibition	Stonegate Pub Company	Pubs & Full On	Stonegate Pub Company	PE29 2HZ
Brampton Mill	Mitchells & Butlers	Pubs & Full On	Mitchells & Butlers	PE28 4NE
Black Bull	Stonegate Pub Company	Pubs & Full On	Stonegate Pub Company	PE28 4PF
Hare On The Green	Independent Free	Pubs & Full On	Independent Free	PE28 4RH
Brampton Memorial Playing Fields So	cia Independent Free	Registered Club	Independent Free	PE28 4TD



# **CGA LICENCED PREMISES**

© 2022 CACI Limited and all other applicable third party notices (CGA) can be found at www.caci.co.uk/copyrightnotices.pdf

Area: P01463\_Samuel Pepys, Huntington, PE29 3T

Base: Great Britain Year: 2021

Licence Type	Profile	Per 1000 Pop (Area)	Per 1000 Pop (Base)	Index	0	100	200
Pubs & Full On	56	75.5	85.9	88			
Proprietary Club	5	6.7	8.2	82			
Registered Club	25	33.7	30.1	112			
Restaurant	15	20.2	35.3	57			
Residential	2	2.7	3.5	76			

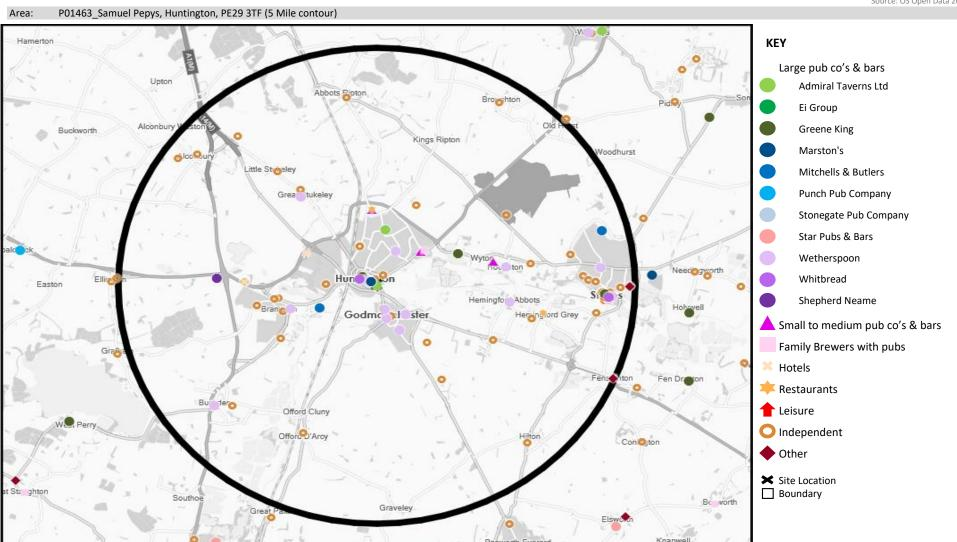
Name	Description	License Type	Owner Name	Postcode
George	*Other Small Retail Groups	Pubs & Full On	*Other Small Retail Groups	PE28 9LQ
Vine	Stonegate Pub Company	Pubs & Full On	Stonegate Pub Company	PE19 5XA
Axe & Compass	Stonegate Pub Company	Pubs & Full On	Stonegate Pub Company	PE28 9AH
Cock Inn	Cambcuisine	Pubs & Full On	Cambouisine	PE28 9BJ
Prince Of Wales	Independent Free	Pubs & Full On	Independent Free	PE28 9BJ PE28 9NG
Horseshoe Inn	Independent Free	Pubs & Full On	Independent Free	PE19 5RH
George Hotel & Brasserie	Independent Free	Pubs & Full On	Independent Free	PE19 5XA
Lion Hotel	Charnwood	Pubs & Full On	Charnwood	PE19 5XA
Brampton Institute Club	Independent Free	Registered Club	Independent Free	PE28 4TG
Abbots Elm	Independent Free	Pubs & Full On	Independent Free	PE28 2PA
Golden Lion Hotel	RedCat Pub Company	Pubs & Full On	RedCat Pub Company	PE27 5AL
St Ives Outdoor Complex	Independent Free	Proprietary Club	Independent Free	PE27 6SJ
Brampton Hut	Whitbread	Pubs & Full On	Whitbread	PE28 4NQ
Marriott Hotel	Marriott International	Pubs & Full On	Marriott International	PE29 6FL
Market Inn	Stonegate Pub Company	Pubs & Full On	Stonegate Pub Company	PE29 3NJ
Lounge	Independent Free	Pubs & Full On	Independent Free	PE27 5BN
Stives Town Football Club	Independent Free	Registered Club	Independent Free	PE27 6DT
Huntingdon Bowls Club	Independent Free	Registered Club	Independent Free	PE29 7DA
Pizza Express	Hony Capital	Restaurant	Hony Capital	PE29 3LB
Brampton Park Golf Club	Independent Free	Registered Club	Independent Free	PE28 4NF
Huntingdon Garden Centre	Unknown	Restaurant	Unknown	PE28 2AA
Cromwells Bar Cafe	Marston's	Pubs & Full On	Marston's	PE29 3NF
Buckden Millenium Centre	Independent Free	Registered Club	Independent Free	PE19 5UY
Tap Room	Independent Free	Pubs & Full On	Independent Free	PE27 5EH
Raf Wyton	Independent Free	Registered Club	Independent Free	PE28 2EA
Cineworld	Cineworld Cinemas Ltd	Pubs & Full On	Cineworld Cinemas Ltd	PE29 7EG
Hartford Marina	Independent Free	Registered Club	Independent Free	PE28 2AA
Raf Alconbury	Independent Free	Registered Club	Independent Free	PE28 4DA
Huntingdon Rugby Club	Independent Free	Registered Club	Independent Free	PE28 4NL
Huntingdon Town Football Club	Independent Free	Registered Club	Independent Free	PE28 2NR
Brampton Football Club	Independent Free	Registered Club	Independent Free	PE28 4TB
Wood Green Enterprises	Independent Free	Pubs & Full On	Independent Free	PE29 2NH
Amore	Independent Free	Restaurant	Independent Free	PE27 5AR
Huntingdon Racecourse	Independent Free	Proprietary Club	Independent Free	PE28 4NL
Cambridge Golf And Conference Centre	Independent Free	Registered Club	Independent Free	PE28 9HQ
Godmanchester Rovers Football Club	Independent Free	Registered Club	Independent Free	PE29 2LQ
Welcome Chinese Restaurant	Independent Free	Restaurant	Independent Free	PE27 5PB
Planet Spice Indian Restaurant	Independent Free	Restaurant	Independent Free	PE29 2HA
Out Out Nightclub	Independent Free	Proprietary Club	Independent Free	PE27 5BX
Bella Italia	Big Table Group Ltd	Restaurant	Big Table Group Ltd	PE29 7EG
Holiday Inn	InterContinental Hotels Group	Pubs & Full On	InterContinental Hotels Group	PE28 4NL
Huntingdon Tennis Centre	Independent Free	Registered Club	Independent Free	PE29 7DA
Nandos	Nandos Restaurants	Restaurant	Nandos Restaurants	PE29 7EG
Olmo Lounge	Loungers	Pubs & Full On	Loungers	PE29 3LG
Sandford House	Wetherspoons GB	Pubs & Full On	Wetherspoon	PE29 3BD
Swan & Angel	Wetherspoons GB	Pubs & Full On	Wetherspoon	PE27 5AL
Eagle Mill	Independent Free	Residential	Independent Free	PE28 2BS
Erics	*Other Small Retail Groups	Restaurant	*Other Small Retail Groups	PE27 4YA
River Terrace Cafe	Independent Free	Pubs & Full On	Independent Free	PE27 5UW
Bohemia Alconbury Weald	Independent Free	Pubs & Full On	Independent Free	PE28 4XA



### **MAP OF AREA**

© 2022 CACI Limited and all other applicable third party notices (CGA) can be found at www.caci.co.uk/copyrightnotices.pdf

Source: OS Open Data 2018







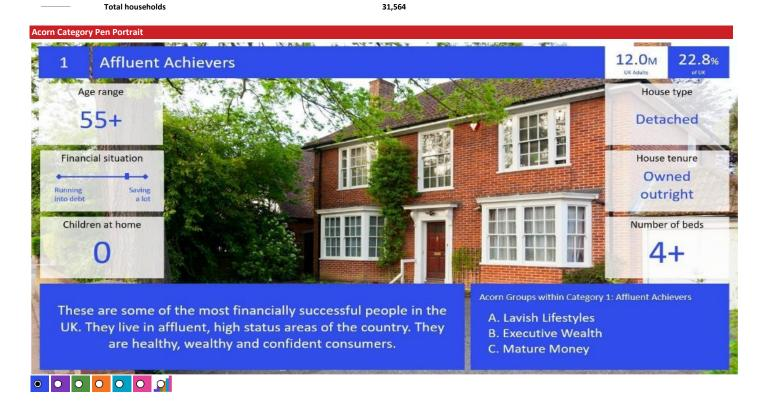
#### **ACORN CATEGORY PROFILE - HOUSEHOLDS**

© 2022 CACI Limited and all other applicable third party notices (Acorn) can be found at www.caci.co.uk/copyrightnotices.p

Area: P01463\_Samuel Pepys, Huntington, PE29 3TF (5 Mile contour)

Base: Great Year: 2021

Acorn Cat	egory D	escription	Area Profile	% for Area	% for Base	Index 0	100	200
<b>(</b>	1	Affluent Achievers	9,807	31.1	22.0	141		
0	2	Rising Prosperity	2,988	9.5	10.1	93		
	3	Comfortable Communities	9,110	28.9	26.2	110		
0	4	Financially Stretched	6,573	20.8	23.7	88		
0	5	Urban Adversity	3,048	9.7	17.6	55		
0	6	Not Private Households	38	0.1	0.3	36		
	Graph	וֹ						









#### **ACORN GROUP PROFILE - HOUSEHOLDS**

© 2022 CACI Limited and all other applicable third party notices (Acorn) can be found at www.caci.co.uk/copyrightnotices.pdf

Area: P01463\_Samuel Pepys, Huntington, PE29 3TF (5 Mile contour)

Base: Great Britain

Year: 2021



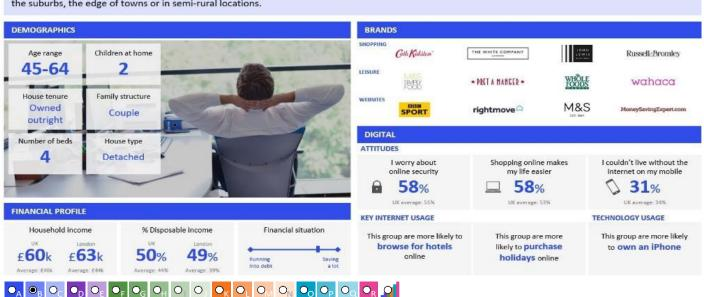


#### 1 B Executive Wealth

6.5<sub>M</sub>

12.3%

High income people, successfully combining jobs and families. These are wealthy families living in larger detached or semi-detached properties either in the suburbs, the edge of towns or in semi-rural locations.









### **ACORN TYPE PROFILE - HOUSEHOLDS**

P01463\_Samuel Pepys, Huntington, PE29 3TF (5 Mile contour)

Base: Great Britain

2021 Year:







ar: 2021							Pofile %
corn Type Description			Area Profile	% for Area	% for Base	Index	0 100
Affluent Achievers  1.A Lavish Lifestyles							
	1.A.1 1.A.2	Exclusive enclaves Metropolitan money Large house luxury	0 0 51	0.0 0.0	0.1 0.2 0.9	0	
1.B Executive Wealth	1.A.3 1.B.4	Asset rich families	1,736	0.2 5.5	2.6	18 <b>210</b>	
	1.B.5 1.B.6	Wealthy countryside commuters Financially comfortable families	1,053 2,215	3.3 7.0	2.4 2.2	138 319	
	1.B.7 1.B.8	Affluent professionals Prosperous suburban families	3 34	0.0 0.1	0.9 1.5	1 7	
1.C Mature Money	1.B.9	Well-off edge of towners	1,121	3.6	1.6	220	
in mature money	1.C.10 1.C.11		2,208 212	7.0 0.7	3.0 2.9	<b>234</b> 24	
		Retired and empty nesters Upmarket downsizers	845 329	2.7 1.0	2.5 1.3	<b>108</b> 80	
Rising Prosperity D City Sophisticates							
	2.D.15	Townhouse cosmopolitans Younger professionals in smaller flats	0 0	0.0 0.0	0.7 1.5	0 0	
		Metropolitan professionals Socialising young renters	0 0	0.0 0.0	0.8 1.0	0 0	
P.E Career Climbers	2.E.18		1,859	5.9	1.9	313	_
Camfantable Cammunities	2.E.19 2.E.20		1,129 0	3.6 0.0	3.3 1.0	<b>109</b> 0	_
Comfortable Communities  S.F Countryside Communities	3 F 21	Farms and cottages	159	0.5	1.5	34	
	3.F.22 3.F.23	Older couples and families in rural areas Owner occupiers in small towns and villages	241 1,065	0.8 3.4	1.1 3.2	72 <b>106</b>	
.G Successful Suburbs		Comfortably-off families in modern housing	1,090	3.5	2.6	131	_
		Larger family homes, multi-ethnic areas Semi-professional families, owner occupied neighbourhoods	0 1,419	0.0 4.5	0.8 2.4	0 <b>185</b>	
.H Steady Neighbourhoods	3.H.27	Suburban semis, conventional attitudes	417	1.3	3.4	38	
	3.H.28 3.H.29		14 1,356	0.0 4.3	1.6 2.3	3 <b>184</b>	
3.1 Comfortable Seniors	3.1.30	Older people, neat and tidy neighbourhoods	612	1.9	2.4	80	
3.J Starting Out	3.I.31 3.J.32	Elderly singles in purpose-built accommodation  Educated families in terraces, young children	311 806	1.0 2.6	0.5 2.1	201 122	
Financially Stretched	3.J.33		1,620	5.1	2.3	228	
.K Student Life	4.K.34	Student flats and halls of residence	4	0.0	0.4	3	
	4.K.35 4.K.36		0 42	0.0 0.1	0.3 1.7	0 8	
I.L Modest Means		Low cost flats in suburban areas	497	1.6	1.4	112	
	4.L.38 4.L.39	Semi-skilled workers in traditional neighbourhoods Fading owner occupied terraces	449 977	1.4 3.1	2.6 2.9	54 <b>107</b>	
M Striving Families	4.L.40		0	0.0	1.0	0	
	4.M.42	Labouring semi-rural estates Struggling young families in post-war terraces	965 1,639	3.1 5.2	1.6 1.7	192 310	
.N Poorer Pensioners		Families in right-to-buy estates Post-war estates, limited means	396 325	1.3 1.0	2.1 2.2	60 47	
IN Poorer Pensioners		Pensioners in social housing, semis and terraces Elderly people in social rented flats	160 355	0.5 1.1	0.8 1.1	65 <b>104</b>	
	4.N.47	Low income older people in smaller semis Pensioners and singles in social rented flats	461 303	1.5 1.0	2.3 1.8	64 54	
Urban Adversity O Young Hardship							
	5.0.50	Young families in low cost private flats Struggling younger people in mixed tenure	634 257	2.0 0.8	2.1 1.7	94 47	
.P Struggling Estates		Young people in small, low cost terraces	212	0.7	2.3	30	
	5.P.53		641 0	2.0 0.0	1.6 0.9	<b>125</b> 0	
	5.P.54 5.P.55	Deprived and ethnically diverse in flats	0 0 507	0.0 0.0	1.2 0.8	0 0	
.Q Difficult Circumstances		Low income large families in social rented semis  Social rented flats, families and single parents	507 197	1.6 0.6	1.6 1.5	97 41	
	5.Q.58	Social reflict rats, ramilies and single parents Singles and young families, some receiving benefits Deprived areas and high-rise flats	478 122	1.5 0.4	1.5 1.8 2.0	85 19	
Not Private Households J.R. Not Private Households	2.4.55			0.7	2.0		
	6.R.61		2 36	0.0 0.1	0.1 0.3	11 41	
	6.R.62		0	0	0	0	
		Total households	31,564				





### **DOMINANT ACORN GROUP - HOUSEHOLDS**

 $@ \ 2022 \ CACI \ Limited \ and \ all \ other \ applicable \ third \ party \ notices \ (Acorn) \ can \ be \ found \ at \ www.caci.co.uk/copyright notices.pdf$ 

Source: OS Open Data 2018 P01463 Samuel Pepys, Huntington, PE29 3TF (5 Mile contour) Area: Dominant Acorn Category 0 % Affluent Achievers % Rising Prosperity % Comfortable Communities 0 % Financially Stretched Rings Ripton 0 % Urban Adversity ittle stukeley (Lefeline 0 Dominant Acorn Group Great/Stukeley **Acorn Groups** 1.A Lavish Lifestyles 1.B Executive Wealth 1.C Mature Money Needingworth 2.D City Sophisticates Huntingdon Ellin Easton 2.E Career Climbers St Ives Stow Longa 3.F Countryside Communities Holywell Godmanchester 3.G Successful Suburbs 3.H Steady Neighbourhoods 3.I Comfortable Seniors Gra 3.J Starting Out Swavesey on Feniorayton 4.K Student Life 4.L Modest Means Buckden 4.M Striving Families Offord Cluny West Perry 4.N Poorer Pensioners Offord D'Arcy Longstantor 5.0 Young Hardship Conington 5.P Struggling Estates 5.Q Difficult Circumstances 6.R Not Private Households Great Staughton Southoe Boxworth Area boundary Great

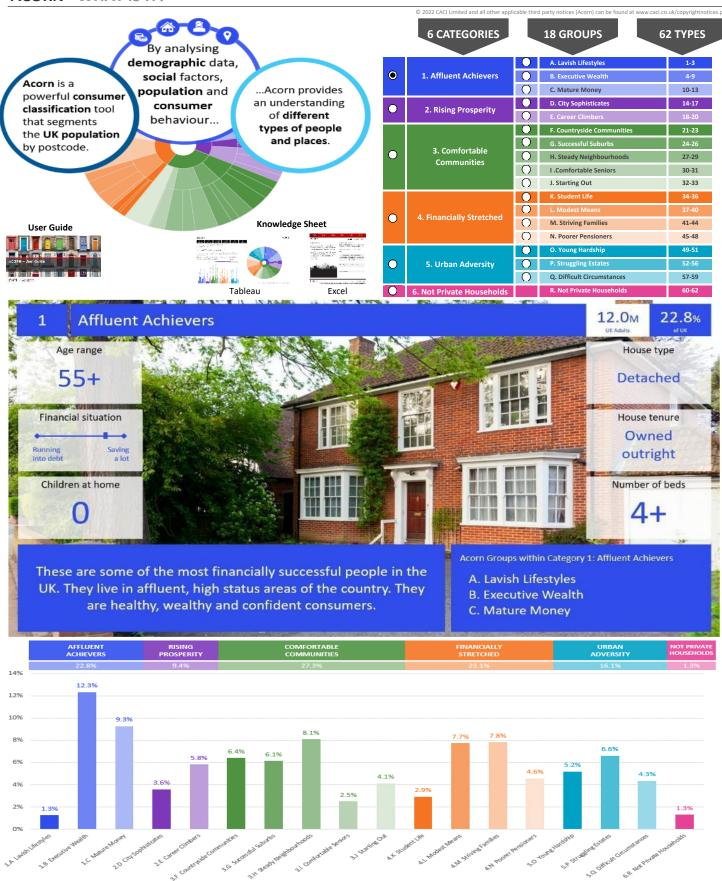


Elsworth





#### **ACORN - WHAT IS IT?**



United Kingdom