

CGA LICENCED PREMISES

© 2024 CACI Limited and all other applicable third party notices (CGA) can be found at www.caci.co.uk/copyrightnotices.pdf

Area: P04134_Pike & Eel, Daventry, NN11 4RB (1 N Base: Great Britain

Year: 2023

Licence Type	Profile	Per 1000 Pop (Area)	Per 1000 Pop (Base)	Index	0	100 2	.00
Pubs & Full On	10	69.9	81.7	86			
Proprietary Club	2	14.0	7.3	192			
Registered Club	5	35.0	28.2	124			
Restaurant	3	21.0	32.1	65			
Residential	0	0.0	2.7	0			

Name	Description	License Type	Owner Name	Postcode
Slim Jims Snooker Club	Independent Free	Proprietary Club	Independent Free	NN11 4AB
George	Punch Pub Company	Pubs & Full On	Punch Pub Company	NN11 4AG
Plume Of Feathers	Stonegate Pub Company	Pubs & Full On	Stonegate Pub Company	NN11 4BH
Daventry Conservative Club	Independent Free	Registered Club	Independent Free	NN11 4BQ
Chasers	Independent Free	Pubs & Full On	Independent Free	NN11 4BT
Daventry Leisure Centre	Independent Free	Proprietary Club	Independent Free	NN11 0QE
Lion	Star Pubs & Bars	Pubs & Full On	Star Pubs & Bars	NN11 4HT
Daventry Masonic Club Peppermill	Independent Free	Registered Club	Independent Free	NN11 4HT
	Stonegate Pub Company	Pubs & Full On	Stonegate Pub Company	NN11 4TQ
Daventry District Sports Club	Independent Free	Registered Club	Independent Free	NN11 4ST
Saracens Head	Wetherspoons GB	Pubs & Full On	Wetherspoons GB	NN11 4GG
Dun Cow	Punch Pub Company	Pubs & Full On	Punch Pub Company	NN11 4GG
New India Cottage Daventry Town Football Club	Independent Free	Restaurant	Independent Free	NN11 4AJ
	Independent Free	Registered Club	Independent Free	NN11 4NS
Daventry Indoor Bowls Club	Independent Free	Registered Club	Independent Free	NN11 4NS
Water Margin	Independent Free	Restaurant	Independent Free	NN11 4HU
De Vere Staverton Park	Principal Hotels	Pubs & Full On	Starwood Capital Group	NN11 6JT
Abduls	Independent Free	Restaurant	Independent Free	NN11 4HU
Early Doors Micropub	Independent Free	Pubs & Full On	Independent Free	NN11 4AB
Mojo	Independent Free	Pubs & Full On	Independent Free	NN11 4RH



MAP OF AREA

© 2024 CACI Limited and all other applicable third party notices (CGA) can be found at www.caci.co.uk/copyrightnotices.pdf

Source: OS Open Data 2018





acorn

CATEGORY GROUP TYPE MAP WHAT IS ACORN?

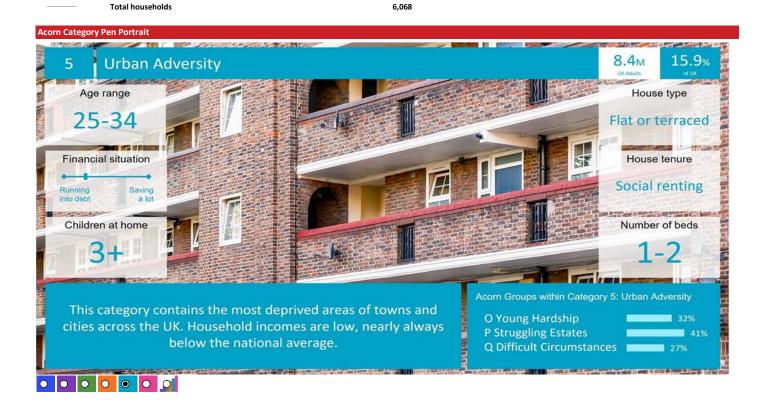
ACORN CATEGORY PROFILE - HOUSEHOLDS

© 2024 CACI Limited and all other applicable third party notices (Acorn) can be found at www.caci.co.uk/copyrightnotices.pd

Area: P04134_Pike & Eel, Daventry, NN11 4RB (1 Mile contour)

Base: Great |
Year: 2023

Acorn Cat	egory D	escription	Area Profile	% for Area	% for Base	Index 0	100	200
0	1	Affluent Achievers	516	8.5	22.1	39		
0	2	Rising Prosperity	145	2.4	10.2	23		
0	3	Comfortable Communities	1,754	28.9	26.5	109		
\bigcirc	4	Financially Stretched	2,792	46.0	23.7	194		
O	5	Urban Adversity	852	14.0	17.2	82		
O	6	Not Private Households	9	0.1	0.3	43		
O	Graph	1						









CATEGORY GROUP TYPE MAP WHAT IS ACORN?

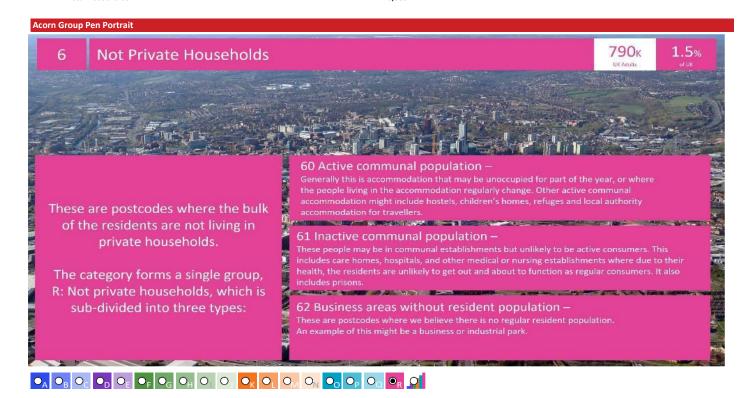
ACORN GROUP PROFILE - HOUSEHOLDS

© 2024 CACI Limited and all other applicable third party notices (Acorn) can be found at www.caci.co.uk/copyrightnotices.pc

Area: P04134_Pike & Eel, Daventry, NN11 4RB (1 Mile contour)
Base: Great Britain

Year: 2023

Acorn Group Des	scription	Area Profile	% for Area	% for Base	Index 0	100	200
1. Afflue	nt Achievers	ı					
1.A	Lavish Lifestyles	0	0.0	1.1	0		
1.B	Executive Wealth	379	6.2	11.3	55		
1.C	Mature Money	137	2.3	9.6	23		
2. Rising	Prosperity						
2.D	City Sophisticates	0	0.0	3.8	0		
2.E	Career Climbers	145	2.4	6.4	38		
3. Comfo	rtable Communities						
3.F	Countryside Communities	232	3.8	5.7	67		
3.G	Successful Suburbs	663	10.9	6.0	184		
3.H	Steady Neighbourhoods	253	4.2	7.4	56		
3.1	Comfortable Seniors	364	6.0	2.9	210		
3.J	Starting Out	242	4.0	4.6	88		
4. Financ	ially Stretched						
4.K	Student Life	0	0.0	2.5	0		
4.L	Modest Means	680	11.2	8.0	140		
4.M	Striving Families	1,670	27.5	7.4	369		
4.N	Poorer Pensioners	442	7.3	5.8	126		
5. Urban	Adversity						
5.0	Young Hardship	484	8.0	6.3	128		
5.P	Struggling Estates	189	3.1	5.7	55		
5.Q	Difficult Circumstances	179	2.9	5.2	56		
6. Not Pr	ivate Households						
6.R	Not Private Households	9	0.1	0.3	43		
Total h	ouseholds	6,068					










CATEGORY GROUP TYPE MAP WHAT IS ACORN?

ACORN TYPE PROFILE - HOUSEHOLDS

P04134_Pike & Eel, Daventry, NN11 4RB (1 Mile contour) Area:

Base: Great Britain

2023 Year:







Year: 2023							Pofile %
Acorn Type Description			Area Profile	% for Area	% for Base	Index	0 100 200
1. Affluent Achievers 1.A Lavish Lifestyles							
•	1.A.1 1.A.2 1.A.3	Exclusive enclaves Metropolitan money Large house luxury	0 0 0	0.0 0.0 0.0	0.1 0.1 0.9	0 0 0	
1.B Executive Wealth	1.B.4 1.B.5 1.B.6 1.B.7 1.B.8 1.B.9	Asset rich families Wealthy countryside commuters Financially comfortable families Affluent professionals Prosperous suburban families Well-off edge of towners	4 0 289 0 0 86	0.1 0.0 4.8 0.0 0.0 1.4	2.6 2.5 2.2 0.9 1.5 1.6	2 0 214 0 0 88	=-
1.C Mature Money	1.C.12	Better-off villagers Settled suburbia, older people Retired and empty nesters Upmarket downsizers	24 0 113 0	0.4 0.0 1.9 0.0	3.1 2.8 2.5 1.3	13 0 76 0	
2. Rising Prosperity 2.D City Sophisticates							
	2.D.15 2.D.16	Townhouse cosmopolitans Younger professionals in smaller flats Metropolitan professionals Socialising young renters	0 0 0 0	0.0 0.0 0.0 0.0	0.7 1.5 0.7 1.0	0 0 0 0	
2.E Career Climbers	2.E.18 2.E.19 2.E.20	Career driven young families First time buyers in small, modern homes Mixed metropolitan areas	145 0 0	2.4 0.0 0.0	2.0 3.4 1.0	121 0 0	=
3. Comfortable Communities 3.F Countryside Communities	3.F.21	Farms and cottages	0	0.0	1.5	0	
3.G Successful Suburbs	3.F.22 3.F.23	Older couples and families in rural areas Owner occupiers in small towns and villages	6 226	0.1 3.7	1.0 3.2	10 116	—.
3.H Steady Neighbourhoods	3.G.24 3.G.25 3.G.26	Comfortably-off families in modern housing Larger family homes, multi-ethnic areas Semi-professional families, owner occupied neighbourhoods	612 0 51	10.1 0.0 0.8	2.7 0.8 2.4	374 0 35	
3.I Comfortable Seniors	3.H.27 3.H.28 3.H.29	Suburban semis, conventional attitudes Owner occupied terraces, average income Established suburbs, older families	195 24 34	3.2 0.4 0.6	3.5 1.6 2.3	93 25 24	=
	3.I.30 3.I.31	Older people, neat and tidy neighbourhoods Elderly singles in purpose-built accommodation	364 0	6.0 0.0	2.4 0.5	253 0	
3.J Starting Out	3.J.32 3.J.33	Educated families in terraces, young children Smaller houses and starter homes	36 206	0.6 3.4	2.2 2.4	28 141	
4. Financially Stretched 4.K Student Life							
4.L Modest Means	4.K.34 4.K.35 4.K.36	Student flats and halls of residence Term-time terraces Educated young people in flats and tenements	0 0 0	0.0 0.0 0.0	0.3 0.2 1.9	0 0 0	
	4.L.37 4.L.38 4.L.39 4.L.40	Low cost flats in suburban areas Semi-skilled workers in traditional neighbourhoods Fading owner occupied terraces High occupancy terraces, culturally diverse family areas	128 446 106 0	2.1 7.4 1.7 0.0	1.4 2.6 2.9 1.0	146 280 60 0	_
4.M Striving Families	4.M.42 4.M.43	Labouring semi-rural estates Struggling young families in post-war terraces Families in right-to-buy estates Post-war estates, limited means	43 667 372 588	0.7 11.0 6.1 9.7	1.6 1.6 2.0 2.2	44 670 301 445	_
4.N Poorer Pensioners	4.N.46 4.N.47	Pensioners in social housing, semis and terraces Elderly people in social rented flats Low income older people in smaller semis Pensioners and singles in social rented flats	119 126 196 1	2.0 2.1 3.2 0.0	0.8 1.0 2.2 1.7	249 201 145 1	
5. Urban Adversity 5.0 Young Hardship							
5.P Struggling Estates	5.0.50	Young families in low cost private flats Struggling younger people in mixed tenure Young people in small, low cost terraces	268 216 0	4.4 3.6 0.0	2.2 1.8 2.3	202 198 0	
	5.P.53 5.P.54 5.P.55	Poorer families, many children, terraced housing Low income terraces Multi-ethnic, purpose-built estates Deprived and ethnically diverse in flats Low income large families in social rented semis	48 0 0 0 141	0.8 0.0 0.0 0.0 2.3	1.6 0.8 1.0 0.7 1.6	51 0 0 0 1 45	=
5.Q Difficult Circumstances	5.Q.58	Social rented flats, families and single parents Singles and young families, some receiving benefits Deprived areas and high-rise flats	14 69 96	0.2 1.1 1.6	1.5 1.8 2.0	15 65 80	-
6. Not Private Households 6.R Not Private Households							
	6.R.61	Active communal population Inactive communal population Business areas without resident population	0 9 0	0.0 0.1 0	0.1 0.3 0	0 52 0	\equiv
		Total households	6,068				



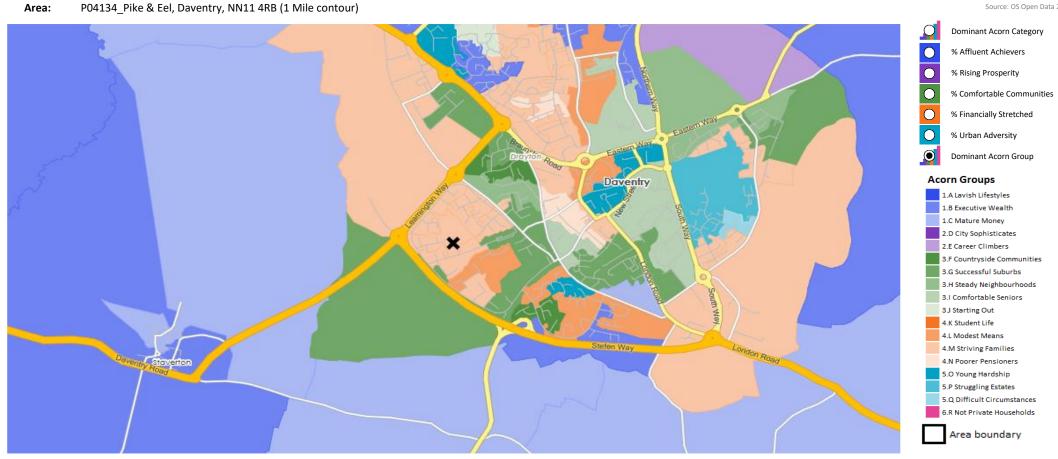


CATEGORY GROUP TYPE MAP WHAT IS ACORN?

DOMINANT ACORN GROUP - HOUSEHOLDS

© 2024 CACI Limited and all other applicable third party notices (Acorn) can be found at www.caci.co.uk/copyrightnotices.pdf

Source: OS Open Data 2018



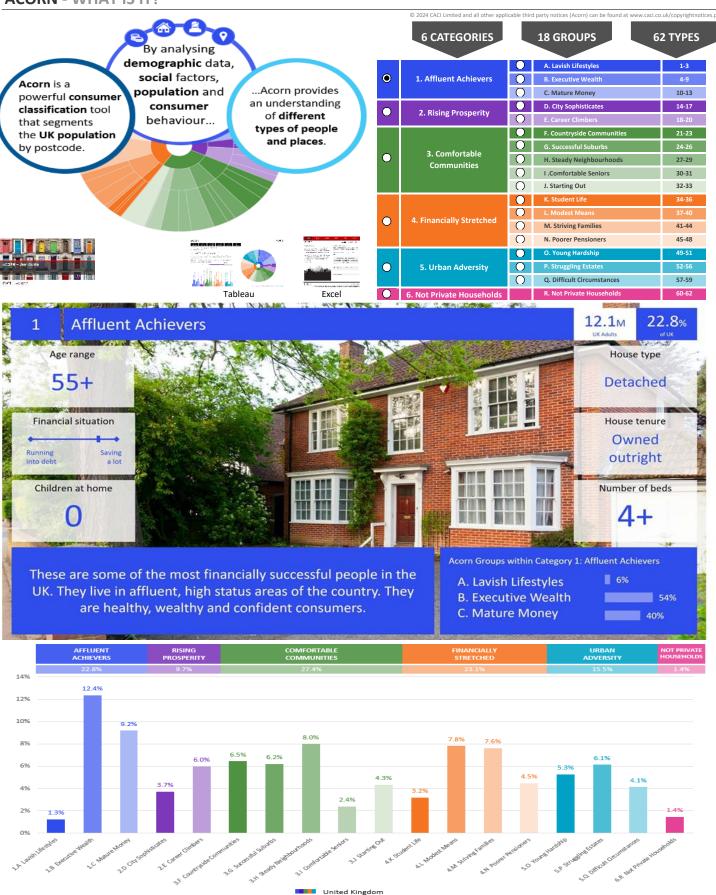






CATEGORY GROUP TYPE MAP WHAT IS ACORN?

ACORN - WHAT IS IT?





MAP OF AREA

© 2024 CACI Limited and all other applicable third party notices can be found at www.caci.co.uk/copyrightnotices.pdf

Source: OS Open Data 2018

Area: P04134_Pike & Eel, Daventry, NN11 4RB (1 Mile contour) Daventry