

# **CGA LICENCED PREMISES**

© 2024 CACI Limited and all other applicable third party notices (CGA) can be found at www.caci.co.uk/copyrightnotices.pdf

Area: P03837\_Tafarn Ty Gwyn, Anglesey, LL61 5UJ
Base: Great Britain

Year: 2023

Licence Type	Profile	Per 1000 Pop (Area)	Per 1000 Pop (Base)	Index	0	100	200
Pubs & Full On	2	58.5	81.7	72			
Proprietary Club	1	29.2	7.3	402			
Registered Club	1	29.2	28.2	104			
Restaurant	0	0.0	32.1	0			
Residential	0	0.0	2.7	0			

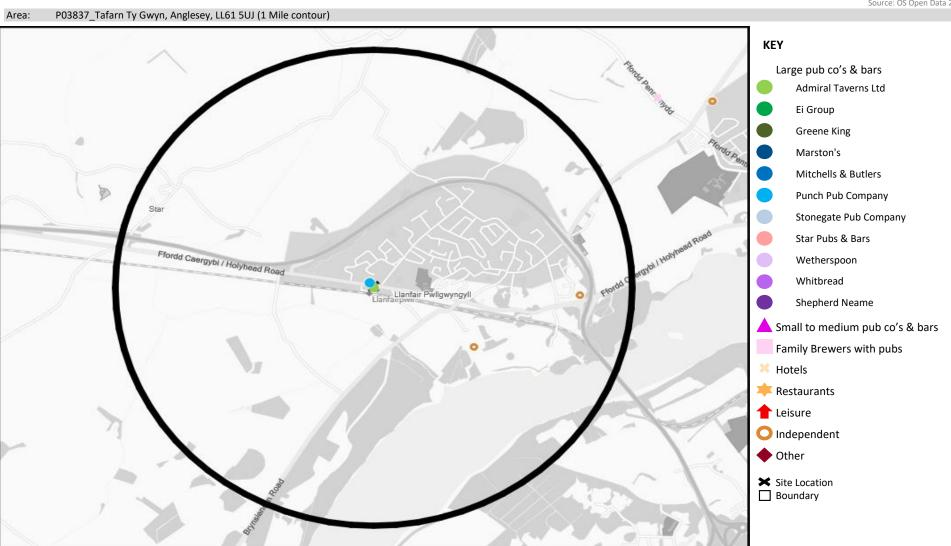
Name	Description	License Type	Owner Name	Postcode
Tafarn Ty Gwyn	Admiral Taverns Ltd	Pubs & Full On	Admiral Taverns Ltd	LL61 5UJ
Carreg Bran Hotel & Country Club	Independent Free	Proprietary Club	Independent Free	LL61 5YH
Penrhos Arms	Punch Pub Company	Pubs & Full On	Punch Pub Company	LL61 5YQ
Jsmt Indefatigable	Independent Free	Registered Club	Independent Free	LL61 6NT



# **MAP OF AREA**

© 2024 CACI Limited and all other applicable third party notices (CGA) can be found at www.caci.co.uk/copyrightnotices.pdf

Source: OS Open Data 2018







CATEGORY GROUP TYPE MAP WHAT IS ACORN?

### **ACORN CATEGORY PROFILE - HOUSEHOLDS**

© 2024 CACI Limited and all other applicable third party notices (Acorn) can be found at www.caci.co.uk/copyrightnotices.c

Area: P03837\_Tafarn Ty Gwyn, Anglesey, LL61 5UJ (1 Mile contour)

Base: Great Britain Year: 2023

Acorn Cat	tegory D	Description	Area Profile	% for Area	% for Base	Index 0	100	200
0	1	Affluent Achievers	563	39.5	22.1	179		
0	2	Rising Prosperity	0	0.0	10.2	0		
0	3	Comfortable Communities	655	45.9	26.5	173		
<b>(</b>	4	Financially Stretched	191	13.4	23.7	57		
$\bigcirc$	5	Urban Adversity	0	0.0	17.2	0		
0	6	Not Private Households	17	1.2	0.3	346		
O	Grapl	h						









CATEGORY GROUP TYPE MAP WHAT IS ACORN?

### **ACORN GROUP PROFILE - HOUSEHOLDS**

© 2024 CACI Limited and all other applicable third party notices (Acorn) can be found at www.caci.co.uk/copyrightnotices.pdf

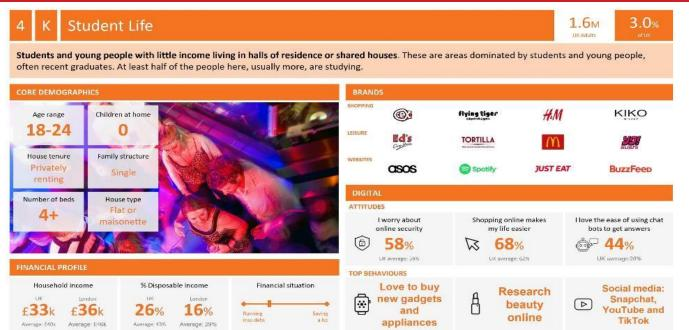
Area: P03837\_Tafarn Ty Gwyn, Anglesey, LL61 5UJ (1 Mile contour)

Base: Great Britain

Year: 2023

		Area Profile	% for Area	% for Base	Index 0	100	2
1. Affluent Achievers							
1.A Lavish Lifestyles		0	0.0	1.1	0		
1.B Executive Wealt	h	302	21.2	11.3	187		
1.C Mature Money		261	18.3	9.6	190		
. Rising Prosperity							
2.D City Sophisticate	es	0	0.0	3.8	0		
2.E Career Climbers		0	0.0	6.4	0		
. Comfortable Communit	ies						
3.F Countryside Cor	nmunities	485	34.0	5.7	593		
3.G Successful Subu	rbs	71	5.0	6.0	84		
3.H Steady Neighbo	urhoods	96	6.7	7.4	91		
3.I Comfortable Ser	niors	0	0.0	2.9	0		
3.J Starting Out		3	0.2	4.6	5		
. Financially Stretched							
4.K Student Life		0	0.0	2.5	0		
4.L Modest Means		60	4.2	8.0	53		
4.M Striving Families		102	7.2	7.4	96		
4.N Poorer Pensione	ers	29	2.0	5.8	35		
6. Urban Adversity							
5.0 Young Hardship		0	0.0	6.3	0		
5.P Struggling Estate	es	0	0.0	5.7	0		
5.Q Difficult Circums	tances	0	0.0	5.2	0		
6. Not Private Households							
6.R Not Private Hou	seholds	17	1.2	0.3	346		

#### Acorn Group Pen Portrait





 $\bullet_{\mathsf{A}} \bullet_{\mathsf{B}} \circ_{\mathsf{C}} \bullet_{\mathsf{D}} \circ_{\mathsf{E}} \bullet_{\mathsf{F}} \bullet_{\mathsf{G}} \circ_{\mathsf{H}} \circ_{\mathsf{O}} \circ_{\mathsf{D}} \circ_{\mathsf{K}} \circ_{\mathsf{L}} \circ_{\mathsf{M}} \circ_{\mathsf{M}} \circ_{\mathsf{O}} \circ_{\mathsf{D}} \circ$ 



CATEGORY GROUP TYPE MAP WHAT IS ACORN?

## **ACORN TYPE PROFILE - HOUSEHOLDS**

P03837\_Tafarn Ty Gwyn, Anglesey, LL61 5UJ (1 Mile contour)

Base: Great Britain

2023 Year:







ear: 2023						Pofile %
corn Type Description		Area Profile	% for Area	% for Base	Index	0 100
Affluent Achievers  1.A Lavish Lifestyles						
•	1.A.1 Exclusive enclaves 1.A.2 Metropolitan money	0	0.0 0.0	0.1 0.1	0	
1.B Executive Wealth	1.A.3 Large house luxury 1.B.4 Asset rich families	0 185	0.0 13.0	0.9 2.6	0 <b>491</b>	
	1.B.5 Wealthy countryside commuters 1.B.6 Financially comfortable families	20 90	1.4 6.3	2.5 2.2	57 <b>284</b>	
	<ul><li>1.B.7 Affluent professionals</li><li>1.B.8 Prosperous suburban families</li></ul>	0	0.0 0.0	0.9 1.5	0	
1.C Mature Money	1.B.9 Well-off edge of towners  1.C.10 Better-off villagers	7 101	0.5 7.1	1.6 3.1	31 <b>230</b>	
	1.C.11 Settled suburbia, older people 1.C.12 Retired and empty nesters	0 155	0.0 10.9	2.8 2.5	0 441	
Rising Prosperity	1.C.13 Upmarket downsizers	5	0.4	1.3	27	
2.D City Sophisticates	2.D.14 Townhouse cosmopolitans	0	0.0	0.7	0	
	2.D.15 Younger professionals in smaller flats     2.D.16 Metropolitan professionals     2.D.17 Socialising young renters	0 0 0	0.0 0.0 0.0	1.5 0.7 1.0	0 0 0	
2.E Career Climbers	2.E.18 Career driven young families	0	0.0	2.0	0	
	2.E.19 First time buyers in small, modern homes 2.E.20 Mixed metropolitan areas	0	0.0 0.0	3.4 1.0	0 0	
Comfortable Communities 3.F Countryside Communities	3.F.21 Farms and cottages	50	3.5	1.5	231	
	3.F.22 Older couples and families in rural areas 3.F.23 Owner occupiers in small towns and villages	250 185	17.5 13.0	1.0 3.2	1,744 404	
3.G Successful Suburbs	3.G.24 Comfortably-off families in modern housing	0	0.0	2.7	0	
3 II Staady Naighbaydaada	3.G.25 Larger family homes, multi-ethnic areas 3.G.26 Semi-professional families, owner occupied neighbourh	0 noods 71	0.0 5.0	0.8 2.4	0 <b>205</b>	
3.H Steady Neighbourhoods	3.H.27 Suburban semis, conventional attitudes 3.H.28 Owner occupied terraces, average income	0	0.0 0.0	3.5 1.6	0	
3.I Comfortable Seniors	3.H.29 Established suburbs, older families	96	6.7	2.3	288	
	3.I.30 Older people, neat and tidy neighbourhoods 3.I.31 Elderly singles in purpose-built accommodation	0	0.0 0.0	2.4 0.5	0 0	
3.J Starting Out	3.J.32 Educated families in terraces, young children 3.J.33 Smaller houses and starter homes	0	0.0 0.2	2.2 2.4	0 9	
Financially Stretched 4.K Student Life						
	4.K.35 Student flats and halls of residence 4.K.35 Term-time terraces	0	0.0 0.0	0.3 0.2	0	
4.L Modest Means	4.K.36 Educated young people in flats and tenements     4.L.37 Low cost flats in suburban areas	0	0.0	1.9 1.4	0 53	_
	4.L.39 Semi-skilled workers in traditional neighbourhoods 4.L.39 Fading owner occupied terraces	38 11	2.7 0.8	2.6 2.9	<b>101</b> 26	
1.M Striving Families	4.L.40 High occupancy terraces, culturally diverse family areas	0	0.0	1.0	0	
	4.M.41 Labouring semi-rural estates 4.M.42 Struggling young families in post-war terraces	24 5	1.7 0.4	1.6 1.6	106 21	
4.N Poorer Pensioners	4.M.43 Families in right-to-buy estates 4.M.44 Post-war estates, limited means	0 73	0.0 5.1	2.0 2.2	0 <b>235</b>	
	4.N.45 Pensioners in social housing, semis and terraces 4.N.46 Elderly people in social rented flats	29 0	2.0 0.0	0.8 1.0	<b>258</b> 0	
	4.N.47 Low income older people in smaller semis 4.N.48 Pensioners and singles in social rented flats	0	0.0 0.0	2.2 1.7	0 0	
Urban Adversity 5.0 Young Hardship	5.O.49 Young families in low cost private flats	0	0.0	2.2	0	
	5.0.50 Struggling younger people in mixed tenure 5.0.51 Young people in small, low cost terraces	0	0.0 0.0	1.8 2.3	0	
5.P Struggling Estates	5.P.52 Poorer families, many children, terraced housing	0	0.0	1.6	0	
	5.P.53 Low income terraces 5.P.54 Multi-ethnic, purpose-built estates 5.P.55 Deprived and ethnically diverse in flats	0 0 0	0.0 0.0	0.8 1.0	0 0 0	
5.Q Difficult Circumstances	5.P.56 Low income large families in social rented semis	0	0.0 0.0	0.7 1.6	0	
	5.Q.57 Social rented flats, families and single parents 5.Q.58 Singles and young families, some receiving benefits	0	0.0 0.0	1.5 1.8	0	
Not Private Households 6.R Not Private Households	5.Q.59 Deprived areas and high-rise flats	0	0.0	2.0	0	
o.n Wot Private Households	6.R.60 Active communal population 6.R.61 Inactive communal population	1 16	0.1 1.1	0.1 0.3	118 394	
	6.R.62 Business areas without resident population	0	0	0	0	
	Total households	1,426				





CATEGORY GROUP TYPE MAP WHAT IS ACORN?

## **DOMINANT ACORN GROUP - HOUSEHOLDS**

 $@\ 2024\ CACI\ Limited\ and\ all\ other\ applicable\ third\ party\ notices\ (Acorn)\ can\ be\ found\ at\ www.caci.co.uk/copyright notices.pdf$ 

P03837\_Tafarn Ty Gwyn, Anglesey, LL61 5UJ (1 Mile contour) Source: OS Open Data 2018 Area: Dominant Acorn Category % Affluent Achievers % Rising Prosperity % Comfortable Communities % Financially Stretched 0 % Urban Adversity Dominant Acorn Group **Acorn Groups** Menai Bridge 1.A Lavish Lifestyles 1.B Executive Wealth 1.C Mature Money 2.D City Sophisticates 2.E Career Climbers 3.F Countryside Communities 3.G Successful Suburbs 3.H Steady Neighbourhoods 3.I Comfortable Seniors 3.J Starting Out 4.K Student Life 4.L Modest Means 4.M Striving Families 4.N Poorer Pensioners 5.0 Young Hardship 5.P Struggling Estates 5.Q Difficult Circumstances 6.R Not Private Households Area boundary

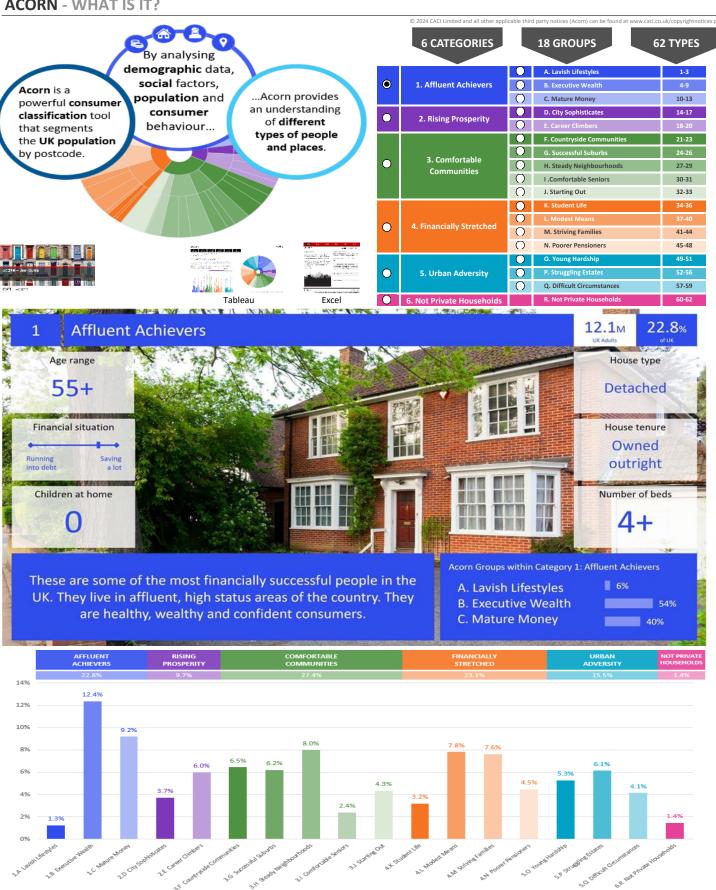






CATEGORY **GROUP** TYPE MAP WHAT IS ACORN?

### **ACORN - WHAT IS IT?**



United Kingdom



# **MAP OF AREA**

© 2024 CACI Limited and all other applicable third party notices can be found at www.caci.co.uk/copyrightnotices.pdf

Source: OS Open Data 2018

Area: P03837\_Tafarn Ty Gwyn, Anglesey, LL61 5UJ (1 Mile contour) Ffordd Caergybi / Holyhead Road Uanfair Pwllgwyngyll