

CGA LICENCED PREMISES

© 2024 CACI Limited and all other applicable third party notices (CGA) can be found at www.caci.co.uk/copyrightnotices.pdf

Area: P03672_Green Man, Lidlington, MK43 0RN (
Base: Great Britain

Year: 2023

Licence Type	Profile	Per 1000 Pop (Area)	Per 1000 Pop (Base)	Index	0	100	200
Pubs & Full On	1	61.0	81.7	75			
Proprietary Club	0	0.0	7.3	0			
Registered Club	0	0.0	28.2	0			
Restaurant	0	0.0	32.1	0			
Residential	0	0.0	2.7	0			

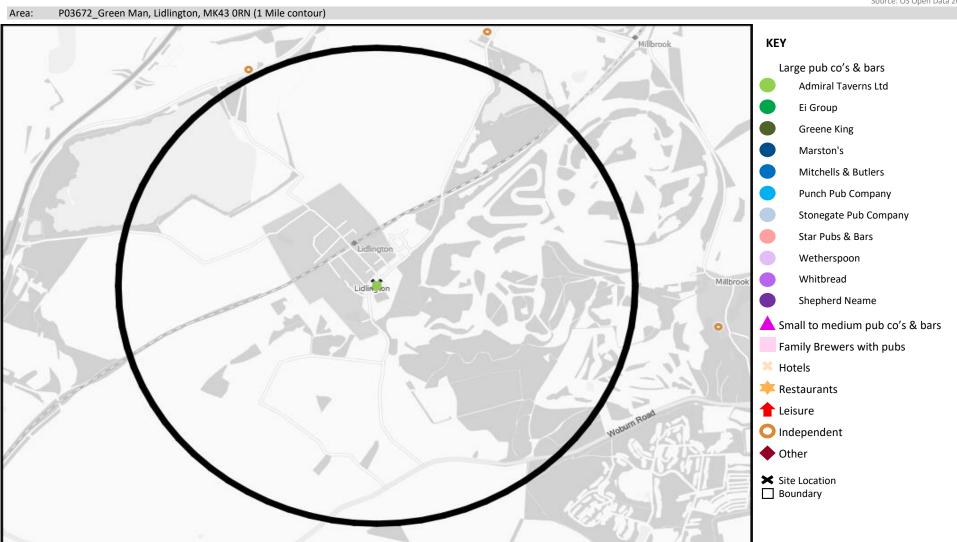
Name	Description	License Type	Owner Name	Postcode
Green Man	Admiral Taverns Ltd	Pubs & Full On	Admiral Taverns Ltd	MK43 ORN



MAP OF AREA

© 2024 CACI Limited and all other applicable third party notices (CGA) can be found at www.caci.co.uk/copyrightnotices.pdf

Source: OS Open Data 2018







CATEGORY GROUP TYPE MAP WHAT IS ACORN?

ACORN CATEGORY PROFILE - HOUSEHOLDS

© 2024 CACI Limited and all other applicable third party notices (Acorn) can be found at www.caci.co.uk/copyrightnotices.pdf

Area: P03672_Green Man, Lidlington, MK43 0RN (1 Mile contour)

Base: Great Britain

Year: 2023

Acorn Cat	egory D	escription	Area Profile	% for Area	% for Base	Index 0	100	200
O	1	Affluent Achievers	154	23.5	22.1	107		
0	2	Rising Prosperity	21	3.2	10.2	32		
(3	Comfortable Communities	344	52.6	26.5	198		
0	4	Financially Stretched	121	18.5	23.7	78		
0	5	Urban Adversity	14	2.1	17.2	12		
0	6	Not Private Households	0	0.0	0.3	0		
	Graph	'n						









CATEGORY GROUP TYPE MAP WHAT IS ACORN?

ACORN GROUP PROFILE - HOUSEHOLDS

© 2024 CACI Limited and all other applicable third party notices (Acorn) can be found at www.caci.co.uk/copyrightnotices.pdf

Area: P03672_Green Man, Lidlington, MK43 0RN (1 Mile contour)

Base: Great Britain

Year: 2023



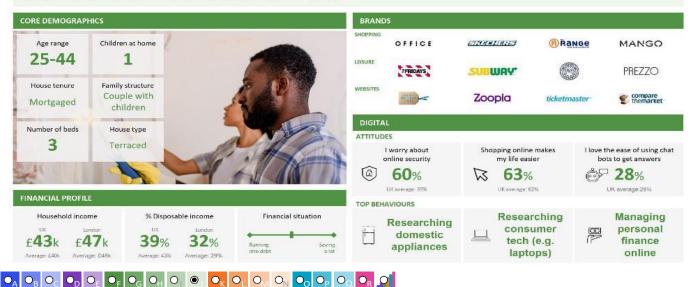
Acorn Group Pen Portrait

3 J Starting Out

2.2M

4.2%

Young couples and early career climbers in their first homes. Younger couples in their first home, starting a family, and others who are at an early stage of their career form a substantial proportion of the households in these areas.







CATEGORY GROUP TYPE MAP WHAT IS ACORN?

ACORN TYPE PROFILE - HOUSEHOLDS

P03672_Green Man, Lidlington, MK43 0RN (1 Mile contour)

Base: Great Britain

2023 Year:





ar: 2023							♥ Pofile %
orn Type Description			Area Profile	% for Area	% for Base	Index	0 100
Affluent Achievers 1.A Lavish Lifestyles							
1.B Executive Wealth	1.A.1 1.A.2 1.A.3	Exclusive enclaves Metropolitan money Large house luxury	0 0 0	0.0 0.0 0.0	0.1 0.1 0.9	0 0 0	
1.C Mature Money	1.B.4 1.B.5 1.B.6 1.B.7 1.B.8 1.B.9	Asset rich families Wealthy countryside commuters Financially comfortable families Affluent professionals Prosperous suburban families Well-off edge of towners	0 23 30 0 0	0.0 3.5 4.6 0.0 0.0 0.2	2.6 2.5 2.2 0.9 1.5 1.6	0 142 206 0 0 10	=
	1.C.12	Better-off villagers Settled suburbia, older people Retired and empty nesters Upmarket downsizers	100 0 0 0	15.3 0.0 0.0 0.0	3.1 2.8 2.5 1.3	497 0 0 0	=
Rising Prosperity D City Sophisticates			_			_	
	2.D.15 2.D.16	Townhouse cosmopolitans Younger professionals in smaller flats Metropolitan professionals Socialising young renters	0 0 0 0	0.0 0.0 0.0 0.0	0.7 1.5 0.7 1.0	0 0 0 0	
.E Career Climbers	2.E.19	Career driven young families First time buyers in small, modern homes Mixed metropolitan areas	21 0 0	3.2 0.0 0.0	2.0 3.4 1.0	163 0 0	
Comfortable Communities F. Countryside Communities	2.5.24	E-manufacture.		0.0	4.5		
.G Successful Suburbs	3.F.21 3.F.22 3.F.23	Farms and cottages Older couples and families in rural areas Owner occupiers in small towns and villages	0 0 94	0.0 0.0 14.4	1.5 1.0 3.2	0 0 448	_
.H Steady Neighbourhoods	3.G.25	Comfortably-off families in modern housing Larger family homes, multi-ethnic areas Semi-professional families, owner occupied neighbourhoods	0 0 188	0.0 0.0 28.7	2.7 0.8 2.4	0 0 1,186	
3.1 Comfortable Seniors	3.H.28	Suburban semis, conventional attitudes Owner occupied terraces, average income Established suburbs, older families	0 0 62	0.0 0.0 9.5	3.5 1.6 2.3	0 0 405	
	3.I.30 3.I.31	Older people, neat and tidy neighbourhoods Elderly singles in purpose-built accommodation	0 0	0.0 0.0	2.4 0.5	0	
3.J Starting Out	3.J.32 3.J.33	Educated families in terraces, young children Smaller houses and starter homes	0	0.0 0.0	2.2 2.4	0 0	
Financially Stretched K Student Life			_			_	
.L Modest Means	4.K.35	Student flats and halls of residence Term-time terraces Educated young people in flats and tenements	0 0 0	0.0 0.0 0.0	0.3 0.2 1.9	0 0 0	
	4.L.37 4.L.38 4.L.39 4.L.40	Low cost flats in suburban areas Semi-skilled workers in traditional neighbourhoods Fading owner occupied terraces High occupancy terraces, culturally diverse family areas	0 0 0 0	0.0 0.0 0.0 0.0	1.4 2.6 2.9 1.0	0 0 0	
M Striving Families	4.M.42 4.M.43	Labouring semi-rural estates Struggling young families in post-war terraces Families in right-to-buy estates Post-war estates, limited means	121 0 0 0	18.5 0.0 0.0 0.0	1.6 1.6 2.0 2.2	1,160 0 0 0	
N Poorer Pensioners	4.N.46 4.N.47	Pensioners in social housing, semis and terraces Elderly people in social rented flats Low income older people in smaller semis Pensioners and singles in social rented flats	0 0 0 0	0.0 0.0 0.0 0.0	0.8 1.0 2.2 1.7	0 0 0 0	
Urban Adversity O Young Hardship	5 0 40	Young families in low cost private flats	0	0.0	2.2	0	
.P Struggling Estates	5.0.50	Struggling younger people in mixed tenure Young people in small, low cost terraces	0	0.0 0.0 0.0	1.8 2.3	0	
	5.P.53 5.P.54 5.P.55	Poorer families, many children, terraced housing Low income terraces Multi-ethnic, purpose-built estates Deprived and ethnically diverse in flats Low income large families in social rented semis	8 0 0 0	1.2 0.0 0.0 0.0 0.0	1.6 0.8 1.0 0.7 1.6	78 0 0 0 0	
.Q Difficult Circumstances	5.Q.58	Social rented flats, families and single parents Singles and young families, some receiving benefits Deprived areas and high-rise flats	6 0 0	0.9 0.0 0.0	1.5 1.8 2.0	61 0 0	
Not Private Households i.R Not Private Households	6.5.5	Additional	_			•	
	6.R.61	Active communal population Inactive communal population Business areas without resident population	0 0 0	0.0 0.0 0	0.1 0.3 0	0 0 0	
		Total households	654				





CATEGORY GROUP TYPE MAP WHAT IS ACORN?

DOMINANT ACORN GROUP - HOUSEHOLDS

 $@\ 2024\ CACI\ Limited\ and\ all\ other\ applicable\ third\ party\ notices\ (Acorn)\ can\ be\ found\ at\ www.caci.co.uk/copyright notices.pdf$

P03672_Green Man, Lidlington, MK43 ORN (1 Mile contour) Source: OS Open Data 2018 Area: Dominant Acorn Category % Affluent Achievers 0 % Rising Prosperity % Comfortable Communities % Financially Stretched % Urban Adversity Dominant Acorn Group **Acorn Groups** 1.A Lavish Lifestyles 1.B Executive Wealth 1.C Mature Money 2.D City Sophisticates 2.E Career Climbers 3.F Countryside Communities 3.G Successful Suburbs 3.H Steady Neighbourhoods 3.I Comfortable Seniors 3.J Starting Out 4.K Student Life 4.L Modest Means 4.M Striving Families 4.N Poorer Pensioners 5.0 Young Hardship 5.P Struggling Estates 5.Q Difficult Circumstances 6.R Not Private Households Area boundary

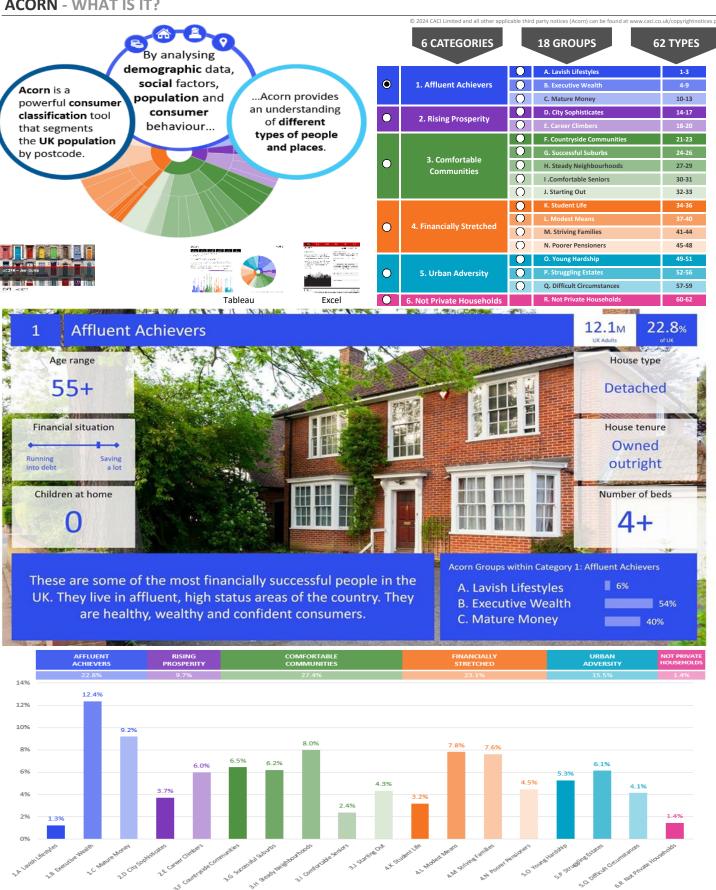






CATEGORY **GROUP** TYPE MAP WHAT IS ACORN?

ACORN - WHAT IS IT?



United Kingdom



MAP OF AREA

© 2024 CACI Limited and all other applicable third party notices can be found at www.caci.co.uk/copyrightnotices.pdf

Source: OS Open Data 2018

Area: P03672_Green Man, Lidlington, MK43 0RN (1 Mile contour) Millbrook Lidlington Brogborough