

CGA LICENCED PREMISES

© 2024 CACI Limited and all other applicable third party notices (CGA) can be found at www.caci.co.uk/copyrightnotices.pdf

Area: P03419_Harry Hotspur, Shrewsbury, SY1 3A⁻ Base: Great Britain

Year: 2023

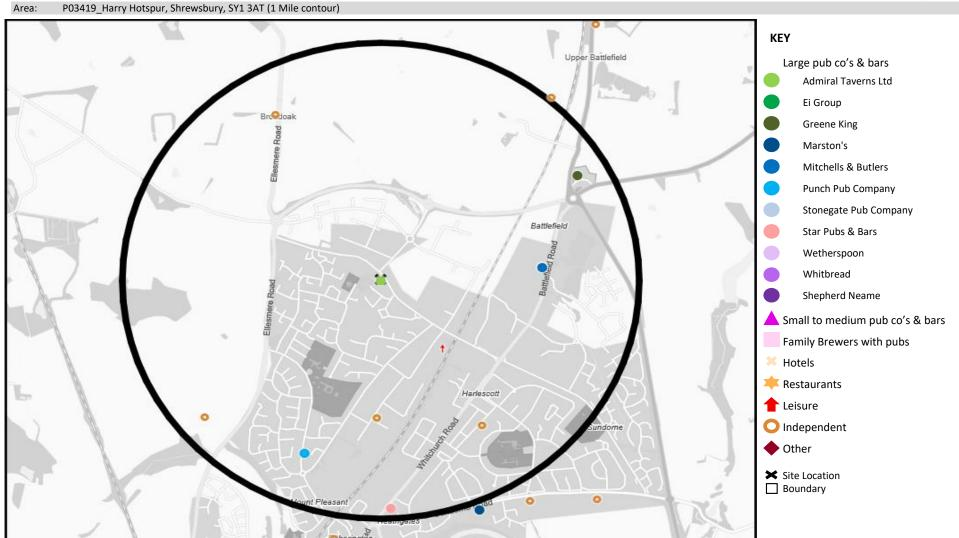
Licence Type	Profile	Per 1000 Pop (Area)	Per 1000 Pop (Base)	Index	0	100	200
Pubs & Full On	7	55.7	81.7	68			
Proprietary Club	2	15.9	7.3	219			
Registered Club	1	8.0	28.2	28			
Restaurant	1	8.0	32.1	25			
Residential	0	0.0	2.7	0			

Name	Description	License Type	Owner Name	Postcode
Steam Wagon Inn	Punch Pub Company	Pubs & Full On	Punch Pub Company	SY 1 3EP
Harry Hotspur	Admiral Taverns Ltd	Pubs & Full On	Admiral Taverns Ltd	SY 1 3AT
Heathgates	Star Pubs & Bars	Pubs & Full On	Star Pubs & Bars	SY 1 4DW
Harlescott Social Club	Independent Free	Registered Club	Independent Free	SY 1 4LP
Albright Hussey	Independent Free	Pubs & Full On	Independent Free	SY 4 3AF
Red Lion	Mitchells & Butlers	Pubs & Full On	Mitchells & Butlers	SY 1 4AB
Amf Bowling	Original Bowling Company	Proprietary Club	Original Bowling Company	SY 1 3AZ
Two Henrys	Greene King	Pubs & Full On	Greene King	SY 4 3EQ
Featherbed	Marston's	Pubs & Full On	Marston's	SY 1 4AB
Hencote	Independent Free	Proprietary Club	Independent Free	SY 4 3AA
Deja Brew	Independent Free	Restaurant	Independent Free	SY 1 3LD





MAP OF AREA



© 2024 CACI Limited and all other applicable third party notices (CGA) can be found at www.caci.co.uk/copyrightnotices.pdf Source: OS Open Data 2018





acorn

© 2024 CACI Limited and all other applicable third party notices (Acorn) can be found at www.caci.co.uk/copyrightnotices.pd

CATEGORY	GROUP	Түре	МАР	WHAT IS ACORN?

ACORN CATEGORY PROFILE - HOUSEHOLDS

- Area: P03419_Harry Hotspur, Shrewsbury, SY1 3AT (1 Mile contour)
- Base: Great Britain
- Year: 2023

Acorn Cat	tegory D	escription	Area Profile	% for Area	% for Base	Index 0	100	200
\bigcirc	1	Affluent Achievers	207	3.9	22.1	18		
0	2	Rising Prosperity	198	3.7	10.2	37		
O	3	Comfortable Communities	2,095	39.5	26.5	149		
0	4	Financially Stretched	1,735	32.7	23.7	138		
Ō	5	Urban Adversity	1,066	20.1	17.2	117		
0	6	Not Private Households	0	0.0	0.3	0		
0	Graph	1						

5,301

Total households

Acorn Category Pen Portrait







acorn

© 2024 CACI Limited and all other applicable third party notices (Acorn) can be found at www.caci.co.uk/copyrightnotices.pdf

4.1M

CATEGORY	GROUP	Түре	МАР	WHAT IS ACORN?

ACORN GROUP PROFILE - HOUSEHOLDS

- Area: P03419_Harry Hotspur, Shrewsbury, SY1 3AT (1 Mile contour)
- Base: Great Britain
- Year: 2023

Group Des	scription	Area Profile	% for Area	% for Base	Index 0	100	2
1. Afflue	nt Achievers						
1.A	Lavish Lifestyles	0	0.0	1.1	0		
1.B	Executive Wealth	73	1.4	11.3	12		
1.C	Mature Money	134	2.5	9.6	26		
2. Rising	Prosperity						
2.D	City Sophisticates	0	0.0	3.8	0		
2.E	Career Climbers	198	3.7	6.4	59		
3. Comfo	rtable Communities						
3.F	Countryside Communities	194	3.7	5.7	64		
3.G	Successful Suburbs	327	6.2	6.0	104		
3.H	Steady Neighbourhoods	1,409	26.6	7.4	359		
3.1	Comfortable Seniors	81	1.5	2.9	53		
3.J	Starting Out	84	1.6	4.6	35		
4. Financ	ially Stretched						
4.K	Student Life	0	0.0	2.5	0		
4.L	Modest Means	784	14.8	8.0	185		
4.M	Striving Families	687	13.0	7.4	174		
4.N	Poorer Pensioners	264	5.0	5.8	86		
5. Urban	Adversity						
5.0	Young Hardship	54	1.0	6.3	16		
5.P	Struggling Estates	657	12.4	5.7	217		
5.Q	Difficult Circumstances	355	6.7	5.2	128		
6. Not Pr	ivate Households						
6.R	Not Private Households	0	0.0	0.3	0		
Total h	ouseholds	5,301					

Acorn Group Pen Portrait

Modest Means

Younger families in smaller homes with below average incomes. Those located in London have a significantly lower level of disposable income when compared to this group across the rest of the country.





acorn

CATEGORY		GROUP	ТҮРЕ		МАР			WHAT IS ACORN?
ACORN TYPE PRO	FILE	- HOUSEHOLDS		0.000				
Area:P03419_Harry HotspurBase:Great BritainYear:2023	, Shrews	bury, SY1 3AT (1 Mile contour)		© 2024 CACI Limited ar	d all other applicable	third party notice:	s (Acorn) can be	found at www.caci.co.uk/copyrightnotices.p
Acorn Type Description				Area Profile	% for Area %	for Base	Index	0 100 200
1. Affluent Achievers 1.A Lavish Lifestyles								
1.B Executive Wealth	1.A.1 1.A.2 1.A.3	Exclusive enclaves Metropolitan money Large house luxury		0 0 0	0.0 0.0 0.0	0.1 0.1 0.9	0 0 0	
1.5 Executive wearin	1.B.4 1.B.5 1.B.6 1.B.7 1.B.8 1.B.9	Asset rich families Wealthy countryside commuters Financially comfortable families Affluent professionals Prosperous suburban families Well-off edge of towners		0 0 73 0 0	0.0 0.0 1.4 0.0 0.0 0.0	2.6 2.5 2.2 0.9 1.5 1.6	0 0 62 0 0 0	
1.C Mature Money		Better-off villagers Settled suburbia, older people		0 94 40 0	0.0 1.8 0.8 0.0	3.1 2.8 2.5 1.3	0 63 31 0	3
2. Rising Prosperity 2.D City Sophisticates	2 D 14	Townhouse cosmopolitans		0	0.0	0.7	0	
2.E Career Climbers	2.D.15 2.D.16		ts	0 0 0	0.0 0.0 0.0 0.0	1.5 0.7 1.0	0 0 0	
 Comfortable Communities 	2.E.18 2.E.19 2.E.20	Career driven young families First time buyers in small, modern h Mixed metropolitan areas	nomes	181 17 0	3.4 0.3 0.0	2.0 3.4 1.0	173 9 0	_
3.F Countryside Communities	3.F.21	Farms and cottages		0	0.0	1.5	0	
3.G Successful Suburbs	3.F.22 3.F.23		d villages	5 189 213	0.1 3.6 4.0	1.0 3.2 2.7	9 111 149	
	3.G.25	Larger family homes, multi-ethnic a Semi-professional families, owner c	reas	213 0 114	4.0 0.0 2.2	0.8 2.4	149 0 89	
3.H Steady Neighbourhoods		Suburban semis, conventional attitu Owner occupied terraces, average i Established suburbs, older families		1,213 0 196	22.9 0.0 3.7	3.5 1.6 2.3	660 0 158	
3.1 Comfortable Seniors 3.J Starting Out	3.I.30 3.I.31	Older people, neat and tidy neighbor Elderly singles in purpose-built acco		81 0	1.5 0.0	2.4 0.5	64 0	
	3.J.32 3.J.33	Educated families in terraces, youn Smaller houses and starter homes	g children	43 41	0.8 0.8	2.2 2.4	38 32	
4. Financially Stretched 4.K Student Life	4 4 24	Student flats and halls of residence		0	0.0	0.3	0	
4.L Modest Means	4.K.35 4.K.36	Term-time terraces Educated young people in flats and		0 0	0.0 0.0	0.2 1.9	0 0	
	4.L.37 4.L.38 4.L.39 4.L.40	Low cost flats in suburban areas Semi-skilled workers in traditional r Fading owner occupied terraces High occupancy terraces, culturally		115 519 150 0	2.2 9.8 2.8 0.0	1.4 2.6 2.9 1.0	150 372 97 0	
4.M Striving Families	4.M.42 4.M.43	Labouring semi-rural estates Struggling young families in post-wa Families in right-to-buy estates Post-war estates, limited means	ar terraces	81 180 323 103	1.5 3.4 6.1 1.9	1.6 1.6 2.0 2.2	96 207 299 89	
4.N Poorer Pensioners	4.N.45 4.N.46 4.N.47	Pensioners in social housing, semis Elderly people in social rented flats Low income older people in smaller	semis	168 0 90	3.2 0.0 1.7	0.8 1.0 2.2	403 0 76	
5. Urban Adversity 5.O Young Hardship	4.N.48	Pensioners and singles in social ren	ieu nats	6	0.1	1.7	7	
5.P Struggling Estates	5.0.50	Young families in low cost private fl Struggling younger people in mixed Young people in small, low cost terr	tenure	29 25 0	0.5 0.5 0.0	2.2 1.8 2.3	25 26 0	
Sa Surgging Lidles			lats	380 0 0 0 277	7.2 0.0 0.0 0.0 5.2	1.6 0.8 1.0 0.7 1.6	459 0 0 326	=
5.Q Difficult Circumstances	5.Q.57 5.Q.58	Social rented flats, families in social Singles and young families, some re Deprived areas and high-rise flats	gle parents	277 14 291 50	0.3 5.5 0.9	1.6 1.5 1.8 2.0	18 312 48	
6. Not Private Households 6.R Not Private Households	6.R.61	Active communal population Inactive communal population Business areas without resident population	nulation	0 0 0	0.0 0.0 0	0.1 0.3 0	0 0 0	=
	5.11.02	Total households		5,301	5	0	5	





DOMINANT ACORN GROUP - HOUSEHOLDS

Area: P03419_Harry Hotspur, Shrewsbury, SY1 3AT (1 Mile contour)

© 2024 CACI Limited and all other applicable third party notices (Acorn) can be found at www.caci.co.uk/copyrightnotices.pdf

Source: OS Open Data 2018

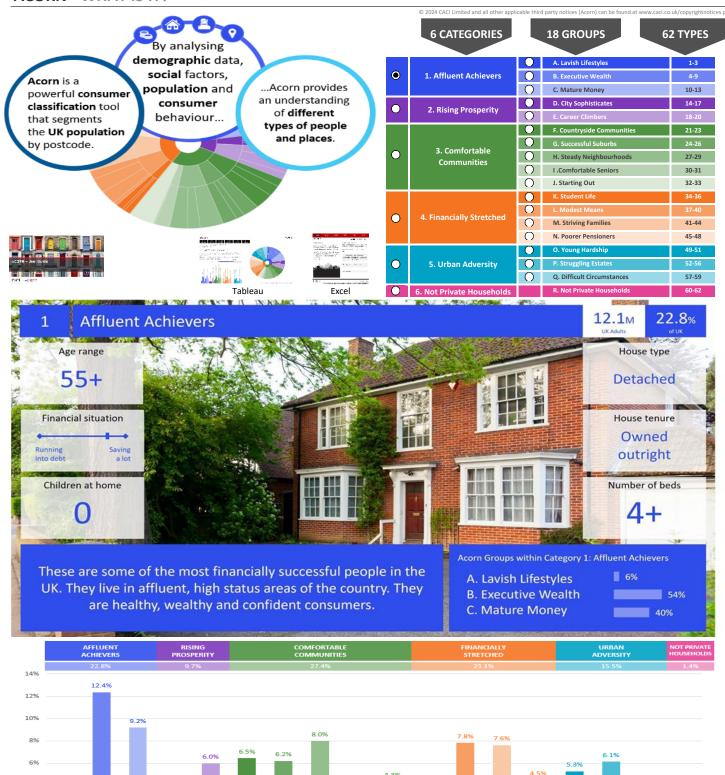


AC

acorn

CATEGORY GROUP TYPE MAP WHAT IS ACORN?		CATEGORY	GROUP	ТҮРЕ	МАР	WHAT IS ACORN?
--	--	----------	-------	------	-----	----------------

ACORN - WHAT IS IT?



Powered by InSite www.caci.co.uk

4%

Page 7 of 8 28/02/2024

United Kingdom

3.0 GVS

4.3%

A.M. Stivingers

A.L. Modest Me

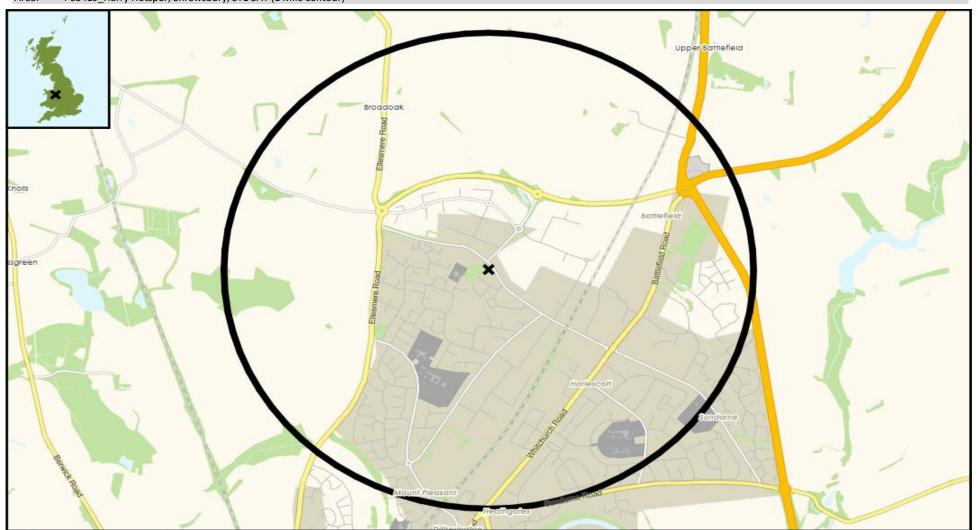
4 19

6.P. Not



MAP OF AREA

© 2024 CACI Limited and all other applicable third party notices can be found at www.caci.co.uk/copyrightnotices.pdf Source: OS Open Data 2018



Area: P03419_Harry Hotspur, Shrewsbury, SY1 3AT (1 Mile contour)

