

CGA LICENCED PREMISES

© 2024 CACI Limited and all other applicable third party notices (CGA) can be found at www.caci.co.uk/copyrightnotices.pdf

Area: P01389_Rolling Mill, Abertillery, NP13 1DA (
Base: Great Britain

Year: 2023

Licence Type	Profile	Per 1000 Pop (Area)	Per 1000 Pop (Base)	Index	0	100	200
Pubs & Full On	13	126.3	81.7	155			
Proprietary Club	1	9.7	7.3	133			
Registered Club	3	29.1	28.2	103			
Restaurant	2	19.4	32.1	61			
Residential	0	0.0	2.7	0			

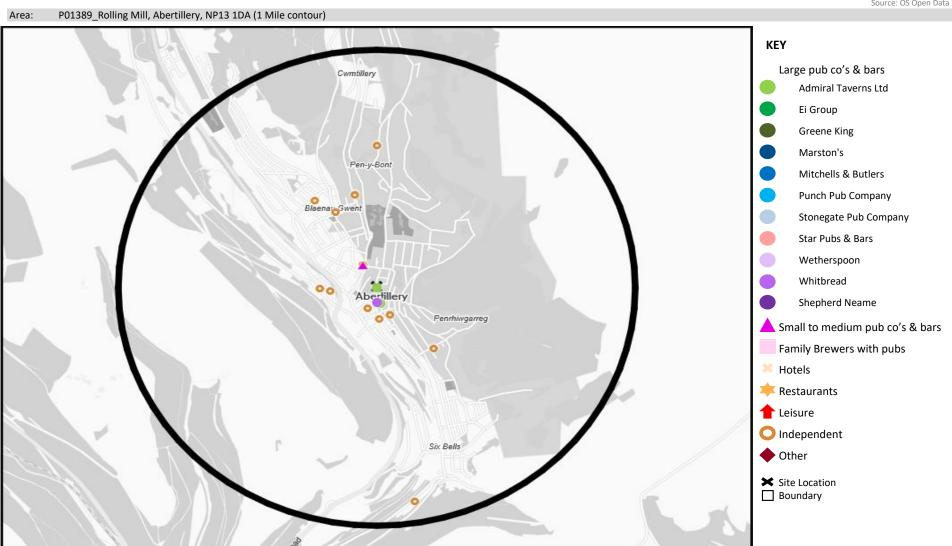
Name	Description	License Type	Owner Name	Postcode
Commercial Hotel	Admiral Taverns Ltd	Pubs & Full On	Admiral Taverns Ltd	NP13 1AH
Surge	Independent Free	Restaurant	Independent Free	NP13 1AH
Rolling Mill	Admiral Taverns Ltd	Pubs & Full On	Admiral Taverns Ltd	NP13 1DA
Garw	Independent Free	Pubs & Full On	Independent Free	NP13 1DG
Somerset Hotel	*Other Small Retail Groups	Pubs & Full On	*Other Small Retail Groups	NP13 1DJ
Newbridge End Inn	Independent Free	Pubs & Full On	Independent Free	NP13 1JF
Crown Inn	Independent Free	Pubs & Full On	Independent Free	NP13 1PG
Clynmawr Hotel	Independent Free	Pubs & Full On	Independent Free	NP13 1PH
Physique Health Club	Independent Free	Proprietary Club	Independent Free	NP13 1QD
Henrison Inn	Independent Free	Pubs & Full On	Independent Free	NP13 1UB
Foundry	Independent Free	Pubs & Full On	Independent Free	NP13 1UE
Abertillery Sport Centre	Independent Free	Registered Club	Independent Free	NP13 1QA
Six Bells Hotel	Independent Free	Pubs & Full On	Independent Free	NP13 2LX
Corner Club	Independent Free	Registered Club	Independent Free	NP13 1DL
Territorial Army	Independent Free	Registered Club	Independent Free	NP13 1AT
Dolls House	Red Dragon Pubs Ltd	Pubs & Full On	Red Dragon Pubs Ltd	NP13 1QA
Pontlottyn	Wetherspoons GB	Pubs & Full On	Wetherspoons GB	NP13 1DJ
Metropole Cultural & Conference	Centre Independent Free	Pubs & Full On	Independent Free	NP13 1AL
Vamos By The River	Independent Free	Restaurant	Independent Free	NP13 1UB



MAP OF AREA

© 2024 CACI Limited and all other applicable third party notices (CGA) can be found at www.caci.co.uk/copyrightnotices.pdf

Source: OS Open Data 2018







ACORN CATEGORY PROFILE - HOUSEHOLDS

© 2024 CACI Limited and all other applicable third party notices (Acorn) can be found at www.caci.co.uk/copyrightnotices.pd

Area: P01389_Rolling Mill, Abertillery, NP13 1DA (1 Mile contour)

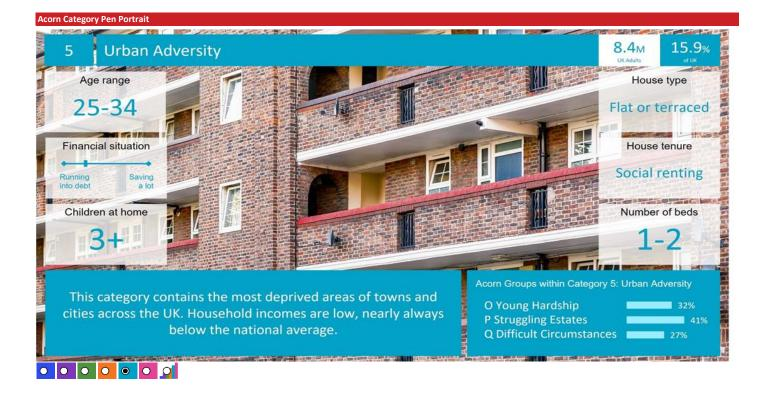
Base: Great Britain

Total households

Year: 2023

Acorn Cat	egory D	escription	Area Profile	% for Area	% for Base	Index 0	100	200
0	1	Affluent Achievers	59	1.3	22.1	6		
	2	Rising Prosperity	0	0.0	10.2	0		
	3	Comfortable Communities	161	3.4	26.5	13		
	4	Financially Stretched	3,900	82.6	23.7	349		
(5	Urban Adversity	584	12.4	17.2	72		
0	6	Not Private Households	16	0.3	0.3	99		
	Graph	1						

4,720









ACORN GROUP PROFILE - HOUSEHOLDS

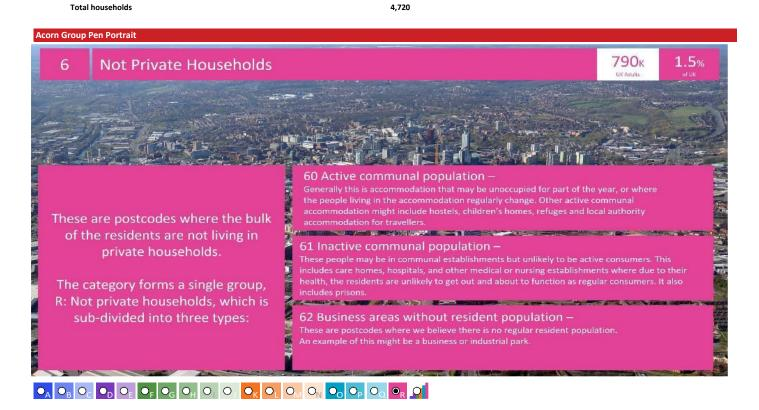
© 2024 CACI Limited and all other applicable third party notices (Acorn) can be found at www.caci.co.uk/copyrightnotices.pc

Area: P01389_Rolling Mill, Abertillery, NP13 1DA (1 Mile contour)

Base: Great Britain

Year: 2023

Group De	scription	Area Profile	% for Area	% for Base	Index 0	100	
1. Afflue	nt Achievers						
1.A	Lavish Lifestyles	0	0.0	1.1	0		
1.B	Executive Wealth	0	0.0	11.3	0		
1.C	Mature Money	59	1.3	9.6	13		
2. Rising	Prosperity						
2.D	City Sophisticates	0	0.0	3.8	0		
2.E	Career Climbers	0	0.0	6.4	0		
3. Comfo	rtable Communities						
3.F	Countryside Communities	112	2.4	5.7	41		
3.G	Successful Suburbs	36	0.8	6.0	13		
3.H	Steady Neighbourhoods	13	0.3	7.4	4		
3.1	Comfortable Seniors	0	0.0	2.9	0		
3.J	Starting Out	0	0.0	4.6	0		
4. Financ	ially Stretched						
4.K	Student Life	0	0.0	2.5	0		
4.L	Modest Means	2,870	60.8	8.0	762		
4.M	Striving Families	471	10.0	7.4	134		
4.N	Poorer Pensioners	559	11.8	5.8	206		
5. Urban	Adversity						
5.0	Young Hardship	584	12.4	6.3	198		
5.P	Struggling Estates	0	0.0	5.7	0		
5.Q	Difficult Circumstances	0	0.0	5.2	0		
6. Not Pr	ivate Households						
6.R	Not Private Households	16	0.3	0.3	99		









ACORN TYPE PROFILE - HOUSEHOLDS

P01389_Rolling Mill, Abertillery, NP13 1DA (1 Mile contour) Area:

Base: Great Britain

2023 Year:







							Pofile %
corn Type Description			Area Profile	% for Area	% for Base	Index	0 100
Affluent Achievers 1.A Lavish Lifestyles							
1.B Executive Wealth	1.A.1 1.A.2 1.A.3	Exclusive enclaves Metropolitan money Large house luxury	0 0 0	0.0 0.0 0.0	0.1 0.1 0.9	0 0 0	
	1.B.4 1.B.5 1.B.6 1.B.7 1.B.8 1.B.9	Asset rich families Wealthy countryside commuters Financially comfortable families Affluent professionals Prosperous suburban families Well-off edge of towners	0 0 0 0 0	0.0 0.0 0.0 0.0 0.0 0.0	2.6 2.5 2.2 0.9 1.5 1.6	0 0 0 0 0	
1.C Mature Money	1.C.11 1.C.12	Better-off villagers Settled suburbia, older people Retired and empty nesters Upmarket downsizers	4 0 55 0	0.1 0.0 1.2 0.0	3.1 2.8 2.5 1.3	3 0 47 0	
Rising Prosperity 2.D City Sophisticates							
	2.D.15 2.D.16	Townhouse cosmopolitans Younger professionals in smaller flats Metropolitan professionals Socialising young renters	0 0 0 0	0.0 0.0 0.0 0.0	0.7 1.5 0.7 1.0	0 0 0 0	
2.E Career Climbers	2.E.19	Career driven young families First time buyers in small, modern homes Mixed metropolitan areas	0 0 0	0.0 0.0 0.0	2.0 3.4 1.0	0 0 0	
Comfortable Communities 3.F Countryside Communities	2.5.24	Farms and authors	•	0.0	4.5	•	
3.G Successful Suburbs	3.F.21 3.F.22 3.F.23	Farms and cottages Older couples and families in rural areas Owner occupiers in small towns and villages	0 0 112	0.0 0.0 2.4	1.5 1.0 3.2	0 0 74	
3.H Steady Neighbourhoods	3.G.25	Comfortably-off families in modern housing Larger family homes, multi-ethnic areas Semi-professional families, owner occupied neighbourhoods	27 0 9	0.6 0.0 0.2	2.7 0.8 2.4	21 0 8	
	3.H.28	Suburban semis, conventional attitudes Owner occupied terraces, average income Established suburbs, older families	6 0 7	0.1 0.0 0.1	3.5 1.6 2.3	4 0 6	
3.I Comfortable Seniors	3.I.30 3.I.31	Older people, neat and tidy neighbourhoods Elderly singles in purpose-built accommodation	0	0.0 0.0	2.4 0.5	0	
3.J Starting Out	3.J.32	Educated families in terraces, young children Smaller houses and starter homes	0	0.0 0.0	2.2 2.4	0	
Financially Stretched 4.K Student Life	3.1.33	Sitialier flouses and starter florines		0.0	2.4	U	
		Student flats and halls of residence Term-time terraces Educated young people in flats and tenements	0 0 0	0.0 0.0 0.0	0.3 0.2 1.9	0 0 0	
4.L Modest Means	4.L.37 4.L.38 4.L.39 4.L.40	Low cost flats in suburban areas Semi-skilled workers in traditional neighbourhoods Fading owner occupied terraces High occupancy terraces, culturally diverse family areas	5 330 2,535 0	0.1 7.0 53.7 0.0	1.4 2.6 2.9 1.0	7 266 1,840 0	=
4.M Striving Families	4.M.42 4.M.43	Labouring semi-rural estates Struggling young families in post-war terraces Families in right-to-buy estates Post-war estates, limited means	0 22 35 414	0.0 0.5 0.7 8.8	1.6 1.6 2.0 2.2	0 28 36 403	=_
4.N Poorer Pensioners	4.N.45 4.N.46 4.N.47	Pensioners in social housing, semis and terraces Elderly people in social rented flats Low income older people in smaller semis Pensioners and singles in social rented flats	14 71 292 182	0.3 1.5 6.2 3.9	0.8 1.0 2.2 1.7	38 146 277 226	
Urban Adversity 5.0 Young Hardship							
	5.0.50	Young families in low cost private flats Struggling younger people in mixed tenure Young people in small, low cost terraces	26 16 542	0.6 0.3 11.5	2.2 1.8 2.3	25 19 507	_
5.P Struggling Estates	5.P.53 5.P.54 5.P.55	Poorer families, many children, terraced housing Low income terraces Multi-ethnic, purpose-built estates Deprived and ethnically diverse in flats Low income large families in social rented semis	0 0 0 0	0.0 0.0 0.0 0.0 0.0	1.6 0.8 1.0 0.7 1.6	0 0 0 0	
5.Q Difficult Circumstances	5.Q.57 5.Q.58	Social rented flats, families and single parents Singles and young families, some receiving benefits Deprived areas and high-rise flats	0 0	0.0 0.0 0.0	1.5 1.8 2.0	0 0 0	
Not Private Households 6.R Not Private Households	,						
	6.R.60 6.R.61 6.R.62		5 11 0	0.1 0.2 0	0.1 0.3 0	178 82 0	
		Total households	4,720				





DOMINANT ACORN GROUP - HOUSEHOLDS

 $@\ 2024\ CACI\ Limited\ and\ all\ other\ applicable\ third\ party\ notices\ (Acorn)\ can\ be\ found\ at\ www.caci.co.uk/copyright notices.pdf$

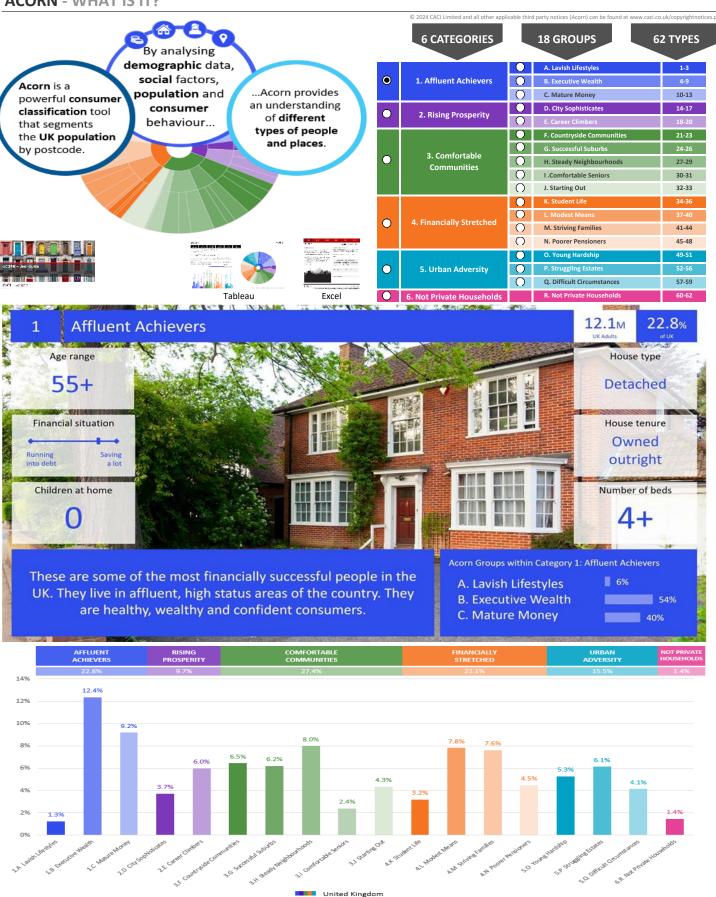
P01389 Rolling Mill, Abertillery, NP13 1DA (1 Mile contour) Source: OS Open Data 2018 Area: Dominant Acorn Category 0 % Affluent Achievers % Rising Prosperity % Comfortable Communities 0 % Financially Stretched 0 % Urban Adversity Dominant Acorn Group **Acorn Groups** 1.A Lavish Lifestyles 1.B Executive Wealth 1.C Mature Money 2.D City Sophisticates 2.E Career Climbers 3.F Countryside Communities 3.G Successful Suburbs 3.H Steady Neighbourhoods 3.I Comfortable Seniors 3.J Starting Out 4.K Student Life 4.L Modest Means 4.M Striving Families 4.N Poorer Pensioners 5.0 Young Hardship 5.P Struggling Estates 5.Q Difficult Circumstances 6.R Not Private Households Area boundary







ACORN - WHAT IS IT?





MAP OF AREA

© 2024 CACI Limited and all other applicable third party notices can be found at www.caci.co.uk/copyrightnotices.pdf Source: OS Open Data 2018

Area: P01389_Rolling Mill, Abertillery, NP13 1DA (1 Mile contour) Aberlillery Penrhiwgarreg