

CGA LICENCED PREMISES

© 2024 CACI Limited and all other applicable third party notices (CGA) can be found at www.caci.co.uk/copyrightnotices.pdf

Area: P00041_Angel, Hengoed, CF82 7PH (1 Mile c
 Base: Great Britain
 Year: 2023

Licence Type	Profile	Per 1000 Pop (Area)	Per 1000 Pop (Base)	Index	0	100	200
Pubs & Full On	6	50.0	81.7	61			
Proprietary Club	3	25.0	7.3	343			
Registered Club	3	25.0	28.2	89			
Restaurant	2	16.7	32.1	52			
Residential	0	0.0	2.7	0			

Name	Description	License Type	Owner Name	Postcode
Maescywmmmer Inn	*Other Small Retail Groups	Pubs & Full On	*Other Small Retail Groups	CF82 7PJ
Royal Oak	Stonegate Pub Company	Pubs & Full On	Stonegate Pub Company	CF82 7DY
New Cottage Dance Studios	Independent Free	Proprietary Club	Independent Free	CF82 7ED
Lindsay Constitutional Club	Independent Free	Registered Club	Independent Free	CF82 7HL
Cross Keys Inn	Punch Pub Company	Pubs & Full On	Punch Pub Company	CF82 7HN
Spice Tree	Independent Free	Restaurant	Independent Free	CF82 7PH
Angel Inn	Admiral Taverns Ltd	Pubs & Full On	Admiral Taverns Ltd	CF82 7PH
Bryn Meadow Golf & Country Club	Independent Free	Proprietary Club	Independent Free	CF82 7SN
Penallta Rugby And Football Club	Independent Free	Registered Club	Independent Free	CF82 7XW
Beech Tree Hotel	Ei Group	Pubs & Full On	Ei Group	CF82 7AB
Viceroy Of India	Independent Free	Restaurant	Independent Free	CF82 7AP
Ystrad Mynach Non-Political Club	Independent Free	Registered Club	Independent Free	CF82 7AA
Junction Inn	Independent Free	Pubs & Full On	Independent Free	CF82 7RA
Valley Greyhound Stadium	Independent Free	Proprietary Club	Independent Free	CF82 7SN

MAP OF AREA

© 2024 CACI Limited and all other applicable third party notices (CGA) can be found at www.caci.co.uk/copyrightnotices.pdf

Source: OS Open Data 2018

Area: P00041_Angel, Hengoed, CF82 7PH (1 Mile contour)



KEY

- Large pub co's & bars
 - Admiral Taverns Ltd
 - Ei Group
 - Greene King
 - Marston's
 - Mitchells & Butlers
 - Punch Pub Company
 - Stonegate Pub Company
 - Star Pubs & Bars
 - Wetherspoon
 - Whitbread
 - Shepherd Neame
- Small to medium pub co's & bars
 - Family Brewers with pubs
- Hotels
- Restaurants
- Leisure
- Independent
- Other
- Site Location
- Boundary

ACORN CATEGORY PROFILE - HOUSEHOLDS

© 2024 CACI Limited and all other applicable third party notices (Acorn) can be found at www.caci.co.uk/copyrightnotices.pdf

Area: P00041_Angel, Hengoed, CF82 7PH (1 Mile contour)
Base: Great Britain
Year: 2023

Acorn Category Description	Area Profile	% for Area	% for Base	Index 0	100	200
 1 Affluent Achievers	535	10.7	22.1	48		
 2 Rising Prosperity	260	5.2	10.2	51		
 3 Comfortable Communities	1,832	36.7	26.5	138		
 4 Financially Stretched	2,148	43.0	23.7	181		
 5 Urban Adversity	213	4.3	17.2	25		
 6 Not Private Households	9	0.2	0.3	52		
 Graph						
Total households	4,997					

Acorn Category Pen Portrait

4 Financially Stretched 12.2M UK Adults 23.1% of UK

Age range
All ages

Financial situation
Running into debt Saving a lot

Children at home
Mixed

House type
Semi-detached or terraced

House tenure
Social renting

Number of beds
1-3

Acorn Groups within Category 4: Financially Stretched

- K Student Life 13%
- L Modest Means 34%
- M Striving Families 34%
- N Poorer Pensioners 20%

This category contains a mix of traditional areas of Britain, including social housing developments specifically for the elderly. It also includes student term-time areas.

ACORN GROUP PROFILE - HOUSEHOLDS

© 2024 CACI Limited and all other applicable third party notices (Acorn) can be found at www.caci.co.uk/copyrightnotices.pdf

Area: P00041_Angel, Hengoed, CF82 7PH (1 Mile contour)
Base: Great Britain
Year: 2023

Acorn Group Description	Area Profile	% for Area	% for Base	Index 0	100	200
1. Affluent Achievers						
1.A Lavish Lifestyles	0	0.0	1.1	0		
1.B Executive Wealth	265	5.3	11.3	47		
1.C Mature Money	270	5.4	9.6	56		
2. Rising Prosperity						
2.D City Sophisticates	0	0.0	3.8	0		
2.E Career Climbers	260	5.2	6.4	82		
3. Comfortable Communities						
3.F Countryside Communities	225	4.5	5.7	79		
3.G Successful Suburbs	385	7.7	6.0	129		
3.H Steady Neighbourhoods	989	19.8	7.4	267		
3.I Comfortable Seniors	140	2.8	2.9	98		
3.J Starting Out	93	1.9	4.6	41		
4. Financially Stretched						
4.K Student Life	0	0.0	2.5	0		
4.L Modest Means	1,104	22.1	8.0	277		
4.M Striving Families	672	13.4	7.4	181		
4.N Poorer Pensioners	372	7.4	5.8	129		
5. Urban Adversity						
5.O Young Hardship	131	2.6	6.3	42		
5.P Struggling Estates	82	1.6	5.7	29		
5.Q Difficult Circumstances	0	0.0	5.2	0		
6. Not Private Households						
6.R Not Private Households	9	0.2	0.3	52		
Total households	4,997					

Acorn Group Pen Portrait

5 Q Difficult Circumstances 2.3M UK Adults 4.3% of UK

Young adults, many of whom are single parents, enduring hardship. Generally these are streets with a higher proportion of younger people. The bulk of the housing is flats rented from the council or housing association although there may also be some socially rented terraced housing.

CORE DEMOGRAPHICS

Age range 25-44	Children at home 1
House tenure Social renting	Family structure Single parent
Number of beds 1	House type Flat or maisonette

FINANCIAL PROFILE

Household income UK: £20k London: £25k <small>Average: £40k Average: £46k</small>	% Disposable income UK: 34% London: 29% <small>Average: 43% Average: 29%</small>	Financial situation
---	--	-------------------------

BRANDS

SHOPPING:

LEISURE:

WEBSITES:

DIGITAL

ATTITUDES

- I worry about online security: **56%** (UK average: 58%)
- Shopping online makes my life easier: **59%** (UK average: 62%)
- I love the ease of using chat bots to get answers: **29%** (UK average: 28%)

TOP BEHAVIOURS

- Around 1 in 5 won't have used the internet recently
- Below average social media use – apart from TikTok and Snapchat
- Watching TV / videos on YouTube



CATEGORY	GROUP	TYPE	MAP	WHAT IS ACORN?
----------	-------	------	-----	----------------

ACORN TYPE PROFILE - HOUSEHOLDS

© 2024 CACI Limited and all other applicable third party notices (Acorn) can be found at www.caci.co.uk/copyrightnotices.pdf

Area: P00041_Angel, Hengoed, CF82 7PH (1 Mile contour)
 Base: Great Britain
 Year: 2023

Sort by: Corn Structure
 Index
 Profile %

Acorn Type Description	Area Profile	% for Area	% for Base	Index	0	100	200
1. Affluent Achievers							
1.A Lavish Lifestyles							
1.A.1 Exclusive enclaves	0	0.0	0.1	0			
1.A.2 Metropolitan money	0	0.0	0.1	0			
1.A.3 Large house luxury	0	0.0	0.9	0			
1.B Executive Wealth							
1.B.4 Asset rich families	123	2.5	2.6	93			
1.B.5 Wealthy countryside commuters	0	0.0	2.5	0			
1.B.6 Financially comfortable families	139	2.8	2.2	125			
1.B.7 Affluent professionals	0	0.0	0.9	0			
1.B.8 Prosperous suburban families	0	0.0	1.5	0			
1.B.9 Well-off edge of towners	3	0.1	1.6	4			
1.C Mature Money							
1.C.10 Better-off villagers	33	0.7	3.1	21			
1.C.11 Settled suburbia, older people	90	1.8	2.8	64			
1.C.12 Retired and empty nesters	147	2.9	2.5	119			
1.C.13 Upmarket downsizers	0	0.0	1.3	0			
2. Rising Prosperity							
2.D City Sophisticates							
2.D.14 Townhouse cosmopolitans	0	0.0	0.7	0			
2.D.15 Younger professionals in smaller flats	0	0.0	1.5	0			
2.D.16 Metropolitan professionals	0	0.0	0.7	0			
2.D.17 Socialising young renters	0	0.0	1.0	0			
2.E Career Climbers							
2.E.18 Career driven young families	185	3.7	2.0	187			
2.E.19 First time buyers in small, modern homes	75	1.5	3.4	44			
2.E.20 Mixed metropolitan areas	0	0.0	1.0	0			
3. Comfortable Communities							
3.F Countryside Communities							
3.F.21 Farms and cottages	0	0.0	1.5	0			
3.F.22 Older couples and families in rural areas	0	0.0	1.0	0			
3.F.23 Owner occupiers in small towns and villages	225	4.5	3.2	140			
3.G Successful Suburbs							
3.G.24 Comfortably-off families in modern housing	385	7.7	2.7	286			
3.G.25 Larger family homes, multi-ethnic areas	0	0.0	0.8	0			
3.G.26 Semi-professional families, owner occupied neighbourhoods	0	0.0	2.4	0			
3.H Steady Neighbourhoods							
3.H.27 Suburban semis, conventional attitudes	748	15.0	3.5	432			
3.H.28 Owner occupied terraces, average income	20	0.4	1.6	25			
3.H.29 Established suburbs, older families	221	4.4	2.3	189			
3.I Comfortable Seniors							
3.I.30 Older people, neat and tidy neighbourhoods	140	2.8	2.4	118			
3.I.31 Elderly singles in purpose-built accommodation	0	0.0	0.5	0			
3.J Starting Out							
3.J.32 Educated families in terraces, young children	0	0.0	2.2	0			
3.J.33 Smaller houses and starter homes	93	1.9	2.4	78			
4. Financially Stretched							
4.K Student Life							
4.K.34 Student flats and halls of residence	0	0.0	0.3	0			
4.K.35 Term-time terraces	0	0.0	0.2	0			
4.K.36 Educated young people in flats and tenements	0	0.0	1.9	0			
4.L Modest Means							
4.L.37 Low cost flats in suburban areas	9	0.2	1.4	12			
4.L.38 Semi-skilled workers in traditional neighbourhoods	418	8.4	2.6	318			
4.L.39 Fading owner occupied terraces	677	13.5	2.9	464			
4.L.40 High occupancy terraces, culturally diverse family areas	0	0.0	1.0	0			
4.M Striving Families							
4.M.41 Labouring semi-rural estates	0	0.0	1.6	0			
4.M.42 Struggling young families in post-war terraces	8	0.2	1.6	10			
4.M.43 Families in right-to-buy estates	541	10.8	2.0	531			
4.M.44 Post-war estates, limited means	123	2.5	2.2	113			
4.N Poorer Pensioners							
4.N.45 Pensioners in social housing, semis and terraces	0	0.0	0.8	0			
4.N.46 Elderly people in social rented flats	0	0.0	1.0	0			
4.N.47 Low income older people in smaller semis	372	7.4	2.2	333			
4.N.48 Pensioners and singles in social rented flats	0	0.0	1.7	0			
5. Urban Adversity							
5.O Young Hardship							
5.O.49 Young families in low cost private flats	16	0.3	2.2	15			
5.O.50 Struggling younger people in mixed tenure	75	1.5	1.8	83			
5.O.51 Young people in small, low cost terraces	40	0.8	2.3	35			
5.P Struggling Estates							
5.P.52 Poorer families, many children, terraced housing	0	0.0	1.6	0			
5.P.53 Low income terraces	0	0.0	0.8	0			
5.P.54 Multi-ethnic, purpose-built estates	0	0.0	1.0	0			
5.P.55 Deprived and ethnically diverse in flats	0	0.0	0.7	0			
5.P.56 Low income large families in social rented semis	82	1.6	1.6	103			
5.Q Difficult Circumstances							
5.Q.57 Social rented flats, families and single parents	0	0.0	1.5	0			
5.Q.58 Singles and young families, some receiving benefits	0	0.0	1.8	0			
5.Q.59 Deprived areas and high-rise flats	0	0.0	2.0	0			
6. Not Private Households							
6.R Not Private Households							
6.R.60 Active communal population	0	0.0	0.1	0			
6.R.61 Inactive communal population	9	0.2	0.3	63			
6.R.62 Business areas without resident population	0	0	0	0			
Total households	4,997						

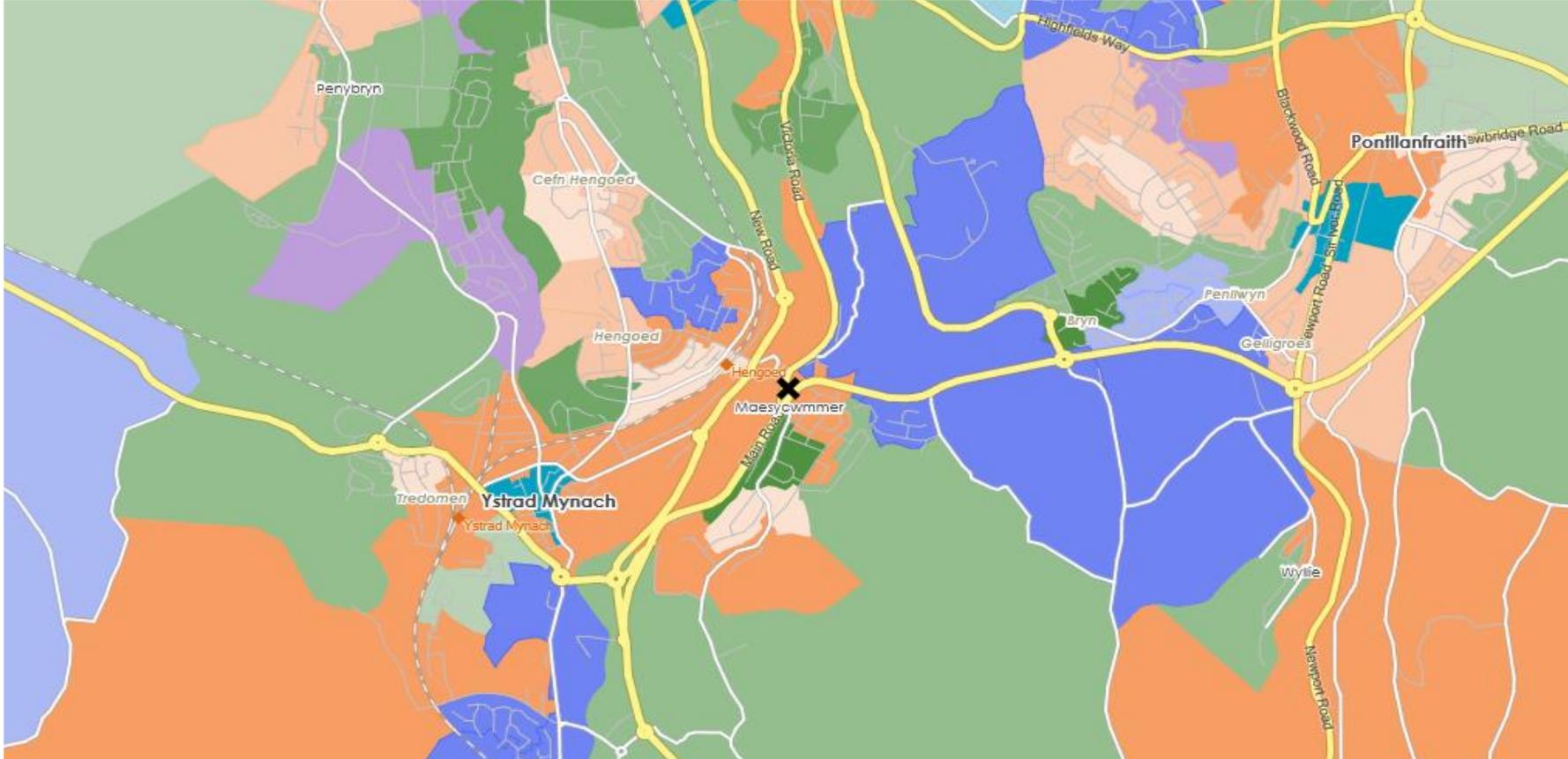
CATEGORY GROUP TYPE **MAP** WHAT IS ACORN?

DOMINANT ACORN GROUP - HOUSEHOLDS

© 2024 CACI Limited and all other applicable third party notices (Acorn) can be found at www.caci.co.uk/copyrightnotices.pdf

Source: OS Open Data 2018

Area: P00041_Angel, Hengoed, CF82 7PH (1 Mile contour)

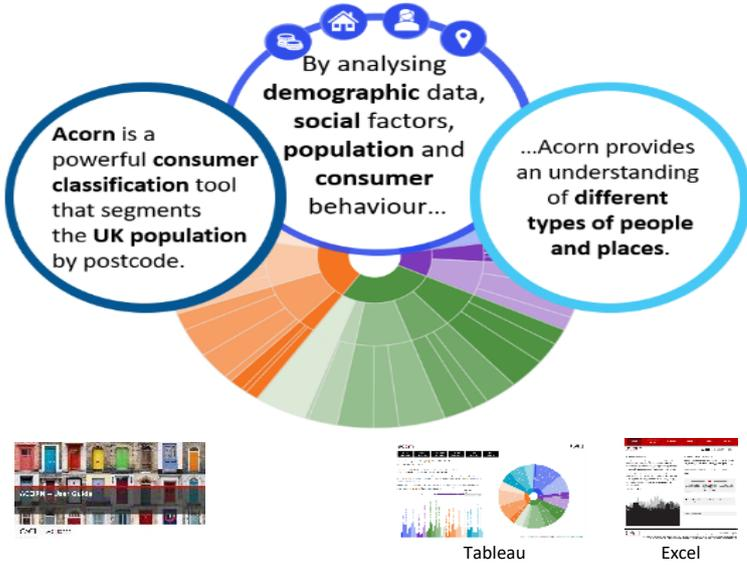


- Dominant Acorn Category
- % Affluent Achievers
- % Rising Prosperity
- % Comfortable Communities
- % Financially Stretched
- % Urban Adversity
- Dominant Acorn Group

- Acorn Groups**
- 1.A Lavish Lifestyles
 - 1.B Executive Wealth
 - 1.C Mature Money
 - 2.D City Sophisticates
 - 2.E Career Climbers
 - 3.F Countryside Communities
 - 3.G Successful Suburbs
 - 3.H Steady Neighbourhoods
 - 3.I Comfortable Seniors
 - 3.J Starting Out
 - 4.K Student Life
 - 4.L Modest Means
 - 4.M Striving Families
 - 4.N Poorer Pensioners
 - 5.O Young Hardship
 - 5.P Struggling Estates
 - 5.Q Difficult Circumstances
 - 6.R Not Private Households
- Area boundary

ACORN - WHAT IS IT?

© 2024 CACI Limited and all other applicable third party notices (Acorn) can be found at www.caci.co.uk/copyrightnotices.pdf



6 CATEGORIES 18 GROUPS 62 TYPES

1. Affluent Achievers	A. Lavish Lifestyles	1-3
	B. Executive Wealth	4-9
	C. Mature Money	10-13
2. Rising Prosperity	D. City Sophisticates	14-17
	E. Career Climbers	18-20
3. Comfortable Communities	F. Countryside Communities	21-23
	G. Successful Suburbs	24-26
	H. Steady Neighbourhoods	27-29
	I. Comfortable Seniors	30-31
	J. Starting Out	32-33
4. Financially Stretched	K. Student Life	34-36
	L. Modest Means	37-40
	M. Striving Families	41-44
	N. Poorer Pensioners	45-48
5. Urban Adversity	O. Young Hardship	49-51
	P. Struggling Estates	52-56
	Q. Difficult Circumstances	57-59
6. Not Private Households	R. Not Private Households	60-62

1 Affluent Achievers

12.1M UK Adults 22.8% of UK

Age range: 55+

Financial situation: Running into debt ↔ Saving a lot

Children at home: 0

House type: Detached

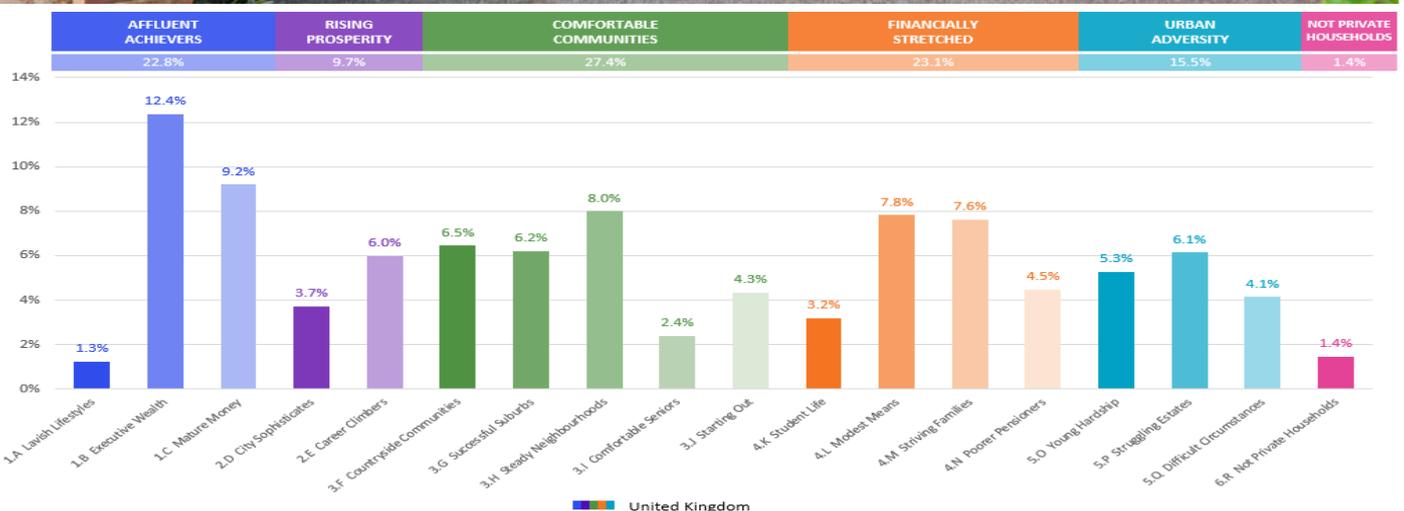
House tenure: Owned outright

Number of beds: 4+

Acorn Groups within Category 1: Affluent Achievers

- A. Lavish Lifestyles: 6%
- B. Executive Wealth: 54%
- C. Mature Money: 40%

These are some of the most financially successful people in the UK. They live in affluent, high status areas of the country. They are healthy, wealthy and confident consumers.



MAP OF AREA

© 2024 CACI Limited and all other applicable third party notices can be found at www.caci.co.uk/copyrightnotices.pdf

Source: OS Open Data 2018

Area: P00041_Angel, Hengoed, CF82 7PH (1 Mile contour)

