

CGA LICENCED PREMISES

© 2024 CACI Limited and all other applicable third party notices (CGA) can be found at www.caci.co.uk/copyrightnotices.pdf

Area: P02741_Strawberry Gardens, Manchester, N
Base: Great Britain

Base: Great Year: 2023

Licence Type	Profile	Per 1000 Pop (Area)	Per 1000 Pop (Base)	Index	0	100	200
Pubs & Full On	17	76.5	81.7	94			
Proprietary Club	1	4.5	7.3	62			
Registered Club	10	45.0	28.2	160			
Restaurant	6	27.0	32.1	84			
Residential	0	0.0	2.7	0			

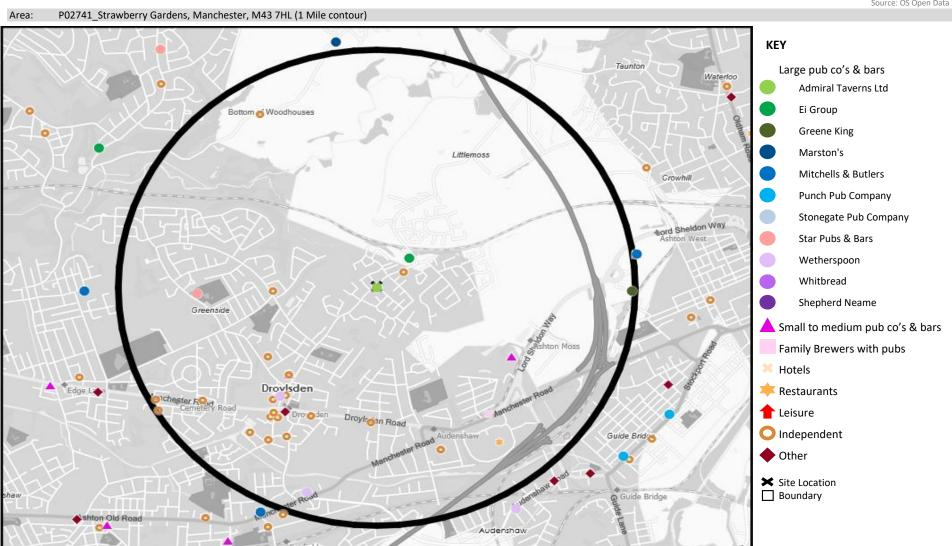
Name	Description	License Type	Owner Name	Postcode
Snipe Inn	Robinsons	Pubs & Full On	Robinsons	M 34 5RP
Droylsden Cricket Club	Independent Free	Registered Club	Independent Free	M 43 7HG
Lazy Toad	Independent Free	Pubs & Full On	Independent Free	M 43 7UB
Fitzroy Social Club	Independent Free	Registered Club	Independent Free	M 43 6DT
Droylsden Working Mens Club	Independent Free	Registered Club	Independent Free	M 43 6UB
Jolly Carter	Independent Free	Pubs & Full On	Independent Free	M 43 6HE
Droylsden Sports & Social Club	Independent Free	Registered Club	Independent Free	M 43 6PF
Beehive	Stonegate Pub Company	Pubs & Full On	Stonegate Pub Company	M 43 7AR
Salisbury Conservative Club	Independent Free	Registered Club	Independent Free	M 43 7BW
Church Hotel	*Other Small Retail Groups	Pubs & Full On	*Other Small Retail Groups	M 43 7BP
Strawberry Gardens	Admiral Taverns Ltd	Pubs & Full On	Admiral Taverns Ltd	M 43 7HL
Railway Hotel	Ei Group	Pubs & Full On	Ei Group	M 43 7LA
Pig On The Wall	Star Pubs & Bars	Pubs & Full On	Star Pubs & Bars	M 43 7RA
Droylsden Catholic Club	Independent Free	Registered Club	Independent Free	M 43 7WW
Brookdale Golf Club	Independent Free	Registered Club	Independent Free	M 35 9WQ
Old Aldwinians Rugby Club	Independent Free	Registered Club	Independent Free	M 34 5SN
Kings Head	Holt	Pubs & Full On	Holt	M 43 7AY
Bush Inn	Daniel Thwaites plc	Pubs & Full On	Daniel Thwaites plc	M 43 7HL
Phoenix Social Club	Independent Free	Registered Club	Independent Free	M 43 7AY
Pearl	Stonegate Pub Company	Restaurant	Stonegate Pub Company	M 34 5PY
Tortuga	Independent Free	Restaurant	Independent Free	M 43 7UD
Pizza Hut	Pizza Hut UK Ltd	Restaurant	Pizza Hut UK Ltd	OL 7 0DN
Ryecroft Hall	Independent Free	Pubs & Full On	Independent Free	M 34 5ZJ
Giovannis	Independent Free	Restaurant	Independent Free	M 43 6DQ
Sheldon Arms	JW Lees	Pubs & Full On	JW Lees	OL 6 7UB
Village	KSL Capital Partners	Pubs & Full On	KSL Capital Partners	OL 7 OLY
El Sapo Perezoso	Independent Free	Restaurant	Independent Free	M 43 6DE
Ash Tree Farm	Greene King	Pubs & Full On	Greene King	OL 7 OLY
Cabaret Club	Independent Free	Proprietary Club	Independent Free	M 43 6EP
Silly Country	Independent Free	Pubs & Full On	Independent Free	M 43 7AR
Jam Works	Independent Free	Pubs & Full On	Independent Free	M 43 7AA
Droylsden Afc	Independent Free	Registered Club	Independent Free	M 43 7AY
One-Adventure	Independent Free	Pubs & Full On	Independent Free	M 43 7AJ
Industry Bar & Pizza	Independent Free	Restaurant	Independent Free	M 43 7AD



MAP OF AREA

© 2024 CACI Limited and all other applicable third party notices (CGA) can be found at www.caci.co.uk/copyrightnotices.pdf

Source: OS Open Data 2018







CATEGORY GROUP TYPE MAP WHAT IS ACORN?

ACORN CATEGORY PROFILE - HOUSEHOLDS

© 2024 CACI Limited and all other applicable third party notices (Acorn) can be found at www.caci.co.uk/copyrightnotices.pd

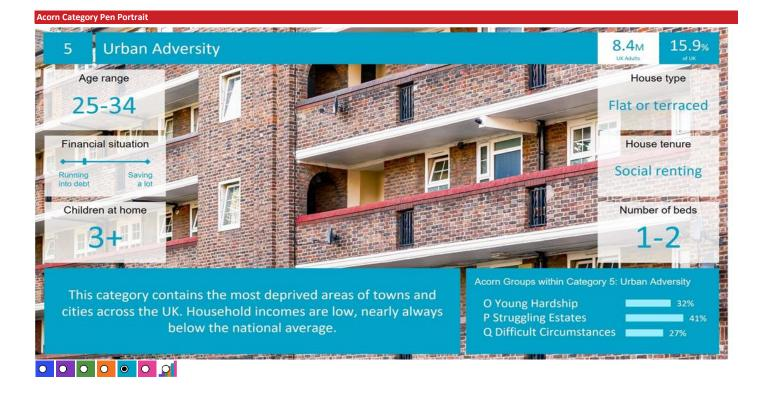
Area: P02741_Strawberry Gardens, Manchester, M43 7HL (1 Mile contour)

Total households

Base: Great Year: 2023

Acorn Cat	egory D	escription	Area Profile	% for Area	% for Base	Index 0	100	200
O	1	Affluent Achievers	791	8.2	22.1	37		
0	2	Rising Prosperity	140	1.5	10.2	14		
0	3	Comfortable Communities	3,640	37.7	26.5	142		
	4	Financially Stretched	3,491	36.2	23.7	153		
(5	Urban Adversity	1,573	16.3	17.2	95		
	6	Not Private Households	8	0.1	0.3	24		
O	Graph	ר						

9,643









CATEGORY GROUP TYPE MAP WHAT IS ACORN?

ACORN GROUP PROFILE - HOUSEHOLDS

© 2024 CACI Limited and all other applicable third party notices (Acorn) can be found at www.caci.co.uk/copyrightnotices.pr

Area: P02741_Strawberry Gardens, Manchester, M43 7HL (1 Mile contour)

Base: Great | Year: 2023

Group Des	cription	Area Profile	% for Area	% for Base	Index 0	100
1. Affluer	nt Achievers					
1.A	Lavish Lifestyles	0	0.0	1.1	0	
1.B	Executive Wealth	382	4.0	11.3	35	
1.C	Mature Money	409	4.2	9.6	44	
2. Rising	Prosperity					
2.D	City Sophisticates	0	0.0	3.8	0	
2.E	Career Climbers	140	1.5	6.4	23	
3. Comfo	rtable Communities					
3.F	Countryside Communities	8	0.1	5.7	1	
3.G	Successful Suburbs	246	2.6	6.0	43	
3.H	Steady Neighbourhoods	2,750	28.5	7.4	385	
3.1	Comfortable Seniors	160	1.7	2.9	58	
3.J	Starting Out	476	4.9	4.6	108	
4. Financi	ally Stretched					
4.K	Student Life	0	0.0	2.5	0	
4.L	Modest Means	2,089	21.7	8.0	271	
4.M	Striving Families	870	9.0	7.4	121	
4.N	Poorer Pensioners	532	5.5	5.8	96	
5. Urban	Adversity					
5.0	Young Hardship	769	8.0	6.3	128	
5.P	Struggling Estates	43	0.4	5.7	8	
5.Q	Difficult Circumstances	761	7.9	5.2	151	
6. Not Pri	vate Households					
6.R	Not Private Households	8	0.1	0.3	24	









CATEGORY GROUP TYPE MAP WHAT IS ACORN?

ACORN TYPE PROFILE - HOUSEHOLDS

P02741_Strawberry Gardens, Manchester, M43 7HL (1 Mile contour)

Base: Great Britain 2023 Year:







Year: 2023							Pofile %
Acorn Type Description			Area Profile	% for Area	% for Base	Index	0 100 20
. Affluent Achievers 1.A Lavish Lifestyles			1				
·	1.A.2	Exclusive enclaves Metropolitan money Large house luxury	0 0 0	0.0 0.0 0.0	0.1 0.1 0.9	0 0 0	
1.B Executive Wealth	1.B.5 1.B.6 1.B.7 1.B.8	Asset rich families Wealthy countryside commuters Financially comfortable families Affluent professionals Prosperous suburban families Well-off edge of towners	1 0 381 0 0	0.0 0.0 4.0 0.0 0.0 0.0	2.6 2.5 2.2 0.9 1.5 1.6	0 0 178 0 0	
1.C Mature Money	1.C.11 1.C.12	Better-off villagers Settled suburbia, older people Retired and empty nesters Upmarket downsizers	0 403 6 0	0.0 4.2 0.1 0.0	3.1 2.8 2.5 1.3	0 148 3 0	
Rising Prosperity 2.D City Sophisticates	2.044	Township of the Control of the Contr		0.0	0.7	0	
	2.D.15 2.D.16	Townhouse cosmopolitans Younger professionals in smaller flats Metropolitan professionals Socialising young renters	0 0 0 0	0.0 0.0 0.0 0.0	0.7 1.5 0.7 1.0	0 0 0 0	
2.E Career Climbers	2.E.19	Career driven young families First time buyers in small, modern homes Mixed metropolitan areas	109 31 0	1.1 0.3 0.0	2.0 3.4 1.0	57 9 0	_
Comfortable Communities 3.F Countryside Communities							
3.G Successful Suburbs	3.F.22	Farms and cottages Older couples and families in rural areas Owner occupiers in small towns and villages	0 0 8	0.0 0.0 0.1	1.5 1.0 3.2	0 0 3	
3.H Steady Neighbourhoods	3.G.25	Comfortably-off families in modern housing Larger family homes, multi-ethnic areas Semi-professional families, owner occupied neighbourhoods	246 0 0	2.6 0.0 0.0	2.7 0.8 2.4	95 0 0	
	3.H.28	Suburban semis, conventional attitudes Owner occupied terraces, average income Established suburbs, older families	2,504 43 203	26.0 0.4 2.1	3.5 1.6 2.3	749 28 90	
3.1 Comfortable Seniors		Older people, neat and tidy neighbourhoods Elderly singles in purpose-built accommodation	160 0	1.7 0.0	2.4 0.5	70 0	
3.J Starting Out		Educated families in terraces, young children Smaller houses and starter homes	165 311	1.7 3.2	2.2 2.4	80 134	
Financially Stretched 4.K Student Life			ı				
4.L Modest Means	4.K.35	Student flats and halls of residence Term-time terraces Educated young people in flats and tenements	0 0 0	0.0 0.0 0.0	0.3 0.2 1.9	0 0 0	
	4.L.38 4.L.39	Low cost flats in suburban areas Semi-skilled workers in traditional neighbourhoods Fading owner occupied terraces High occupancy terraces, culturally diverse family areas	49 1,463 577 0	0.5 15.2 6.0 0.0	1.4 2.6 2.9 1.0	35 577 205 0	
4.M Striving Families	4.M.42 4.M.43	Labouring semi-rural estates Struggling young families in post-war terraces Families in right-to-buy estates Post-war estates, limited means	0 86 348 436	0.0 0.9 3.6 4.5	1.6 1.6 2.0 2.2	0 54 177 208	
4.N Poorer Pensioners	4.N.46 4.N.47	Pensioners in social housing, semis and terraces Elderly people in social rented flats Low income older people in smaller semis Pensioners and singles in social rented flats	0 160 24 348	0.0 1.7 0.2 3.6	0.8 1.0 2.2 1.7	0 161 11 211	
. Urban Adversity 5.0 Young Hardship							_
5.P Struggling Estates	5.0.50	Young families in low cost private flats Struggling younger people in mixed tenure Young people in small, low cost terraces	177 202 390	1.8 2.1 4.0	2.2 1.8 2.3	84 116 179	
	5.P.53 5.P.54 5.P.55	Poorer families, many children, terraced housing Low income terraces Multi-ethnic, purpose-built estates Deprived and ethnically diverse in flats Low income large families in social rented semis	0 0 0 0 0 43	0.0 0.0 0.0 0.0 0.0	1.6 0.8 1.0 0.7 1.6	0 0 0 0 28	
5.Q Difficult Circumstances	5.Q.58	Social rented flats, families and single parents Singles and young families, some receiving benefits Deprived areas and high-rise flats	137 265 359	1.4 2.7 3.7	1.5 1.8 2.0	94 156 189	<u> </u>
Not Private Households 6.R Not Private Households	, , , ,	-		-	-		
	6.R.61	Active communal population Inactive communal population Business areas without resident population	0 8 0	0.0 0.1 0	0.1 0.3 0	0 29 0	
		Total households	9,643				



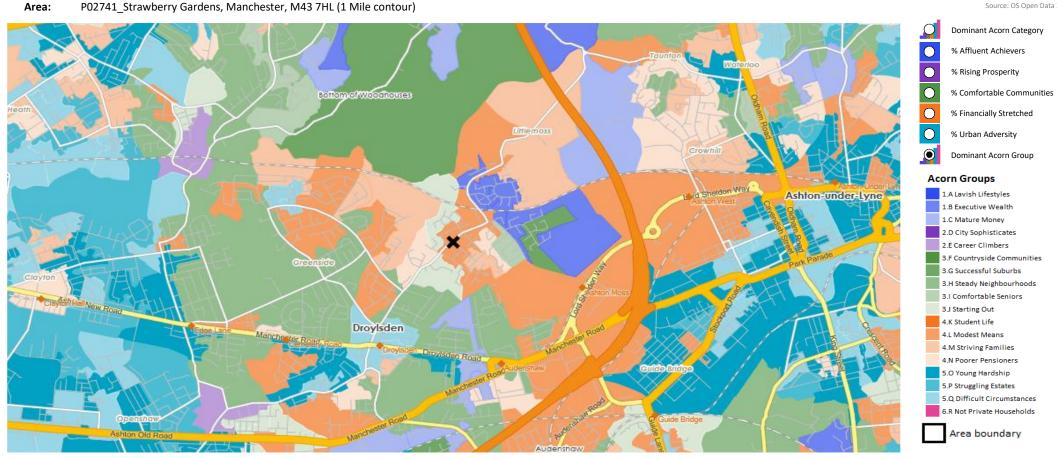


CATEGORY GROUP TYPE MAP WHAT IS ACORN?

DOMINANT ACORN GROUP - HOUSEHOLDS

© 2024 CACI Limited and all other applicable third party notices (Acorn) can be found at www.caci.co.uk/copyrightnotices.pdf

Source: OS Open Data 2018



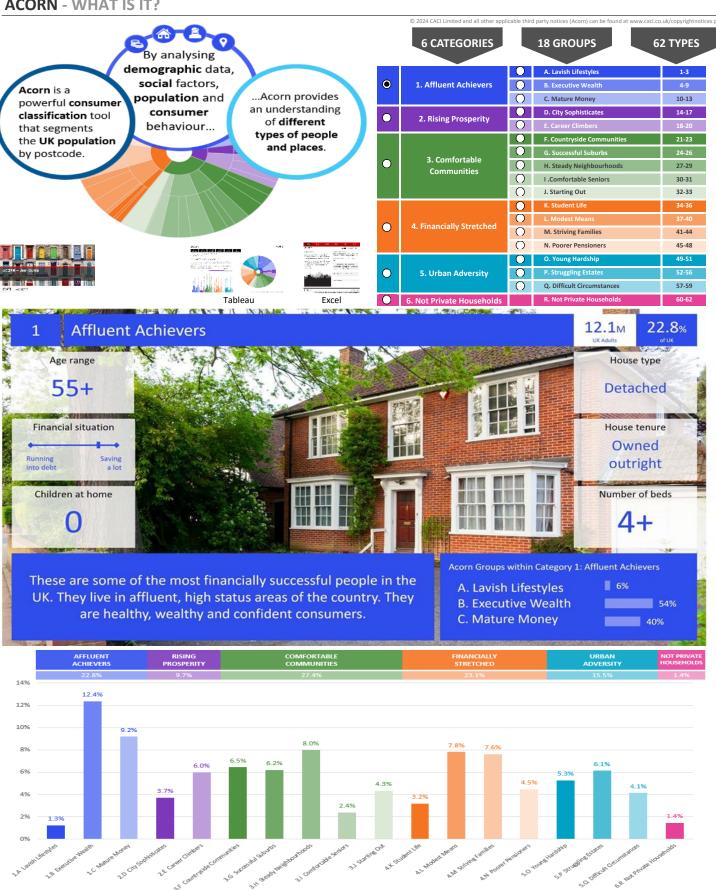






CATEGORY **GROUP** TYPE MAP WHAT IS ACORN?

ACORN - WHAT IS IT?



United Kingdom



MAP OF AREA

© 2024 CACI Limited and all other applicable third party notices can be found at www.caci.co.uk/copyrightnotices.pdf

Source: OS Open Data 2018

Area: P02741_Strawberry Gardens, Manchester, M43 7HL (1 Mile contour) Bottom of Woodhouses ord Sheldon Way Ashton-unde A Hallin New Road Droylsden Droylsden Road Audenshaw