

CGA LICENCED PREMISES

© 2024 CACI Limited and all other applicable third party notices (CGA) can be found at www.caci.co.uk/copyrightnotices.pdf

Area: P04552_Red Lion, Wrexham, LL11 3NB (1 Mi Base: Great Britain

Year: 2023

Licence Type	Profile	Per 1000 Pop (Area)	Per 1000 Pop (Base)	Index	0	100	200
Pubs & Full On	3	50.8	81.7	62			
Proprietary Club	0	0.0	7.3	0			
Registered Club	0	0.0	28.2	0			
Restaurant	1	16.9	32.1	53			
Residential	0	0.0	2.7	0			

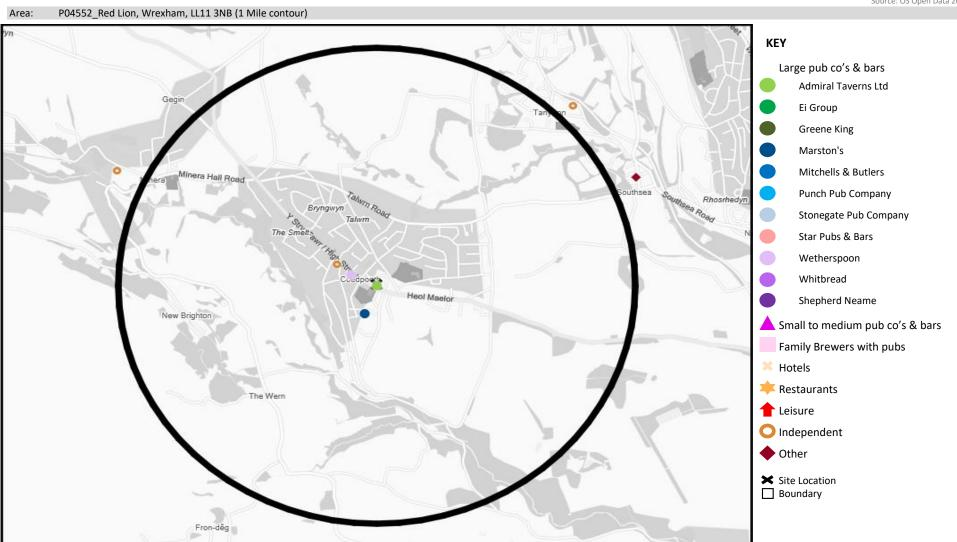
Name	Description	License Type	Owner Name	Postcode
Red Lion	Admiral Taverns Ltd	Pubs & Full On	Admiral Taverns Ltd	LL11 3NB
Golden Lion	Marston's	Pubs & Full On	Marston's	LL11 3RP
Cross Foxes Mirch Massala	Stonegate Pub Company Independent Free	Pubs & Full On Restaurant	Stonegate Pub Company Independent Free	LL11 3RY LL11 3SA



MAP OF AREA

© 2024 CACI Limited and all other applicable third party notices (CGA) can be found at www.caci.co.uk/copyrightnotices.pdf

Source: OS Open Data 2018







CATEGORY GROUP TYPE MAP WHAT IS ACORN?

ACORN CATEGORY PROFILE - HOUSEHOLDS

© 2024 CACI Limited and all other applicable third party notices (Acorn) can be found at www.caci.co.uk/copyrightnotices.pr

Area: P04552_Red Lion, Wrexham, LL11 3NB (1 Mile contour)

Base: Great Year: 2023

Acorn Category Description		Area Profile	% for Area	% for Base	Index 0	100	200	
0	1	Affluent Achievers	165	6.3	22.1	29		
Ō	2	Rising Prosperity	18	0.7	10.2	7		
0	3	Comfortable Communities	1,213	46.7	26.5	176		
(4	Financially Stretched	934	35.9	23.7	152		1
0	5	Urban Adversity	246	9.5	17.2	55		
0	6	Not Private Households	24	0.9	0.3	268		
	Graph	וֹ						









CATEGORY GROUP TYPE MAP WHAT IS ACORN?

ACORN GROUP PROFILE - HOUSEHOLDS


© 2024 CACI Limited and all other applicable third party notices (Acorn) can be found at www.caci.co.uk/copyrightnotices.pdf

Area: P04552_Red Lion, Wrexham, LL11 3NB (1 Mile contour)

Base: Great Britain Year: 2023



Acorn Group Pen Portrait







acorn

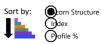
CATEGORY GROUP TYPE MAP WHAT IS ACORN?

ACORN TYPE PROFILE - HOUSEHOLDS

Area: P04552_Red Lion, Wrexham, LL11 3NB (1 Mile contour)

© 2024 CACI Limited and all other applicable third party notices (Acom) can be found at www.caci.co.uk/copyrightnotices.pdf

Base: Great Britain Year: 2023



orn Type Description			Area Profile	% for Area	% for Base	Index	0 100
Affluent Achievers 1.A Lavish Lifestyles							
1.B Executive Wealth	1.A.1 1.A.2 1.A.3	Exclusive enclaves Metropolitan money Large house luxury	0 0 0	0.0 0.0 0.0	0.1 0.1 0.9	0 0 0	
	1.B.4 1.B.5 1.B.6 1.B.7 1.B.8 1.B.9	Asset rich families Wealthy countryside commuters Financially comfortable families Affluent professionals Prosperous suburban families Well-off edge of towners	0 0 63 0 0	0.0 0.0 2.4 0.0 0.0	2.6 2.5 2.2 0.9 1.5 1.6	0 0 109 0 0	
L.C Mature Money	1.C.12	Better-off villagers Settled suburbia, older people Retired and empty nesters Upmarket downsizers	34 0 68 0	1.3 0.0 2.6 0.0	3.1 2.8 2.5 1.3	43 0 106 0	
Rising Prosperity 2.D City Sophisticates			_				
	2.D.15 2.D.16	Townhouse cosmopolitans Younger professionals in smaller flats Metropolitan professionals Socialising young renters	0 0 0 0	0.0 0.0 0.0 0.0	0.7 1.5 0.7 1.0	0 0 0 0	
2.E Career Climbers	2.E.19	Career driven young families First time buyers in small, modern homes Mixed metropolitan areas	18 0 0	0.7 0.0 0.0	2.0 3.4 1.0	35 0 0	
Comfortable Communities B.F Countryside Communities	2 5 21	Forms and cottages	0	0.0	1.5	0	
.G Successful Suburbs	3.F.22 3.F.23	Farms and cottages Older couples and families in rural areas Owner occupiers in small towns and villages	87 676	3.3 26.0	1.0 3.2	333 810	
.H Steady Neighbourhoods		Comfortably-off families in modern housing Larger family homes, multi-ethnic areas Semi-professional families, owner occupied neighbourhoods	224 0 48	8.6 0.0 1.8	2.7 0.8 2.4	319 0 76	
	3.H.28	Suburban semis, conventional attitudes Owner occupied terraces, average income Established suburbs, older families	59 0 44	2.3 0.0 1.7	3.5 1.6 2.3	65 0 72	-
3.I Comfortable Seniors	3.I.30 3.I.31	Older people, neat and tidy neighbourhoods Elderly singles in purpose-built accommodation	73 0	2.8 0.0	2.4 0.5	118 0	
3.J Starting Out	3.J.32 3.J.33	Educated families in terraces, young children Smaller houses and starter homes	0 2	0.0 0.1	2.2 2.4	0	
Financially Stretched J.K Student Life							
I.L Modest Means	4.K.35	Student flats and halls of residence Term-time terraces Educated young people in flats and tenements	0 0 0	0.0 0.0 0.0	0.3 0.2 1.9	0 0 0	
	4.L.37 4.L.38 4.L.39 4.L.40	Low cost flats in suburban areas Semi-skilled workers in traditional neighbourhoods Fading owner occupied terraces High occupancy terraces, culturally diverse family areas	20 298 6 0	0.8 11.5 0.2 0.0	1.4 2.6 2.9 1.0	53 436 8 0	_
M Striving Families	4.M.42 4.M.43	Labouring semi-rural estates Struggling young families in post-war terraces Families in right-to-buy estates Post-war estates, limited means	179 15 101 58	6.9 0.6 3.9 2.2	1.6 1.6 2.0 2.2	432 35 191 103	_
.N Poorer Pensioners	4.N.45 4.N.46 4.N.47	Pensioners in social housing, semis and terraces Elderly people in social rented flats Low income older people in smaller semis Pensioners and singles in social rented flats	11 9 230 7	0.4 0.3 8.8 0.3	0.8 1.0 2.2 1.7	54 34 396 16	
Urban Adversity O Young Hardship	E O 40	Vount families in law cost private flat-	F2	3.0	2.2	01	_
.P Struggling Estates	5.0.50	Young families in low cost private flats Struggling younger people in mixed tenure Young people in small, low cost terraces	52 37 0	2.0 1.4 0.0	2.2 1.8 2.3	91 79 0	
	5.P.53 5.P.54 5.P.55	Poorer families, many children, terraced housing Low income terraces Multi-ethnic, purpose-built estates Deprived and ethnically diverse in flats Low income large families in social rented semis	82 0 0 0 0	3.2 0.0 0.0 0.0 0.0	1.6 0.8 1.0 0.7 1.6	202 0 0 0 0	
.Q Difficult Circumstances Not Private Households	5.Q.58	Social rented flats, families and single parents Singles and young families, some receiving benefits Deprived areas and high-rise flats	0 75 0	0.0 2.9 0.0	1.5 1.8 2.0	0 164 0	_
i.R Not Private Households	6.R.61	Active communal population Inactive communal population Business areas without resident population	0 24 0	0.0 0.9 0	0.1 0.3 0	0 324 0	
	0.11.02	Total households	2,600	3	U	J	





CATEGORY GROUP TYPE MAP WHAT IS ACORN?

DOMINANT ACORN GROUP - HOUSEHOLDS

 $@\ 2024\ CACI\ Limited\ and\ all\ other\ applicable\ third\ party\ notices\ (Acorn)\ can\ be\ found\ at\ www.caci.co.uk/copyright notices.pdf$

P04552_Red Lion, Wrexham, LL11 3NB (1 Mile contour) Source: OS Open Data 2018 Area: Dominant Acorn Category 0 % Affluent Achievers 0 % Rising Prosperity % Comfortable Communities 0 % Financially Stretched 0 % Urban Adversity 0 Dominant Acorn Group **Acorn Groups** New Broughton 1.A Lavish Lifestyles 1.B Executive Wealth 1.C Mature Money 2.D City Sophisticates 2.E Career Climbers 3.F Countryside Communities 3.G Successful Suburbs 3.H Steady Neighbourhoods 3.I Comfortable Seniors 3.J Starting Out 4.K Student Life 4.L Modest Means 4.M Striving Families 4.N Poorer Pensioners 5.0 Young Hardship 5.P Struggling Estates 5.Q Difficult Circumstances 6.R Not Private Households Area boundary

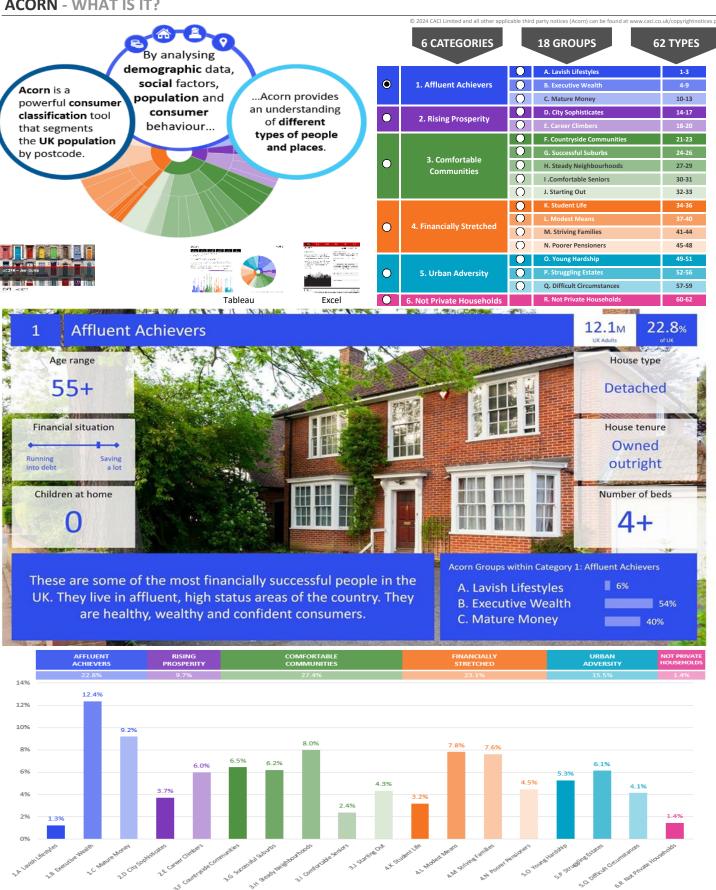






CATEGORY **GROUP** TYPE MAP WHAT IS ACORN?

ACORN - WHAT IS IT?



United Kingdom



MAP OF AREA

© 2024 CACI Limited and all other applicable third party notices can be found at www.caci.co.uk/copyrightnotices.pdf

Source: OS Open Data 2018

