

acorn

© 2021 CACI Limited and all other applicable third party notices (Acorn) can be found at www.caci.co.uk/copyrightnotices.pd

	CATEGORY	GROUP	Түре	МАР	WHAT IS ACORN?
--	----------	-------	------	-----	----------------

ACORN CATEGORY PROFILE - HOUSEHOLDS

Area: ATLT_Railway InnWR9 9AY (15 min contour)

- Base: Great Britain
- Year: 2021

Acorn Cat	egory D	escription	Area Profile	% for Area	% for Base	Index 0	100	200
٥	1	Affluent Achievers	10,667	42.7	22.0	194		
	2	Rising Prosperity	1,308	5.2	10.1	52		
0	3	Comfortable Communities	5,108	20.4	26.2	78		
0	4	Financially Stretched	5,444	21.8	23.7	92		
Ō	5	Urban Adversity	2,377	9.5	17.6	54		
0	6	Not Private Households	103	0.4	0.3	124		
O	Grapl	7						

25,007

Total households









acorn

© 2021 CACI Limited and all other applicable third party notices (Acorn) can be found at www.caci.co.uk/copyrightnotices.pdf

CATEGORY GROUP TYPE MAP WHAT IS ACORN?
--

ACORN GROUP PROFILE - HOUSEHOLDS

Area: ATLT_Railway InnWR9 9AY (15 min contour)

Base: Great Britain

Year: 2021

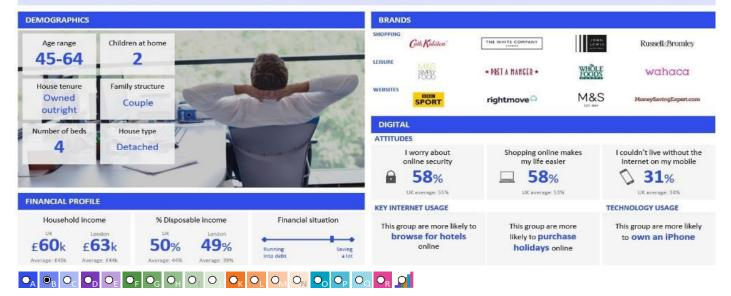
Group Des	scription	Area Profile	% for Area	% for Base	Index 0	100	20
1. Afflue	nt Achievers						
1.A	Lavish Lifestyles	65	0.3	1.1	23		
1.B	Executive Wealth	7,263	29.0	11.2	259		
1.C	Mature Money	3,339	13.4	9.6	139		
2. Rising	Prosperity						
2.D	City Sophisticates	0	0.0	4.0	0		
2.E	Career Climbers	1,308	5.2	6.2	85		
3. Comfo	rtable Communities						
3.F	Countryside Communities	1,308	5.2	5.7	91		
3.G	Successful Suburbs	1,589	6.4	5.9	108		
3.H	Steady Neighbourhoods	819	3.3	7.4	45		
3.1	Comfortable Seniors	528	2.1	2.9	73		
3.J	Starting Out	864	3.5	4.3	79		
I. Financ	ially Stretched						
4.K	Student Life	0	0.0	2.4	0		
4.L	Modest Means	823	3.3	7.9	42		
4.M	Striving Families	2,603	10.4	7.5	138		
4.N	Poorer Pensioners	2,018	8.1	5.9	137		
5. Urban	Adversity						
5.0	Young Hardship	460	1.8	6.1	30		
5.P	Struggling Estates	800	3.2	6.1	52		
5.Q	Difficult Circumstances	1,117	4.5	5.3	84		
6. Not Pr	ivate Households						
6.R	Not Private Households	103	0.4	0.3	124		
Total h	ouseholds	25,007					

Acorn Group Pen Portrait

1

B Executive Wealth

High income people, successfully combining jobs and families. These are wealthy families living in larger detached or semi-detached properties either in the suburbs, the edge of towns or in semi-rural locations.



12.3%

6.5м



acorn

CATEGORY		GROUP	ТҮРЕ		МАР			WHAT IS ACORN?
ACORN TYPE PRO	FILE	- HOUSEHOLDS						
Area:ATLT_Railway InnWR9Base:Great BritainYear:2021	9AY (15 ı	min contour)		© 2021 CACI Limited	nd all other applicable	third party notice	s (Acorn) can b	e found at www.caci.co.uk/copyrightnotices.pdf Sort by: Uddex Dofne %
Acorn Type Description				Area Profile	% for Area	% for Base	Index	0 100 200
1. Affluent Achievers 1.A Lavish Lifestyles								
1.B Executive Wealth	1.A.1 1.A.2 1.A.3	Exclusive enclaves Metropolitan money Large house luxury		0 0 65	0.0 0.0 0.3	0.1 0.2 0.9	0 0 30	-
	1.B.4 1.B.5 1.B.6 1.B.7 1.B.8 1.B.9	Asset rich families Wealthy countryside commuters Financially comfortable families Affluent professionals Prosperous suburban families Well-off edge of towners		1,912 2,212 1,178 0 33 1,928	7.6 8.8 4.7 0.0 0.1 7.7	2.6 2.4 2.2 0.9 1.5 1.6	293 367 214 0 9 477	-==
1.C Mature Money	1.C.10 1.C.11 1.C.12	Better-off villagers Settled suburbia, older people		2,033 589 508 209	8.1 2.4 2.0 0.8	3.0 2.9 2.5 1.3	272 82 82 64	
2. Rising Prosperity 2.D City Sophisticates	2 D 14	Townhouse cosmopolitans		0	0.0	0.7	0	
2.E Career Climbers	2.D.15 2.D.16	Younger professionals in smaller	flats	0 0 0	0.0 0.0 0.0	1.5 0.8 1.0	0 0 0	
		Career driven young families First time buyers in small, moder Mixed metropolitan areas	n homes	1,107 201 0	4.4 0.8 0.0	1.9 3.3 1.0	235 25 0	
3. Comfortable Communities 3.F Countryside Communities	2 5 21	Farms and cottages		326	1.3	1.5	87	
3.G Successful Suburbs	3.F.22 3.F.23	Older couples and families in rura Owner occupiers in small towns a	and villages	192 790	0.8 3.2	1.1 3.2	72 100	-
3.H Steady Neighbourhoods	3.G.25	Comfortably-off families in mode Larger family homes, multi-ethnio Semi-professional families, owne	c areas	1,009 0 580	4.0 0.0 2.3	2.6 0.8 2.4	153 0 96	
3.1 Comfortable Seniors	3.H.28	Suburban semis, conventional at Owner occupied terraces, averag Established suburbs, older familie	je income	416 0 403	1.7 0.0 1.6	3.4 1.6 2.3	48 0 69	
3.J Starting Out	3.I.30 3.I.31 3.J.32	Older people, neat and tidy neigh Elderly singles in purpose-built ac Educated families in terraces, you	commodation	312 216 157	1.2 0.9 0.6	2.4 0.5 2.1	52 176 30	
4. Financially Stretched		Smaller houses and starter home		707	2.8	2.3	126	_
4.K Student Life	4.K.35	Student flats and halls of residen Term-time terraces Educated young people in flats ai		0 0 0	0.0 0.0 0.0	0.4 0.3 1.7	0 0 0	
4.L Modest Means		Low cost flats in suburban areas Semi-skilled workers in traditiona Fading owner occupied terraces	-	266 424 133	1.1 1.7 0.5	1.4 2.6 2.9	76 65 18	
4.M Striving Families	4.M.41 4.M.42 4.M.43	High occupancy terraces, cultura Labouring semi-rural estates Struggling young families in post- Families in right-to-buy estates		0 1,030 500 621	0.0 4.1 2.0 2.5	1.0 1.6 1.7 2.1	0 258 119 120	_
4.N Poorer Pensioners	4.M.44 4.N.45 4.N.46	Post-war estates, limited means Pensioners in social housing, sem Elderly people in social rented fla	ts	452 196 381	1.8 0.8 1.5	2.2 0.8 1.1	82 100 140	1
5. Urban Adversity		Low income older people in smal Pensioners and singles in social re		737 704	2.9 2.8	2.3 1.8	130 159	
5.0 Young Hardship	5.0.50	Young families in low cost private Struggling younger people in mix Young people in small, low cost t	ed tenure	322 138 0	1.3 0.6 0.0	2.1 1.7 2.3	60 32 0	_
5.P Struggling Estates	5.P.52 5.P.53 5.P.54 5.P.55	Poorer families, many children, to Low income terraces Multi-ethnic, purpose-built estat Deprived and ethnically diverse in	erraced housing es n flats	622 0 0 0	2.5 0.0 0.0 0.0	1.6 0.9 1.2 0.8	153 0 0 0	=
5.Q Difficult Circumstances	5.Q.57 5.Q.58	Low income large families in soci Social rented flats, families and s Singles and young families, some Deprived areas and high-rise flats	ingle parents receiving benefits	178 505 570 42	0.7 2.0 2.3 0.2	1.6 1.5 1.8 2.0	43 133 127 8	
6. Not Private Households 6.R Not Private Households	6.R.60 6.R.61	Active communal population Inactive communal population		27 76	0.1 0.3	0.1 0.3	186 110	
	6.R.62	Business areas without resident p	population	0 25,007	0	0	0	



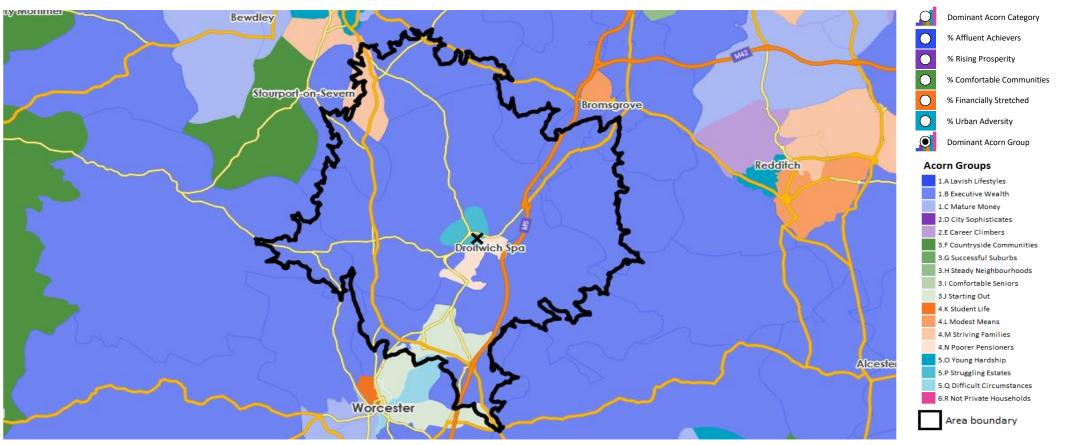


DOMINANT ACORN GROUP - HOUSEHOLDS

Area: ATLT_Railway InnWR9 9AY (15 min contour)

© 2021 CACI Limited and all other applicable third party notices (Acorn) can be found at www.caci.co.uk/copyrightnotices.pdf

Source: OS Open Data 2018

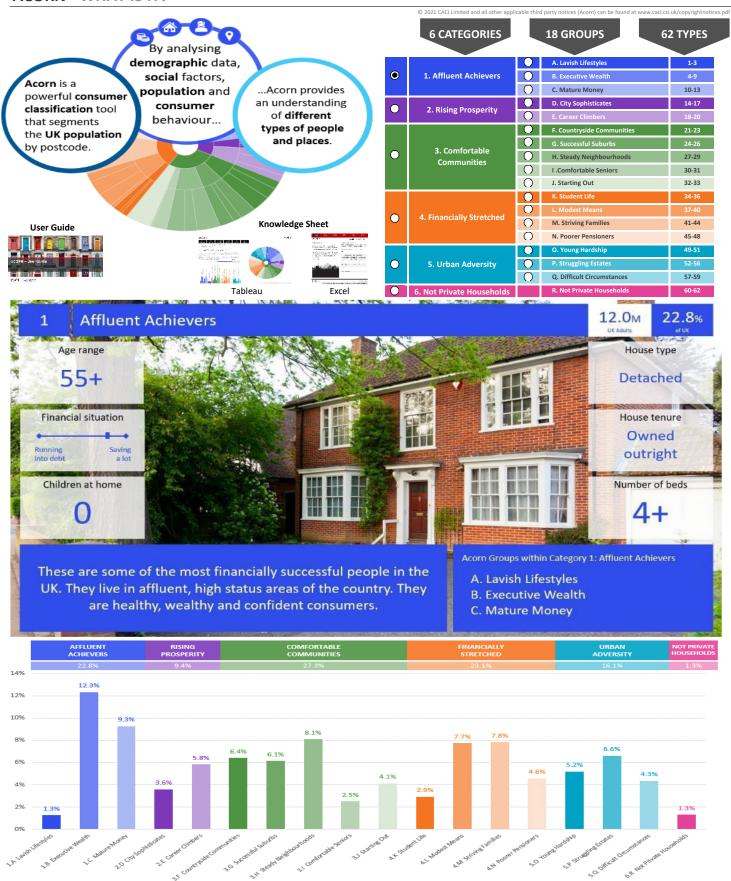


CACI

acorn

CATEGORY GROUP IYPE MAP WHAT IS ACORN?	CATEGORY	GROUP	ТҮРЕ	МАР	WHAT IS ACORN?
--	----------	-------	------	-----	----------------

ACORN - WHAT IS IT?



Powered by InSite

Page 5 of 8 11/12/2021

United Kingdom

CGA LICENCED PREMISES

© 2021 CACI Limited and all other applicable third party notices (CGA) can be found at www.caci.co.uk/copyrightnotices.pdf

Area:	ATLT_Railway InnWR9 9AY (15 min contour)
Base:	Great Britain
	2024

Year: 2021

Licence Type	Profile	Per 1000 Pop (Area)	Per 1000 Pop (Base)	Index	0	100	200
Pubs & Full On	68	114.8	84.9	135			
Proprietary Club	6	10.1	8.1	124			
Registered Club	22	37.1	29.9	124			
Restaurant	10	16.9	34.6	49			
Residential	0	0.0	3.5	0			

Name	Description	License Type	Owner Name	Postcode
Golden Lion	Marston's	Pubs & Full On	Marston's	B 60 3PB
Navigation Inn	Punch Pub Company	Pubs & Full On	Punch Pub Company	B 60 4LB
Queens Head Inn	Lovely Pubs Group	Pubs & Full On	Lovely Pubs Group	B 60 3AU
Garrington Sprvs Association	Independent Free	Registered Club	Independent Free	B 60 3EA
Stoke Works Recreation Club	Independent Free	Registered Club	Independent Free	B 60 4AL
Bowling Green	Marston's	Pubs & Full On	Marston's	B 60 4BH
Jinney Ring Craft Centre	Independent Free	Restaurant	Independent Free	B 60 4BU
Vernon Hanbury	Unknown	Pubs & Full On	Unknown	B 60 4DB
Ewe & Lamb	Stonegate Pub Company	Pubs & Full On	Stonegate Pub Company	B 60 4DN
Boat & Railway	Marston's	Pubs & Full On	Marston's	B 60 4EQ
Hanbury Turn	Punch Pub Company	Pubs & Full On	Punch Pub Company	B 60 4LU
Swan Inn	Milton Pubs and Taverns	Pubs & Full On	Milton Pubs and Taverns	B 61 7ET
Court Leet	Greene King	Pubs & Full On	Greene King	B 61 7AY
Grafton Manor Hotel	Independent Free	Pubs & Full On	Independent Free	B 61 7HA
White Hart	Star Pubs & Bars	Pubs & Full On	Star Pubs & Bars	DY11 7TD
Granary Hotel & Restaurant	Independent Free	Pubs & Full On	Independent Free	DY10 4BS
Hare And Hounds	Ei Group	Pubs & Full On	Ei Group	DY10 4BU
Plough Inn	Batham	Pubs & Full On	Batham	DY10 4DL
Brockencote Hall	Eden Hotel Collection	Pubs & Full On	Eden Hotel Collection	DY10 4PY
Chaddesley Corbett Sports Club	Independent Free	Registered Club	Independent Free	DY10 4RE
Mare & Colt	Greene King	Pubs & Full On	Greene King	DY11 7RF
Mitre Oak	Marston's	Pubs & Full On	Marston's	DY13 9SG
Spice Fusion	Independent Free	Pubs & Full On	Independent Free	DY13 9SW
Old Leaking Well	Stonegate Pub Company	Pubs & Full On	Stonegate Pub Company	DY13 9SW
Wagon Wheel	Independent Free	Pubs & Full On	Independent Free	WR 2 6LU
White Hart	Punch Pub Company	Pubs & Full On	Punch Pub Company	WR 3 8RP
New Inn	Marston's	Pubs & Full On	Marston's	WR 3 7DH
Mug House	Marston's	Pubs & Full On	Marston's	WR 3 7RN
Ravenmeadow Golf Club	Independent Free	Registered Club	Independent Free	WR 3 85A
Bull Inn	Admiral Taverns Ltd	Pubs & Full On	Admiral Taverns Ltd	WR 3 8RS
West Mercia Police Club	Independent Free	Registered Club	Independent Free	WR 3 8SP
Pear Tree Inn & Country Hotel	Independent Free	Pubs & Full On	Independent Free	WR 3 8SY
Swan	Marston's	Pubs & Full On	Marston's	WR 3 8TE WR 4 0AA
Worcester Rugby Union Football Club Barn Owl	Independent Free Marston's	Proprietary Club Pubs & Full On	Independent Free Marston's	WR 4 9UP
Holt Fleet Inn		Pubs & Full On Pubs & Full On		WR 6 6NL
Wharf Inn	Independent Free *Other Small Retail Groups	Pubs & Full On Pubs & Full On	Independent Free *Other Small Retail Groups	WR 6 6NN
Holt Fleet Ladies Social Club	Independent Free	Registered Club	Independent Free	WR 6 6NW
Red Lion	Stonegate Pub Company	Pubs & Full On	Stonegate Pub Company	WR 6 6LX
Lenchford Meadow Caravan Park	Independent Free	Proprietary Club	Independent Free	WR 6 6TB
Castle Hotel	Greene King	Pubs & Full On	Greene King	WR 9 8AQ
Star & Garter	Punch Pub Company	Pubs & Full On	Punch Pub Company	WR 9 8EJ
Hadley Bowling Green Inn	Wadworth & Co Limited	Pubs & Full On	Wadworth & Co Limited	WR 9 OAR
Droitwich Golf & Country Club	Independent Free	Proprietary Club	Independent Free	WR 9 0BQ
Robin Hood	Mitchells & Butlers	Pubs & Full On	Mitchells & Butlers	WR 9 OBS
Garden Room Restaurant	Independent Free	Restaurant	Independent Free	WR 9 0DG
Cross Keys Inn	Stonegate Pub Company	Pubs & Full On	Stonegate Pub Company	WR 9 ODS
Ombersley Cricket Club	Independent Free	Registered Club	Independent Free	WR 9 OET
Kings Arms	Marston's	Pubs & Full On	Marston's	WR 9 0EW
Crown & Sandys Arms	Independent Free	Pubs & Full On	Independent Free	WR 9 0EW
Venture In	Independent Free	Restaurant	Independent Free	WR 9 0EW
China City	Independent Free	Restaurant	Independent Free	WR 9 OJJ
Fruiterers Arms	Independent Free	Pubs & Full On	Independent Free	WR 9 0JW
~	-		•	

Powered by InSite www.caci.co.uk

CGA LICENCED PREMISES

© 2021 CACI Limited and all other applicable third party notices (CGA) can be found at www.caci.co.uk/copyrightnotices.pdf

Area:	ATLT_Railway InnWR9 9AY (15 min contour)
Base:	Great Britain
Year:	2021

Licence Type	Profile	Per 1000 Pop (Area)	Per 1000 Pop (Base)	Index	0	100	200
Pubs & Full On	68	114.8	84.9	135			
Proprietary Club	6	10.1	8.1	124			
Registered Club	22	37.1	29.9	124			
Restaurant	10	16.9	34.6	49			
Residential	0	0.0	3.5	0			

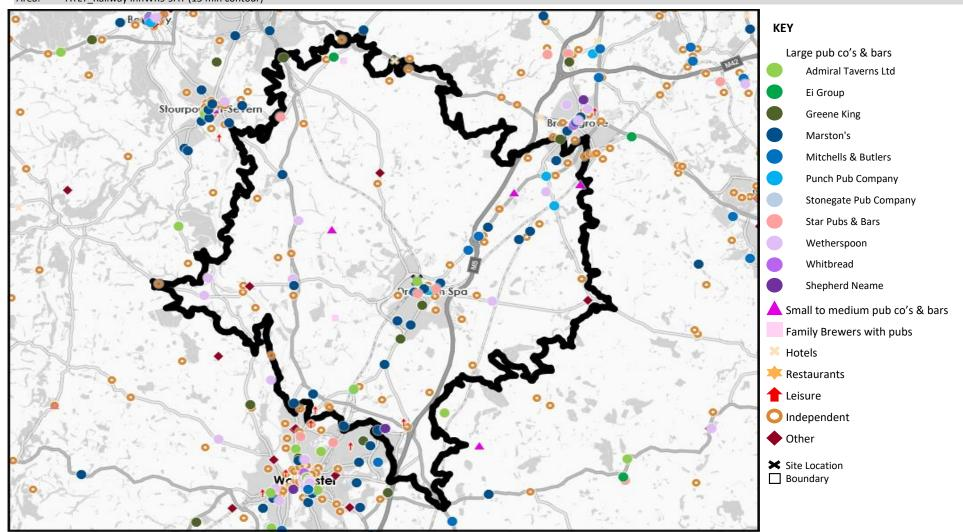
Name	Description	License Type	Owner Name	Postcode
Chequers	*Other Small Retail Groups	Pubs & Full On	*Other Small Retail Groups	WR 9 OPJ
Entouraj	Independent Free	Restaurant	Independent Free	WR 9 OPW
Honeybee	King Henry's Taverns	Pubs & Full On	King Henry's Taverns	WR 9 0QB
Eagle & Sun	Stonegate Pub Company	Pubs & Full On	Stonegate Pub Company	WR 9 7DX
Copcut Elm	Greene King	Pubs & Full On	Greene King	WR 9 7JA
Fir Tree	Independent Free	Pubs & Full On	Independent Free	WR 9 7JX
Crown	Marston's	Pubs & Full On	Marston's	WR 9 7PF
Wychbold Sports & Social Club	Independent Free	Registered Club	Independent Free	WR 9 7PN
Droitwich Spa Bowling Club	Independent Free	Registered Club	Independent Free	WR 9 8AA
Ombersley Golf Club	Independent Free	Registered Club	Independent Free	WR 9 OLE
Red Lion	Marston's	Pubs & Full On	Marston's	WR 9 8AT
Droitwich Theatre & Cinema	Independent Free	Pubs & Full On	Independent Free	WR 9 8ED
Hop Pole Inn	Independent Free	Pubs & Full On	Independent Free	WR 9 8ED
Vines Park Bowling Club	Independent Free	Registered Club	Independent Free	WR 9 8LB
Droitwich Working Mens Club	Independent Free	Registered Club	Independent Free	WR 9 8EG
Talbot	Craddocks Brewery	Pubs & Full On	Craddocks Brewery	WR 9 8EJ
Old Cock Inn	Marston's	Pubs & Full On	Marston's	WR 9 8EQ
Galleria At Bullocks	Independent Free	Restaurant	Independent Free	WR 9 8ES
Riflemans Arms	Marston's	Pubs & Full On	Marston's	WR 9 8JD
Gardeners Arms	Independent Free	Pubs & Full On	Independent Free	WR 9 8LU
Freemasons Arms	Marston's	Pubs & Full On	Marston's	WR 9 8LL
Barley Mow	Star Pubs & Bars	Pubs & Full On	Star Pubs & Bars	WR 9 8PL
Droitwich Rugby Club	Independent Free	Registered Club	Independent Free	WR 9 7DU
Westcroft Arms	Star Pubs & Bars	Pubs & Full On	Star Pubs & Bars	WR 9 8QZ
Lotus House	Independent Free	Restaurant	Independent Free	WR 9 8QX
Pillar Of Salt	Marston's	Pubs & Full On	Marston's	WR 9 8UA
Railway Inn	Admiral Taverns Ltd	Pubs & Full On	Admiral Taverns Ltd	WR 9 9AY
Fernhill Heath War Memorial Hall	Independent Free	Registered Club	Independent Free	WR 3 8RJ
Fox Inn	Independent Free	Pubs & Full On	Independent Free	DY10 4QN
Little Witley Village Hall	Independent Free	Registered Club	Independent Free	WR 6 6LL
Droitwich Cricket Club	Independent Free	Registered Club	Independent Free	WR 9 8AA
Droitwich Fire Station	Independent Free	Registered Club	Independent Free	WR 9 8EQ
Lenchford Hotel	Stonegate Pub Company	Pubs & Full On	Stonegate Pub Company	WR 6 6TB
Three Pears	Whitbread	Pubs & Full On	Whitbread	WR 4 9FA
Blackpole	Marston's	Pubs & Full On	Marston's	WR 3 8SQ
Dilshad Indian Takeaway	Independent Free	Restaurant	Independent Free	WR 9 8EP
Spice Fusion	Independent Free	Restaurant	Independent Free	WR 9 8DY
Express By Holiday Inn	Atlas Hotels	Pubs & Full On	Atlas Hotels	WR 9 7PA
Droitwich Sports And Leisure Centre	Independent Free	Proprietary Club	Independent Free	WR 9 ORZ
Wych Way Inn	Mitchells & Butlers	Pubs & Full On	Mitchells & Butlers	WR 9 7PA
Indoor Bowls	Independent Free	Registered Club	Independent Free	B 60 3PT
Gaudet Luce Golf Club	Independent Free	Registered Club	Independent Free	WR 9 7DP
Red House Barn	Independent Free	Pubs & Full On	Independent Free	B 60 4BG
Avoncroft Musuem	Independent Free	Pubs & Full On	Independent Free	B 60 4JR
Droitwich Spa Lawn Tennis Club	Independent Free	Registered Club	Independent Free	WR 9 7AN
Worcester Garden Centre	Wyevale Garden Centres	Restaurant	Wyevale Garden Centres	WR 3 7SW
Tap House	Independent Free	Pubs & Full On	Independent Free	DY11 7YJ
David Lloyd Leisure	David Lloyd Leisure Ltd	Proprietary Club	David Lloyd Leisure Ltd	WR 3 8ZE
Holt Castle	Independent Free	Pubs & Full On	Independent Free	WR 6 6NJ
Liberty Leisure	Independent Free	Proprietary Club	Independent Free	WR 9 7TB
Droitwich Spa Hockey Club	Independent Free	Registered Club	Independent Free	WR 9 ORZ
Bcm Hanbury	Independent Free	Pubs & Full On	Independent Free	B 60 4BU
Worcester Rugby Football Club	Independent Free	Registered Club	Independent Free	WR 3 8TR

Powered by InSite www.caci.co.uk



MAP OF AREA

© 2021 CACI Limited and all other applicable third party notices (CGA) can be found at www.caci.co.uk/copyrightnotices.pdf Source: OS Open Data 2018



Area: ATLT_Railway InnWR9 9AY (15 min contour)

