



CATEGORY **GROUP** TYPE MAP WHAT IS ACORN?

ACORN CATEGORY PROFILE - HOUSEHOLDS

© 2021 CACI Limited and all other applicable third party notices (Acorn) can be found at www.caci.co.uk/copyrightnotices.pdf

ATLT_PloughIP29 4BE (15 min contour) Area: **Great Britain**

Base: 2021 Year:

Acorn Category Description			Area Profile	% for Area	% for Base	Index 0	100	200
O	1	Affluent Achievers	3,428	38.4	22.0	175		
	2	Rising Prosperity	58	0.6	10.1	6		
(3	Comfortable Communities	3,837	43.0	26.2	164		
()	4	Financially Stretched	1,338	15.0	23.7	63		
()	5	Urban Adversity	230	2.6	17.6	15		
0	6	Not Private Households	38	0.4	0.3	128		
O	Graph	•						









CATEGORY GROUP TYPE MAP WHAT IS ACORN?

ACORN GROUP PROFILE - HOUSEHOLDS

© 2021 CACI Limited and all other applicable third party notices (Acorn) can be found at www.caci.co.uk/copyrightnotices.pdf

Area: ATLT_PloughIP29 4BE (15 min contour)

Base: Great Britain

Base: Great | Year: 2021



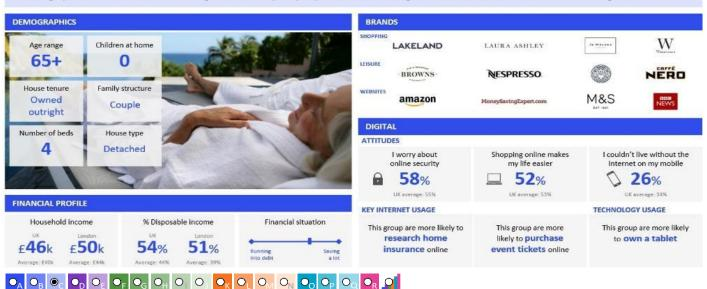
Acorn Group Pen Portrait

Mature Money

4.9_M



Older, affluent people with the money and time to enjoy life. These people tend to be older empty nesters and retired couples. Many live in rural towns and villages, others live in the suburbs of larger towns. They are prosperous and live in larger detached or semi-detached houses or bungalows.







acorn


CATEGORY GROUP TYPE MAP WHAT IS ACORN?

ACORN TYPE PROFILE - HOUSEHOLDS

Area: ATLT_PloughIP29 4BE (15 min contour)

© 2021 CACI Limited and all other applicable third party notices (Acorn) can be found at www.caci.co.uk/copyrightnotices.pdf

Base: Great Britain
Year: 2021



orn Type Description			Area Profile	% for Area	% for Base	Index	0 100
Affluent Achievers							
1.A Lavish Lifestyles	1.A.1 1.A.2 1.A.3	Exclusive enclaves Metropolitan money Large house luxury	0 0 0	0.0 0.0 0.0	0.1 0.2 0.9	0 0 0	
L.B Executive Wealth	1.B.4 1.B.5 1.B.6 1.B.7 1.B.8 1.B.9	Asset rich families Wealthy countryside commuters Financially comfortable families Affluent professionals Prosperous suburban families Well-off edge of towners	542 721 35 0 15 42	6.1 8.1 0.4 0.0 0.2 0.5	2.6 2.4 2.2 0.9 1.5 1.6	232 335 18 0 11 29	=
L.C Mature Money	1.C.10 1.C.11 1.C.12	Better-off villagers Settled suburbia, older people	1,058 102 773 140	11.8 1.1 8.7 1.6	3.0 2.9 2.5 1.3	397 40 349 120	_
Rising Prosperity D City Sophisticates							
2.E Career Climbers	2.D.15 2.D.16	Townhouse cosmopolitans Younger professionals in smaller flats Metropolitan professionals Socialising young renters	0 0 0 0	0.0 0.0 0.0 0.0	0.7 1.5 0.8 1.0	0 0 0	
		Career driven young families First time buyers in small, modern homes Mixed metropolitan areas	32 26 0	0.4 0.3 0.0	1.9 3.3 1.0	19 9 0	
Comfortable Communities 3.F Countryside Communities							
S.G Successful Suburbs	3.F.21 3.F.22 3.F.23	Farms and cottages Older couples and families in rural areas Owner occupiers in small towns and villages	344 549 938	3.9 6.1 10.5	1.5 1.1 3.2	257 577 331	
	3.G.25	Comfortably-off families in modern housing Larger family homes, multi-ethnic areas Semi-professional families, owner occupied neighbourhoods	116 0 373	1.3 0.0 4.2	2.6 0.8 2.4	49 0 172	
.H Steady Neighbourhoods	3.H.27 3.H.28 3.H.29	Suburban semis, conventional attitudes Owner occupied terraces, average income Established suburbs, older families	412 0 217	4.6 0.0 2.4	3.4 1.6 2.3	134 0 104	
3.I Comfortable Seniors 3.J Starting Out	3.I.30 3.I.31	Older people, neat and tidy neighbourhoods Elderly singles in purpose-built accommodation	538 10	6.0 0.1	2.4 0.5	250 23	
	3.J.32 3.J.33	Educated families in terraces, young children Smaller houses and starter homes	228 112	2.6 1.3	2.1 2.3	122 56	
Financially Stretched I.K Student Life							
1.L Modest Means	4.K.35	Student flats and halls of residence Term-time terraces Educated young people in flats and tenements	0 0 0	0.0 0.0 0.0	0.4 0.3 1.7	0 0 0	
	4.L.37 4.L.38 4.L.39 4.L.40	Low cost flats in suburban areas Semi-skilled workers in traditional neighbourhoods Fading owner occupied terraces High occupancy terraces, culturally diverse family areas	57 444 76 0	0.6 5.0 0.9 0.0	1.4 2.6 2.9 1.0	45 189 30 0	=
M Striving Families	4.M.42 4.M.43	Labouring semi-rural estates Struggling young families in post-war terraces Families in right-to-buy estates Post-war estates, limited means	139 152 0 168	1.6 1.7 0.0 1.9	1.6 1.7 2.1 2.2	98 102 0 86	
.N Poorer Pensioners	4.N.45 4.N.46 4.N.47	Pensioners in social housing, semis and terraces Elderly people in social rented flats Low income older people in smaller semis Pensioners and singles in social rented flats	27 0 180 95	0.3 0.0 2.0 1.1	0.8 1.1 2.3 1.8	39 0 89 60	
Urban Adversity O Young Hardship							
	5.0.50	Young families in low cost private flats Struggling younger people in mixed tenure Young people in small, low cost terraces	43 85 0	0.5 1.0 0.0	2.1 1.7 2.3	22 55 0	
.P Struggling Estates	5.P.53 5.P.54 5.P.55	Poorer families, many children, terraced housing Low income terraces Multi-ethnic, purpose-built estates Deprived and ethnically diverse in flats Low income large families in social rented semis	22 0 0 0 18	0.2 0.0 0.0 0.0 0.2	1.6 0.9 1.2 0.8 1.6	15 0 0 0 12	
.Q Difficult Circumstances	5.Q.57 5.Q.58	Social rented flats, families and single parents Singles and young families, some receiving benefits Deprived areas and high-rise flats	0 56 6	0.0 0.6 0.1	1.5 1.8 2.0	0 35 3	
Not Private Households 5.R Not Private Households					-	-	
on Not Fivate nouseholds	6.R.61	Active communal population Inactive communal population Business areas without resident population	0 38 0	0.0 0.4 0	0.1 0.3 0	0 155 0	_
		Total households	8,929				





CATEGORY GROUP TYPE MAP WHAT IS ACORN?

DOMINANT ACORN GROUP - HOUSEHOLDS

 $@\ 2021\ CACI\ Limited\ and\ all\ other\ applicable\ third\ party\ notices\ (Acorn)\ can\ be\ found\ at\ www.caci.co.uk/copyright notices.pdf$

ATLT PloughIP29 4BE (15 min contour) Source: OS Open Data 2018 Area: Dominant Acorn Category 0 % Affluent Achievers % Rising Prosperity ury St Edmunds % Comfortable Communities Newmarket 0 % Financially Stretched 0 % Urban Adversity Dominant Acorn Group **Acorn Groups** 1.A Lavish Lifestyles 1.B Executive Wealth 1.C Mature Money 2.D City Sophisticates 2.E Career Climbers 3.F Countryside Communities 3.G Successful Suburbs 3.H Steady Neighbourhoods 3.I Comfortable Seniors 3.J Starting Out 4.K Student Life 4.L Modest Means 4.M Striving Families 4.N Poorer Pensioners 5.0 Young Hardship 5.P Struggling Estates 5.Q Difficult Circumstances 6.R Not Private Households Area boundary

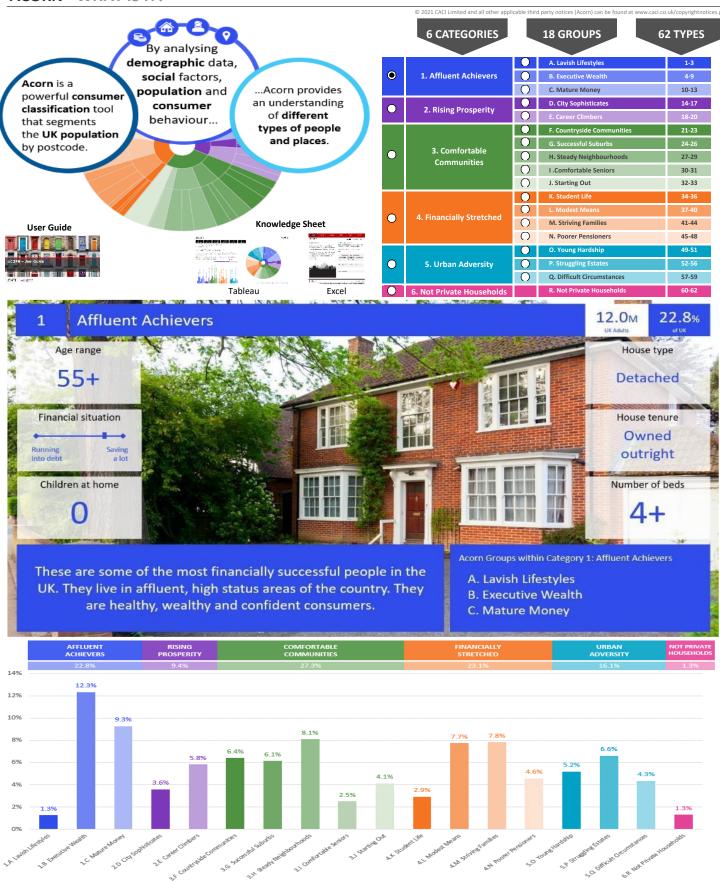






CATEGORY GROUP TYPE MAP WHAT IS ACORN?

ACORN - WHAT IS IT?



United Kingdom



CGA LICENCED PREMISES

© 2021 CACI Limited and all other applicable third party notices (CGA) can be found at www.caci.co.uk/copyrightnotices.pdf

Area: ATLT_PloughIP29 4BE (15 min contour)
Base: Great Britain

Year: 2021

Licence Type	Profile	Per 1000 Pop (Area)	Per 1000 Pop (Base)	Index	0	100	200
Pubs & Full On	19	88.2	84.9	104		1	
Proprietary Club	1	4.6	8.1	57			
Registered Club	5	23.2	29.9	78			
Restaurant	0	0.0	34.6	0			
Residential	0	0.0	3.5	0			

Name	Description	License Type	Owner Name	Postcode
Fox	Unknown	Pubs & Full On	Unknown	CB 8 8TR
Wickhambrook Greyhound & Twen	***************************************	Pubs & Full On	Independent Free	CB 8 8XS
Black Lion	Greene King	Pubs & Full On	Greene King	CO10 7RF
Compasses	Independent Free	Pubs & Full On	Independent Free	CO10 8LN
Crown	Gusto Pronto Ltd	Pubs & Full On	Greene King	IP29 4DH
Plough	Admiral Taverns Ltd	Pubs & Full On	Admiral Taverns Ltd	IP29 4BE
Queens Head	Unknown	Pubs & Full On	Unknown	IP29 4NN
Swan Inn	Independent Free	Pubs & Full On	Independent Free	IP29 4QA
White Horse	Unknown	Pubs & Full On	Unknown	IP29 4SS
Ickworth Hotel & Restaurant	von Essen Hotels	Pubs & Full On	von Essen Hotels	IP29 5QE
Greyhound	Unknown	Pubs & Full On	Unknown	IP29 5QS
Six Bells	Greene King	Pubs & Full On	Greene King	IP29 5SJ
Beehive	Admiral Taverns Ltd	Pubs & Full On	Admiral Taverns Ltd	IP29 5SN
Horringer Social Club	Independent Free	Registered Club	Independent Free	IP29 5SN
Rushbrooks Arms	Greene King	Pubs & Full On	Greene King	IP30 OBU
Rose & Crown	Greene King	Pubs & Full On	Greene King	IP33 1NP
Black Boy	Greene King	Pubs & Full On	Greene King	IP33 1QD
Hunter Club	Independent Free	Proprietary Club	Independent Free	IP33 3PJ
St Edmunds Club	Independent Free	Registered Club	Independent Free	IP33 1QG
Spread Eagle	Greene King	Pubs & Full On	Greene King	IP33 2DE
Dove	Greene King	Pubs & Full On	Greene King	IP33 3JU
West End Home Guard Club	Independent Free	Registered Club	Independent Free	IP33 3UB
West Bury Social Club	Independent Free	Registered Club	Independent Free	IP33 3JB
Oakes Barn	Independent Free	Pubs & Full On	Independent Free	IP33 3PH
Greene King Social Club	Independent Free	Registered Club	Independent Free	IP33 3PB



MAP OF AREA

© 2021 CACI Limited and all other applicable third party notices (CGA) can be found at www.caci.co.uk/copyrightnotices.pdf

Source: OS Open Data 2018

