

# **CGA LICENCED PREMISES**

© 2021 CACI Limited and all other applicable third party notices (CGA) can be found at www.caci.co.uk/copyrightnotices.pdf

Area: ATLT\_Kings HeadTF10 7JJ (15 min contour)
Base: Great Britain

Base: Great Year: 2021

Licence Type	Profile	Per 1000 Pop (Area)	Per 1000 Pop (Base)	Index	0	100	200
Pubs & Full On	36	116.0	84.9	137			
Proprietary Club	1	3.2	8.1	40			
Registered Club	13	41.9	29.9	140			
Restaurant	4	12.9	34.6	37			
Residential	1	3.2	3.5	93			

Name	Description	License Type	Owner Name	Postcode
Navigation Inn	Punch Pub Company	Pubs & Full On	Punch Pub Company	ST20 OBN
Boat Inn	Marston's	Pubs & Full On	Marston's	ST20 0DA
Horns Inn	Star Pubs & Bars	Pubs & Full On	Star Pubs & Bars	ST20 0EX
Gnosall Sports & Social Club	Independent Free	Registered Club	Independent Free	ST20 OJF
Anchor Inn	Independent Free	Pubs & Full On	Independent Free	ST20 ONG
Cock Inn	Unknown	Pubs & Full On	Unknown	ST20 ONP
Junction Inn	*Other Small Retail Groups	Pubs & Full On	*Other Small Retail Groups	ST20 OPN
Haberdashers Arms	Independent Free	Pubs & Full On	Independent Free	ST20 0QH
Knighton Site Family Social Club	Independent Free	Registered Club	Independent Free	ST20 OQJ
Royal Navy Association	Independent Free	Registered Club	Independent Free	TF10 7AJ
Newport Literary & Social Institute	Independent Free	Registered Club	Independent Free	TF10 7AR
Shakespeare Inn	Star Pubs & Bars	Pubs & Full On	Star Pubs & Bars	TF10 7AW
Pheasant Inn	Stonegate Pub Company	Pubs & Full On	Stonegate Pub Company	TF10 7AW
Honeysuckle Inn	Marston's	Pubs & Full On	Marston's	TF10 7BN
Swan	Marston's	Pubs & Full On	Marston's	TF10 7BQ
Newport Cricket Club	Independent Free	Registered Club	Independent Free	TF10 7DP
Royal British Legion Club	Independent Free	Registered Club	Independent Free	TF10 7DP
Newport Bowling Club	Independent Free	Registered Club	Independent Free	TF10 7DX
Railway Tavern	Black Country Ales	Pubs & Full On	Star Pubs & Bars	TF10 7EJ
Bridge Inn	Independent Free	Pubs & Full On	Independent Free	TF10 7JB
Kings Head Inn	Admiral Taverns Ltd	Pubs & Full On	Admiral Taverns Ltd	TF10 7JJ
Barley	Star Pubs & Bars	Pubs & Full On	Star Pubs & Bars	TF10 7AQ
New Inn	Joule's Brewery	Pubs & Full On	Joule's Brewery	TF10 7LX
Forton Cricket Club	Independent Free	Registered Club	Independent Free	TF10 8BY
Swan	Joule's Brewery	Pubs & Full On	Joule's Brewery	TF10 8BY
Red Lion	*Other Small Retail Groups	Pubs & Full On	*Other Small Retail Groups	TF10 8DQ
Lamb Inn	Punch Pub Company	Pubs & Full On	Punch Pub Company	TF10 8HU
Edgmon Lion	Stonegate Pub Company	Pubs & Full On	Stonegate Pub Company	TF10 8HH
Harper Adams College Club	Independent Free	Registered Club	Independent Free	TF10 8NB
Sutherland Arms	Marston's	Pubs & Full On	Marston's	TF10 8NN
Last Inn	*Other Small Retail Groups	Pubs & Full On	*Other Small Retail Groups	TF10 9EJ
Red House Inn	Parogon Pub Group Ltd	Pubs & Full On	Parogon Pub Group Ltd	TF10 9EW
Lilleshall Cricket Club	Independent Free	Registered Club	Independent Free	TF10 9HE
Wheatsheaf Inn	Marston's	Pubs & Full On	Marston's	TF10 9LF
Three Fish	Whitbread	Pubs & Full On	Whitbread	TF10 9BY
Norwood House Restaurant	Independent Free	Restaurant	Independent Free	TF10 9LQ
White House Hotel	Independent Free	Pubs & Full On	Independent Free	TF 2 8NG
Lion Inn	Independent Free	Pubs & Full On	Independent Free	TF 6 6NP
Red Lion	*Other Small Retail Groups	Pubs & Full On	*Other Small Retail Groups	TF 9 2BB
Childs Ercall Working Mens Club	Independent Free	Registered Club	Independent Free	TF 9 2DA
Wharf Tavern	Independent Free	Pubs & Full On	Independent Free	TF 9 2LP
Goldstone Hall	Independent Free	Residential	Independent Free	TF 9 2NA
Falcon Inn	*Other Small Retail Groups	Pubs & Full On	*Other Small Retail Groups	TF 9 2TA
Clock Tower Inn	Whitbread	Pubs & Full On	Whitbread	TF 2 8JY
Central Square Night Club	Independent Free	Proprietary Club	Independent Free	TF10 7AG
Shimla Tandoori Restaurant	Independent Free	Restaurant	Independent Free	TF10 7AB
Ozzys	Independent Free	Pubs & Full On	Independent Free	TF10 7AB
Fox	Restaurant Group	Pubs & Full On	Restaurant Group	TF10 9LQ
Lilleshall Memorial Hall	Independent Free	Registered Club	Independent Free	TF10 9HG
Telford Garden Centre	Unknown	Restaurant	Unknown	TF 2 8JY
Mere Park Restaurant	Independent Free	Restaurant	Independent Free	TF10 9BY
Aqualate Golf Club	Independent Free	Registered Club	Independent Free	TF10 9DB
Event Hire Company	Independent Free	Pubs & Full On	Independent Free	TF10 9AU



# **CGA LICENCED PREMISES**

© 2021 CACI Limited and all other applicable third party notices (CGA) can be found at www.caci.co.uk/copyrightnotices.pdf

ATLT\_Kings HeadTF10 7JJ (15 min contour) Area: Great Britain 2021 Base:

Year:

Licence Type	Profile	Per 1000 Pop (Area)	Per 1000 Pop (Base)	Index	0	100	200
Pubs & Full On	36	116.0	84.9	137			
Proprietary Club	1	3.2	8.1	40			
Registered Club	13	41.9	29.9	140			
Restaurant	4	12.9	34.6	37			
Residential	1	3.2	3.5	93			

Name	Description	License Type	Owner Name	Postcode
Bod	Independent Free	Pubs & Full On	Independent Free	TF10 7AN
Novella	Independent Free	Pubs & Full On	Independent Free	TF10 7AU

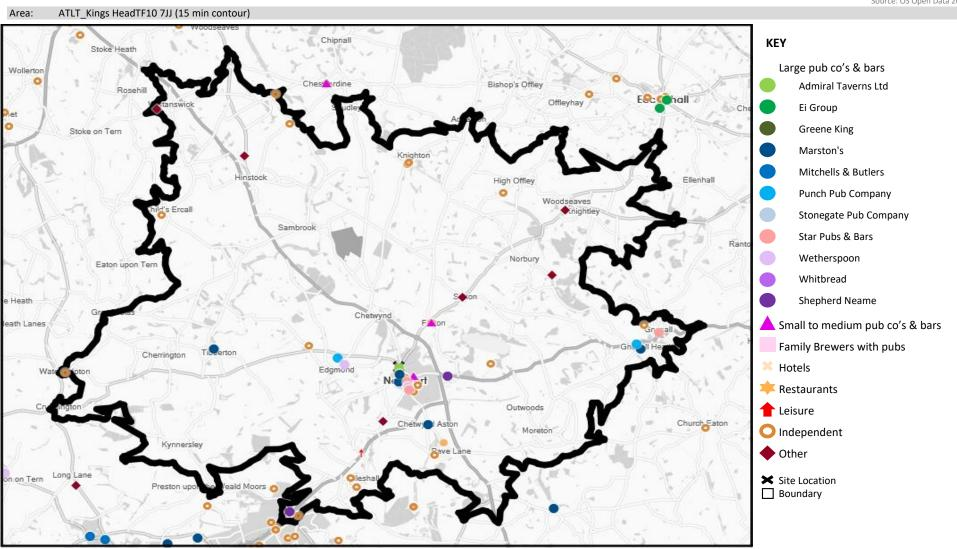




## **MAP OF AREA**

© 2021 CACI Limited and all other applicable third party notices (CGA) can be found at www.caci.co.uk/copyrightnotices.pdf

Source: OS Open Data 2018







#### **ACORN CATEGORY PROFILE - HOUSEHOLDS**

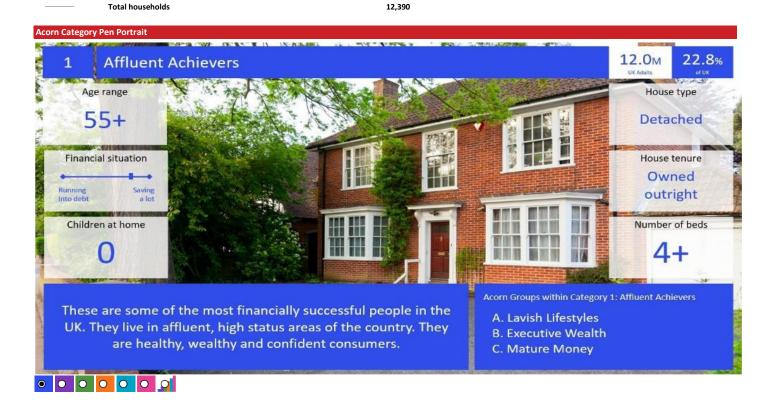
© 2021 CACI Limited and all other applicable third party notices (Acorn) can be found at www.caci.co.uk/copyrightnotices.p

Area: ATLT\_Kings HeadTF10 7JJ (15 min contour)

Base: Great Britain

Base: Great Year: 2021

Acorn Cat	egory D	escription	Area Profile	% for Area	% for Base	Index 0	100	200
<b>(</b>	1	Affluent Achievers	4,914	39.7	22.0	181		
0	2	Rising Prosperity	398	3.2	10.1	32		
0	3	Comfortable Communities	4,661	37.6	26.2	143		
	4	Financially Stretched	1,851	14.9	23.7	63		
$\bigcirc$	5	Urban Adversity	513	4.1	17.6	24		
	6	Not Private Households	53	0.4	0.3	128		
	Graph	וֹ						









#### **ACORN GROUP PROFILE - HOUSEHOLDS**

© 2021 CACI Limited and all other applicable third party notices (Acorn) can be found at www.caci.co.uk/copyrightnotices.pdf

Area: ATLT\_Kings HeadTF10 7JJ (15 min contour)

Base: Great Britain

Year: 2021



#### Acorn Group Pen Portrait

#### B Executive Wealth

6.5M UK Adults

12.3%

High income people, successfully combining jobs and families. These are wealthy families living in larger detached or semi-detached properties either in the suburbs, the edge of towns or in semi-rural locations.









## **ACORN TYPE PROFILE - HOUSEHOLDS**

Area: ATLT\_Kings HeadTF10 7JJ (15 min contour)

Base: Great Britain

Year: 2021







ear: 2021							Pofile %
corn Type Description			Area Profile	% for Area	% for Base	Index	0 100
Affluent Achievers  1.A Lavish Lifestyles							
	1.A.1 1.A.2 1.A.3	Exclusive enclaves Metropolitan money Large house luxury	0 0 3	0.0 0.0 0.0	0.1 0.2 0.9	0 0 3	
1.B Executive Wealth	1.B.4 1.B.5 1.B.6 1.B.7 1.B.8 1.B.9	Asset rich families Wealthy countryside commuters Financially comfortable families Affluent professionals Prosperous suburban families Well-off edge of towners	775 1,653 496 0 0 490	6.3 13.3 4.0 0.0 0.0 4.0	2.6 2.4 2.2 0.9 1.5 1.6	239 554 182 0 0 245	
1.C Mature Money	1.C.10 1.C.11 1.C.12 1.C.13	Settled suburbia, older people Retired and empty nesters	955 154 278 110	7.7 1.2 2.2 0.9	3.0 2.9 2.5 1.3	<b>258</b> 43 90 68	
Rising Prosperity 2.D City Sophisticates							
	2.D.15 2.D.16	Townhouse cosmopolitans Younger professionals in smaller flats Metropolitan professionals Socialising young renters	0 0 0 0	0.0 0.0 0.0 0.0	0.7 1.5 0.8 1.0	0 0 0 0	
2.E Career Climbers	2.E.18 2.E.19 2.E.20	Career driven young families First time buyers in small, modern homes Mixed metropolitan areas	369 29 0	3.0 0.2 0.0	1.9 3.3 1.0	<b>158</b> 7 0	
Comfortable Communities 3.F Countryside Communities	2524	E-manufacture.					
3.G Successful Suburbs	3.F.21 3.F.22 3.F.23	Farms and cottages Older couples and families in rural areas Owner occupiers in small towns and villages	882 660 1,393	7.1 5.3 11.2	1.5 1.1 3.2	476 500 354	
3.H Steady Neighbourhoods	3.G.24 3.G.25 3.G.26		582 0 253	4.7 0.0 2.0	2.6 0.8 2.4	<b>178</b> 0 84	
	3.H.27 3.H.28 3.H.29	Owner occupied terraces, average income	202 0 230	1.6 0.0 1.9	3.4 1.6 2.3	47 0 80	-
3.I Comfortable Seniors 3.J Starting Out	3.I.30 3.I.31	Older people, neat and tidy neighbourhoods Elderly singles in purpose-built accommodation	175 2	1.4 0.0	2.4 0.5	59 3	
00 0 mm, mg 0 m	3.J.32 3.J.33	Educated families in terraces, young children Smaller houses and starter homes	50 232	0.4 1.9	2.1 2.3	19 83	
Financially Stretched  1.K Student Life							
4.L Modest Means	4.K.34 4.K.35 4.K.36		21 0 0	0.2 0.0 0.0	0.4 0.3 1.7	46 0 0	
	4.L.37 4.L.38 4.L.39 4.L.40	Low cost flats in suburban areas Semi-skilled workers in traditional neighbourhoods Fading owner occupied terraces High occupancy terraces, culturally diverse family areas	125 233 171 0	1.0 1.9 1.4 0.0	1.4 2.6 2.9 1.0	72 72 48 0	_=
.M Striving Families	4.M.42 4.M.43	Labouring semi-rural estates Struggling young families in post-war terraces Families in right-to-buy estates Post-war estates, limited means	536 88 82 34	4.3 0.7 0.7 0.3	1.6 1.7 2.1 2.2	<b>271</b> 42 32 12	=
J.N Poorer Pensioners	4.N.46 4.N.47	Pensioners in social housing, semis and terraces Elderly people in social rented flats Low income older people in smaller semis Pensioners and singles in social rented flats	148 100 134 179	1.2 0.8 1.1 1.4	0.8 1.1 2.3 1.8	<b>152</b> 74 48 82	
Urban Adversity 5.0 Young Hardship	E O 40	Voung families in law cost private flats	92	0.7	2.1	21	
i.P Struggling Estates	5.0.50	Young families in low cost private flats Struggling younger people in mixed tenure Young people in small, low cost terraces	83 137 0	0.7 1.1 0.0	2.1 1.7 2.3	31 63 0	
	5.P.52 5.P.53 5.P.54 5.P.55 5.P.56	Low income terraces Multi-ethnic, purpose-built estates	0 0 0 0 62	0.0 0.0 0.0 0.0 0.5	1.6 0.9 1.2 0.8 1.6	0 0 0 0 30	
G.Q Difficult Circumstances	5.Q.58	Social rented flats, families and single parents Singles and young families, some receiving benefits Deprived areas and high-rise flats	147 45 39	1.2 0.4 0.3	1.5 1.8 2.0	78 20 15	_
Not Private Households 5.R Not Private Households							
	6.R.61	Active communal population Inactive communal population Business areas without resident population	0 53 0	0.0 0.4 0	0.1 0.3 0	0 <b>155</b> 0	
		Total households	12,390				





## **DOMINANT ACORN GROUP - HOUSEHOLDS**

© 2021 CACI Limited and all other applicable third party notices (Acorn) can be found at www.caci.co.uk/copyrightnotices.pdf

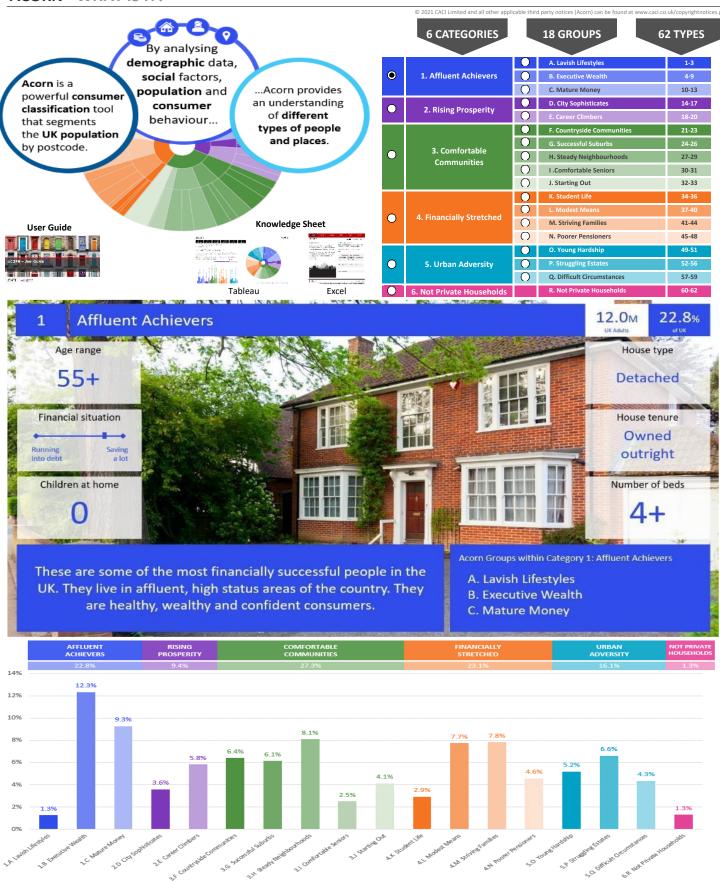
ATLT\_Kings HeadTF10 7JJ (15 min contour) Source: OS Open Data 2018 Area: Dominant Acorn Category 0 % Affluent Achievers % Rising Prosperity Eccleshall % Comfortable Communities % Financially Stretched 0 % Urban Adversity Dominant Acorn Group **Acorn Groups** 1.A Lavish Lifestyles 1.B Executive Wealth 1.C Mature Money 2.D City Sophisticates 2.E Career Climbers 3.F Countryside Communities 3.G Successful Suburbs 3.H Steady Neighbourhoods 3.I Comfortable Seniors 3.J Starting Out Newport 4.K Student Life 4.L Modest Means 4.M Striving Families 4.N Poorer Pensioners 5.0 Young Hardship 5.P Struggling Estates 5.Q Difficult Circumstances 6.R Not Private Households Area boundary







#### **ACORN - WHAT IS IT?**



United Kingdom