

CGA LICENCED PREMISES

© 2021 CACI Limited and all other applicable third party notices (CGA) can be found at www.caci.co.uk/copyrightnotices.pdf

Area: ATLT_Fox & HoundsCB11 4QR (15 min conto Base: Great Britain

Year: 2021

Licence Type	Profile	Per 1000 Pop (Area)	Per 1000 Pop (Base)	Index	0	100	200
Pubs & Full On	33	131.9	84.9	155			
Proprietary Club	0	0.0	8.1	0			
Registered Club	8	32.0	29.9	107			
Restaurant	5	20.0	34.6	58			
Residential	1	4.0	3.5	115			

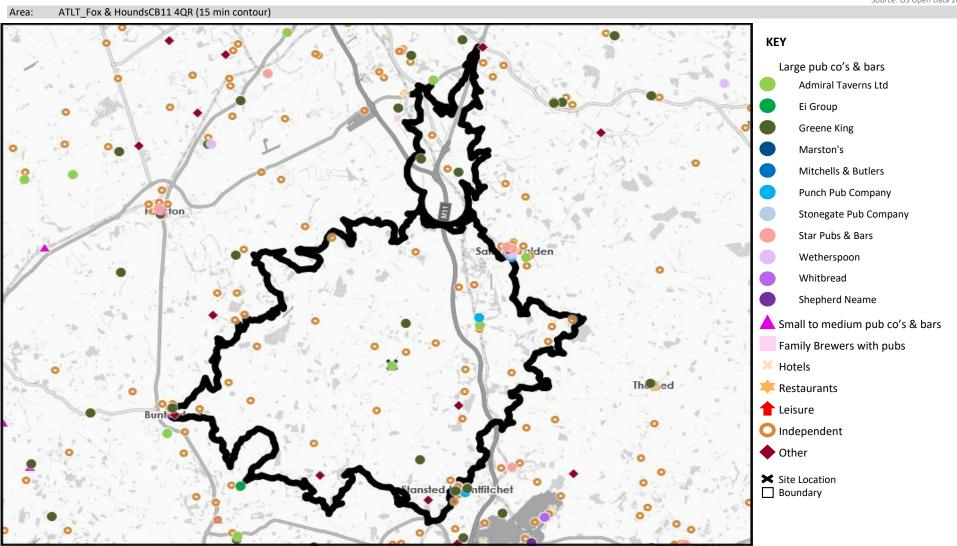
Name	Description	License Type	Owner Name	Postcode
Crown House	Independent Free	Pubs & Full On	Independent Free	CB10 1NS
Crown & Thistle	Independent Free	Pubs & Full On	Independent Free	CB10 1PL
Plough	Greene King	Pubs & Full On	Greene King	CB10 1PL
Hinxton Hall Social Club	Independent Free	Registered Club	Independent Free	CB10 1RQ
Ickleton Lion	Greene King	Pubs & Full On	Greene King	CB10 1SS
Plough	Independent Free	Pubs & Full On	Independent Free	CB11 3LE
Newport Mens Club	Independent Free	Registered Club	Independent Free	CB11 3RB
White Horse	Admiral Taverns Ltd	Pubs & Full On	Admiral Taverns Ltd	CB11 3RF
Fleur De Lys	Independent Free	Pubs & Full On	Independent Free	CB11 3SG
Coach & Horses	Punch Pub Company	Pubs & Full On	Punch Pub Company	CB11 3TR
Ananta	Independent Free	Restaurant	Independent Free	CB11 3UG
Quendon Bowling Club	Independent Free	Registered Club	Independent Free	CB11 3XJ
Cricketers Arms	Horizon Pub Company Ltd	Pubs & Full On	Horizon Pub Company Ltd	CB11 3YG
Axe & Compasses	Greene King	Pubs & Full On	Greene King	CB11 4EX
Fighting Cocks	Independent Free	Pubs & Full On	Independent Free	CB11 4JN
Bell	Independent Free	Pubs & Full On	Independent Free	CB11 4JY
Fox & Hounds	Admiral Taverns Ltd	Pubs & Full On	Admiral Taverns Ltd	CB11 4QR
Cricketers	Independent Free	Pubs & Full On	Independent Free	CB11 4QT
Bull	Independent Free	Pubs & Full On	Independent Free	CB11 4SB
Elmdon Lee Hotel	Independent Free	Residential	Independent Free	CB11 4XB
Chequers	Independent Free	Pubs & Full On	Independent Free	CM22 6HZ
Three Horseshoes	*Other Small Retail Groups	Pubs & Full On	*Other Small Retail Groups	CM23 1HB
Berden Social Club	Independent Free	Registered Club	Independent Free	CM23 1AY
Yew Tree Inn	Greene King	Pubs & Full On	Greene King	CM23 1DJ
Woodgrill	Independent Free	Restaurant	Independent Free	CM24 8BX
Cock	Greene King	Pubs & Full On	Greene King	CM24 8HD
Rose & Crown	Independent Free	Pubs & Full On	Independent Free	CM24 8HX
Catherine Wheel	*Other Small Retail Groups	Pubs & Full On	*Other Small Retail Groups	SG11 2LW
Blind Fiddler	Independent Free	Pubs & Full On	Independent Free	SG 9 0BW
Beehive	Independent Free	Pubs & Full On	Independent Free	SG 9 0DX
Brewery Tap	Independent Free	Pubs & Full On	Independent Free	SG 9 OLL
Three Tuns	Independent Free	Pubs & Full On	Independent Free	SG 9 ONT
Crown Inn	Independent Free	Pubs & Full On	Independent Free	SG 9 9AB
Black Bull	McMullen & Sons Ltd	Pubs & Full On	McMullen & Sons Ltd	SG 9 9AB
Jolly Sailor	Unknown	Pubs & Full On	Unknown	SG 9 9HU
Red Cow	Independent Free	Pubs & Full On	Independent Free	SG 8 8RN
Radhuni	Independent Free	Restaurant	Independent Free	CB11 3QX
Wellcome Trust	Independent Free	Registered Club	Independent Free	CB10 1RQ
Carver Barracks	Independent Free	Registered Club	Independent Free	CB10 2YA
Quendon Hall	Independent Free	Pubs & Full On	Independent Free	CB11 3XN
Stanstead Cricket Club	Independent Free	Registered Club	Independent Free	CM24 8BZ
Yuva	Independent Free	Restaurant	Independent Free	CB11 3LE
Courtyard Cafe	Independent Free	Pubs & Full On	Independent Free	CB11 3JY
Linden House Hotel	Independent Free	Pubs & Full On	Independent Free	CM24 8HA
Alswick Barn	Independent Free	Pubs & Full On	Independent Free	SG 9 0AA
Stansted Football Club	Independent Free	Registered Club	Independent Free	CM24 8BX
Clavering Lodge	Independent Free	Restaurant	Independent Free	CB11 4RL



MAP OF AREA

© 2021 CACI Limited and all other applicable third party notices (CGA) can be found at www.caci.co.uk/copyrightnotices.pdf

Source: OS Open Data 2018







CATEGORY GROUP TYPE MAP WHAT IS ACORN?

ACORN CATEGORY PROFILE - HOUSEHOLDS

© 2021 CACI Limited and all other applicable third party notices (Acorn) can be found at www.caci.co.uk/copyrightnotices.pd

Area: ATLT_Fox & HoundsCB11 4QR (15 min contour)

Base: Great Britain

Base: Great | Year: 2021

Acorn Cat	egory D	escription	Area Profile	% for Area	% for Base	Index 0	100	200
()	1	Affluent Achievers	6,407	65.3	22.0	297		
0	2	Rising Prosperity	610	6.2	10.1	61		
\bigcirc	3	Comfortable Communities	1,490	15.2	26.2	58		
\bigcirc	4	Financially Stretched	1,204	12.3	23.7	52		
\bigcirc	5	Urban Adversity	65	0.7	17.6	4		
\bigcirc	6	Not Private Households	41	0.4	0.3	125		
O	Graph	1						









CATEGORY GROUP TYPE MAP WHAT IS ACORN?

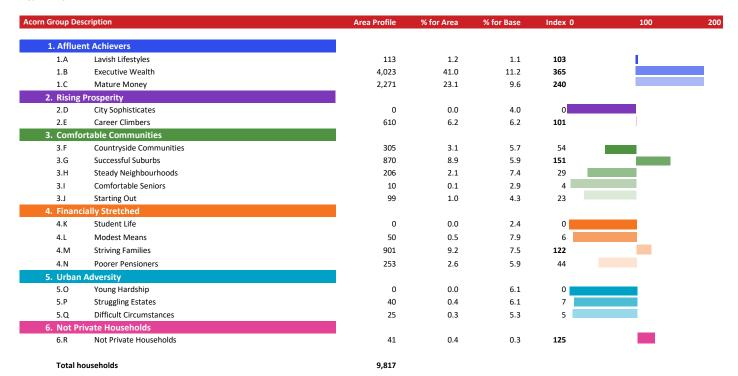
ACORN GROUP PROFILE - HOUSEHOLDS

© 2021 CACI Limited and all other applicable third party notices (Acorn) can be found at www.caci.co.uk/copyrightnotices.pdf

Area: ATLT_Fox & HoundsCB11 4QR (15 min contour)

Base: Great Britain

Base: Great E Year: 2021



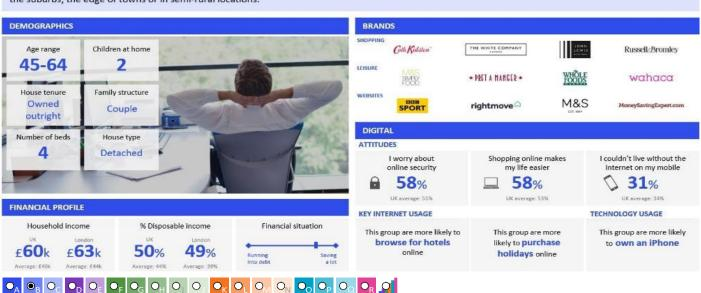
Acorn Group Pen Portrait

B Executive Wealth

6.5_M

12.3%

High income people, successfully combining jobs and families. These are wealthy families living in larger detached or semi-detached properties either in the suburbs, the edge of towns or in semi-rural locations.









CATEGORY GROUP TYPE MAP WHAT IS ACORN?

ACORN TYPE PROFILE - HOUSEHOLDS

ATLT_Fox & HoundsCB11 4QR (15 min contour) Base:

Great Britain

2021 Year:





ar: 2021							Pofile %
orn Type Description			Area Profile	% for Area	% for Base	Index	0 100
Affluent Achievers 1.A Lavish Lifestyles							
	1.A.1 1.A.2	Exclusive enclaves Metropolitan money	3 0	0.0 0.0	0.1 0.2	36 0	
.B Executive Wealth	1.A.3	Large house luxury	110	1.1	0.9	128	_
	1.B.4 1.B.5	Asset rich families Wealthy countryside commuters	485 2,769	4.9 28.2	2.6 2.4	189 1,171	
	1.B.6 1.B.7	Financially comfortable families Affluent professionals	115 3	1.2 0.0	2.2 0.9	53 4	
	1.B.8 1.B.9	Prosperous suburban families Well-off edge of towners	145 506	1.5 5.2	1.5 1.6	96 319	
.C Mature Money	1.C.10	Better-off villagers	2,171	22.1	3.0	741	
	1.C.12		25 10	0.3 0.1	2.9 2.5	9 4	
Rising Prosperity	1.C.13	Upmarket downsizers	65	0.7	1.3	51	
.D City Sophisticates		Townhouse cosmopolitans	0	0.0	0.7	0	
	2.D.16	Younger professionals in smaller flats Metropolitan professionals	0	0.0 0.0	1.5 0.8	0	
.E Career Climbers		Socialising young renters Career driven young families	0	0.0	1.0	0	
	2.E.19	First time buyers in small, modern homes Mixed metropolitan areas	298 312	3.0 3.2	1.9 3.3	161 97	
Comfortable Communities F. Countryside Communities	2.E.20	wined metropolitan areas	0	0.0	1.0	0	
.r countryside communicies	3.F.21 3.F.22	Farms and cottages Older couples and families in rural areas	61 0	0.6 0.0	1.5 1.1	42 0	
.G Successful Suburbs	3.F.23	Owner occupiers in small towns and villages	244	2.5	3.2	78	
	3.G.24 3.G.25	Comfortably-off families in modern housing Larger family homes, multi-ethnic areas	70 0	0.7 0.0	2.6 0.8	27 0	
.H Steady Neighbourhoods		Semi-professional families, owner occupied neighbourhoods	800	8.1	2.4	336	
		Suburban semis, conventional attitudes Owner occupied terraces, average income	0	0.0 0.0	3.4 1.6	0 0	
3.1 Comfortable Seniors	3.H.29	Established suburbs, older families	206	2.1	2.3	90	-
	3.I.30 3.I.31	Older people, neat and tidy neighbourhoods Elderly singles in purpose-built accommodation	10 0	0.1 0.0	2.4 0.5	4 0	
3.J Starting Out	3.J.32	Educated families in terraces, young children	70	0.7	2.1	34	
Financially Stretched	3.J.33	Smaller houses and starter homes	29	0.3	2.3	13	
I.K Student Life		Student flats and halls of residence Term-time terraces	0	0.0	0.4	0	
I.L Modest Means	4.K.35 4.K.36		0	0.0 0.0	0.3 1.7	0	
s.c Modest Means	4.L.37 4.L.38	Low cost flats in suburban areas Semi-skilled workers in traditional neighbourhoods	50 0	0.5 0.0	1.4 2.6	36 0	_
	4.L.39 4.L.40	Fading owner occupied terraces High occupancy terraces, culturally diverse family areas	0	0.0 0.0	2.9 1.0	0	
M Striving Families		Labouring semi-rural estates	858	8.7	1.6	548	
	4.M.42	Struggling young families in post-war terraces Families in right-to-buy estates	19 0	0.2 0.0	1.7 2.1	12 0	
N Poorer Pensioners		Post-war estates, limited means	24	0.2	2.2	11	
		Pensioners in social housing, semis and terraces Elderly people in social rented flats	145 2	1.5 0.0	0.8 1.1	188 2	
		Low income older people in smaller semis Pensioners and singles in social rented flats	42 64	0.4 0.7	2.3 1.8	19 37	
Urban Adversity O Young Hardship							
	5.0.50	Young families in low cost private flats Struggling younger people in mixed tenure	0	0.0 0.0	2.1 1.7	0	
.P Struggling Estates		Young people in small, low cost terraces	0	0.0	2.3	0	
	5.P.53	Poorer families, many children, terraced housing Low income terraces	0	0.0 0.0	1.6 0.9	0	
	5.P.54 5.P.55	Deprived and ethnically diverse in flats	0	0.0 0.0	1.2 0.8	0	
.Q Difficult Circumstances		Low income large families in social rented semis	40	0.4	1.6	25	
	5.Q.58	Social rented flats, families and single parents Singles and young families, some receiving benefits Deprived areas and high-rise flats	25 0 0	0.3 0.0 0.0	1.5 1.8 2.0	17 0 0	
Not Private Households .R Not Private Households	J.Q.39	pehinen areas ann mightinse mars		0.0	2.0	U	
NOL FIIVALE HOUSEHOUS		Active communal population Inactive communal population	21 20	0.2 0.2	0.1 0.3	368 74	
		Business areas without resident population	0	0.2	0.3	0	
		Total households	9,817				



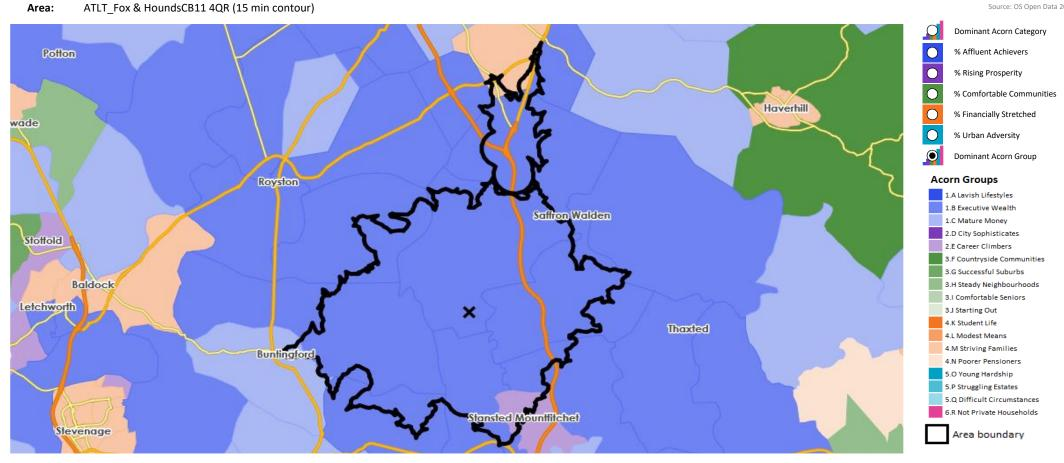


CATEGORY GROUP TYPE MAP WHAT IS ACORN?

DOMINANT ACORN GROUP - HOUSEHOLDS

© 2021 CACI Limited and all other applicable third party notices (Acorn) can be found at www.caci.co.uk/copyrightnotices.pdf

Source: OS Open Data 2018



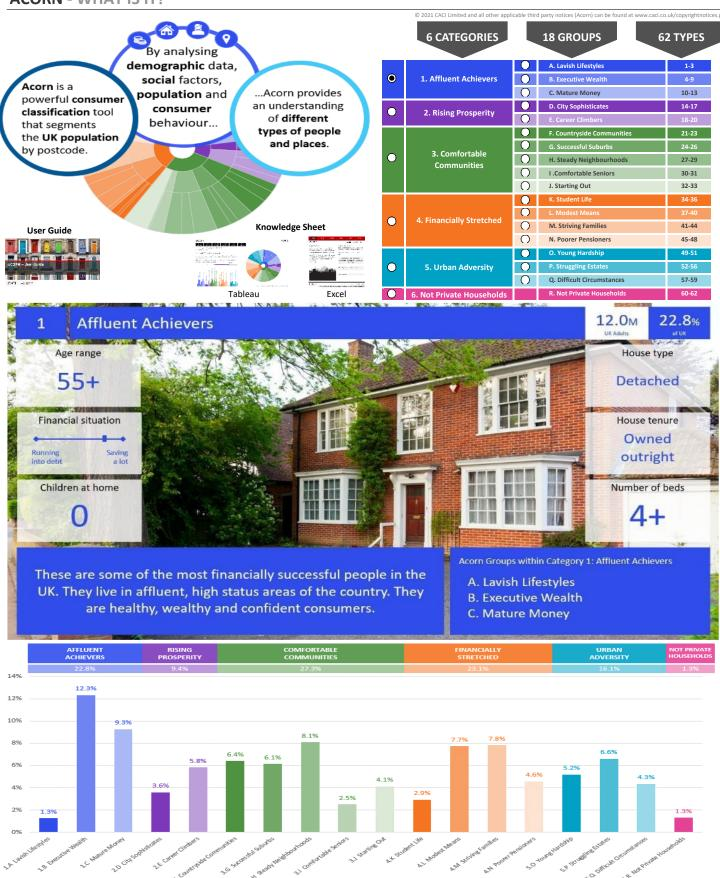






CATEGORY GROUP TYPE MAP WHAT IS ACORN?

ACORN - WHAT IS IT?



United Kingdom