



CATEGORY **GROUP** TYPE MAP WHAT IS ACORN?

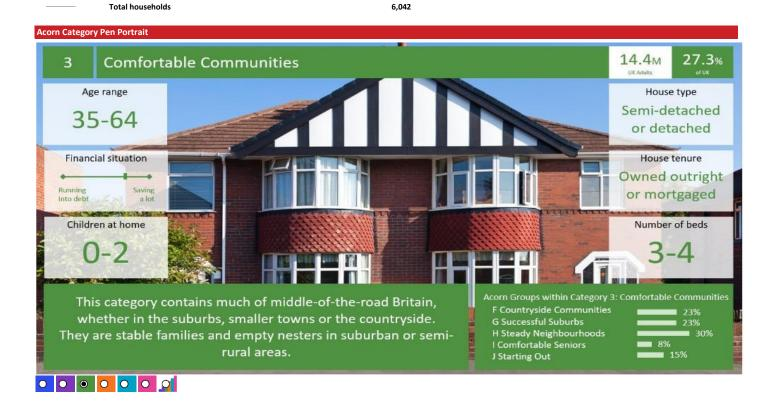
ACORN CATEGORY PROFILE - HOUSEHOLDS

© 2021 CACI Limited and all other applicable third party notices (Acorn) can be found at www.caci.co.uk/copyrightnotices.pdf

Area: HLLT_Flower Pot, Macclesfield (1 Mile contour) Great Britain

Base: 2021 Year:

Acorn Cat	egory D	escription	Area Profile	% for Area	% for Base	Index 0	100	200
0	1	Affluent Achievers	1,212	20.1	22.0	91		
0	2	Rising Prosperity	379	6.3	10.1	62		
(3	Comfortable Communities	1,981	32.8	26.2	125		
\bigcirc	4	Financially Stretched	1,564	25.9	23.7	109		
\bigcirc	5	Urban Adversity	901	14.9	17.6	85		
	6	Not Private Households	5	0.1	0.3	25		
O	Graph	1						









CATEGORY **GROUP** TYPE MAP WHAT IS ACORN?

ACORN GROUP PROFILE - HOUSEHOLDS

Area: HLLT_Flower Pot, Macclesfield (1 Mile contour) **Great Britain**

Base: Year: 2021

n Group Des	cription	Area Profile	% for Area	% for Base	Index 0	100	2
1. Affluer	nt Achievers						
1.A	Lavish Lifestyles	0	0.0	1.1	0		
1.B	Executive Wealth	430	7.1	11.2	63		
1.C	Mature Money	782	12.9	9.6	134		
2. Rising I	Prosperity						
2.D	City Sophisticates	0	0.0	4.0	0		
2.E	Career Climbers	379	6.3	6.2	102		
3. Comfo	rtable Communities						
3.F	Countryside Communities	0	0.0	5.7	0		
3.G	Successful Suburbs	296	4.9	5.9	83		
3.H	Steady Neighbourhoods	188	3.1	7.4	42		
3.1	Comfortable Seniors	82	1.4	2.9	47		
3.J	Starting Out	1,415	23.4	4.3	539		
4. Financi	ally Stretched						
4.K	Student Life	0	0.0	2.4	0		
4.L	Modest Means	373	6.2	7.9	78		
4.M	Striving Families	747	12.4	7.5	164		
4.N	Poorer Pensioners	444	7.3	5.9	124		
5. Urban	Adversity						
5.0	Young Hardship	447	7.4	6.1	120		
5.P	Struggling Estates	19	0.3	6.1	5		
5.Q	Difficult Circumstances	435	7.2	5.3	135		
6. Not Pri	vate Households						
6.R	Not Private Households	5	0.1	0.3	25		
	puseholds	6,042					

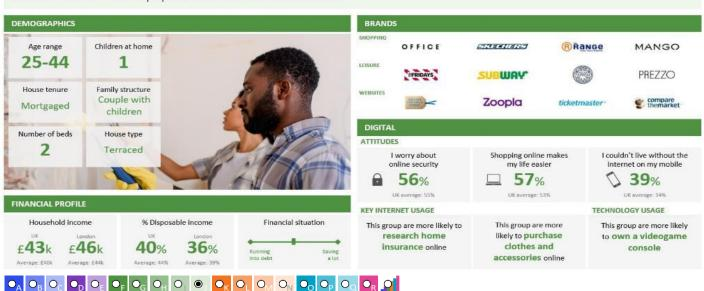
Acorn Group Pen Portrait

Starting Out

2.2_M

4.1%

Young couples and early career climbers in their first homes. Younger couples in their first home, starting a family, and others who are at an early stage of their career form a substantial proportion of the households in these areas.









CATEGORY GROUP TYPE MAP WHAT IS ACORN?

ACORN TYPE PROFILE - HOUSEHOLDS

Area: HLLT_Flower Pot, Macclesfield (1 Mile contour)

Base: Great Britain

Year: 2021





/ear: 2021							↓ Pofile %
Acorn Type Description			Area Profile	% for Area	% for Base	Index	0 100 20
. Affluent Achievers 1.A Lavish Lifestyles							
In Lavish Elicstyles	1.A.2	Exclusive enclaves Metropolitan money	0	0.0 0.0	0.1 0.2	0	
1.B Executive Wealth		Large house luxury Asset rich families	0 266	0.0 4.4	0.9 2.6	0 168	
	1.B.5 \	Wealthy countryside commuters Financially comfortable families	75 9	1.2 0.1	2.4 2.2	52 7	
	1.B.7 A 1.B.8 F	Affluent professionals Prosperous suburban families	25 25	0.4 0.4	0.9 1.5	49 27	
1.C Mature Money		Well-off edge of towners	30	0.5	1.6	31	
	1.C.11 S	Better-off villagers Settled suburbia, older people Retired and empty nesters	107 399 163	1.8 6.6 2.7	3.0 2.9 2.5	59 231 109	
. Rising Prosperity		Upmarket downsizers	113	1.9	1.3	144	_
2.D City Sophisticates		Townhouse cosmopolitans	0	0.0	0.7	0	
	2.D.16	Younger professionals in smaller flats Metropolitan professionals Socialising young renters	0 0 0	0.0 0.0 0.0	1.5 0.8 1.0	0 0 0	
2.E Career Climbers		Career driven young families	0	0.0	1.9	0	
		First time buyers in small, modern homes Mixed metropolitan areas	379 0	6.3 0.0	3.3 1.0	191 0	
. Comfortable Communities 3.F Countryside Communities	3 F 21 F	Farms and cottages	0	0.0	1.5	0	
	3.F.22 (Older couples and families in rural areas Owner occupiers in small towns and villages	0	0.0 0.0	1.1 3.2	0	
3.G Successful Suburbs		Comfortably-off families in modern housing	16	0.3	2.6	10	
3.H Steady Neighbourhoods		Larger family homes, multi-ethnic areas Semi-professional families, owner occupied neighbourhoods	0 280	0.0 4.6	0.8 2.4	0 191	
on occur, reignounced	3.H.28 (Suburban semis, conventional attitudes Owner occupied terraces, average income	141 0	2.3 0.0	3.4 1.6	68 0	
3.I Comfortable Seniors		Established suburbs, older families	47	0.8	2.3	33	
3.J Starting Out		Older people, neat and tidy neighbourhoods Elderly singles in purpose-built accommodation	22 60	0.4 1.0	2.4 0.5	15 203	
		Educated families in terraces, young children Smaller houses and starter homes	1,284 131	21.3 2.2	2.1 2.3	1,014 96	
4.K Student Life	4 1/ 24 (Student flats and halls of residence	0	0.0	0.4	0	
	4.K.35	Term-time terraces Educated young people in flats and tenements	0 0 0	0.0 0.0 0.0	0.4 0.3 1.7	0 0 0	
4.L Modest Means	4.L.37 l	Low cost flats in suburban areas	15	0.2	1.4	18	
	4.L.39 F	Semi-skilled workers in traditional neighbourhoods Fading owner occupied terraces High occupancy terraces, culturally diverse family areas	183 175 0	3.0 2.9 0.0	2.6 2.9 1.0	115 101 0	
4.M Striving Families		Labouring semi-rural estates	15	0.0	1.6	16	
	4.M.42 S 4.M.43 F	Struggling young families in post-war terraces Families in right-to-buy estates	200 124	3.3 2.1	1.7 2.1	198 99	
4.N Poorer Pensioners		Post-war estates, limited means Pensioners in social housing, semis and terraces	408 41	6.8 0.7	2.2 0.8	307 87	
	4.N.46 E	lederly people in social rented flats Low income older people in smaller semis	92 140	1.5 2.3	1.1 2.3	140 102	
. Urban Adversity	4.N.48 F	Pensioners and singles in social rented flats	171	2.8	1.8	160	
5.0 Young Hardship		Young families in low cost private flats Struggling younger people in mixed tenure	112 245	1.9 4.1	2.1 1.7	86 232	- <u> </u>
5.P Struggling Estates		Young people in small, low cost terraces	90	1.5	2.3	66	
	5.P.53 l	Poorer families, many children, terraced housing Low income terraces	16 0	0.3 0.0	1.6 0.9	16 0	
	5.P.55 [Multi-ethnic, purpose-built estates Deprived and ethnically diverse in flats Low income large families in social rented semis	0 0 3	0.0 0.0 0.0	1.2 0.8 1.6	0 0 3	
5.Q Difficult Circumstances		Social rented flats, families and single parents	91	1.5	1.5	99	
	5.Q.58 S	Singles and young families, some receiving benefits Deprived areas and high-rise flats	92 252	1.5 4.2	1.8 2.0	85 205	
Not Private Households R Not Private Households	6 R 60	Active communal population	0	0.0	0.1	0	
	6.R.61 I	Nactive communal population Inactive communal population Business areas without resident population	5 0	0.0 0.1 0	0.1 0.3 0	30 0	
		Total households	6,042				





CATEGORY GROUP TYPE MAP WHAT IS ACORN?

DOMINANT ACORN GROUP - HOUSEHOLDS

 $@ \ 2021 \ CACI \ Limited \ and \ all \ other \ applicable \ third \ party \ notices \ (Acorn) \ can \ be \ found \ at \ www.caci.co.uk/copyright notices.pdf$

HLLT_Flower Pot, Macclesfield (1 Mile contour) Source: OS Open Data 2018 Area: Dominant Acorn Category 0 % Affluent Achievers Brookhouse 0 % Rising Prosperity % Comfortable Communities 0 Kerridge-end % Financially Stretched 0 % Urban Adversity 0 Dominant Acorn Group Cairofold Higher Hurdsfield **Acorn Groups** 1.A Lavish Lifestyles 1.B Executive Wealth 1.C Mature Money 2.D City Sophisticates 2.E Career Climbers 3.F Countryside Communities 3.G Successful Suburbs 3.H Steady Neighbourhoods 3.I Comfortable Seniors 3.J Starting Out 4.K Student Life Macclesfield 4.L Modest Means 4.M Striving Families 4.N Poorer Pensioners 5.0 Young Hardship 5.P Struggling Estates 5.Q Difficult Circumstances 6.R Not Private Households Area boundary

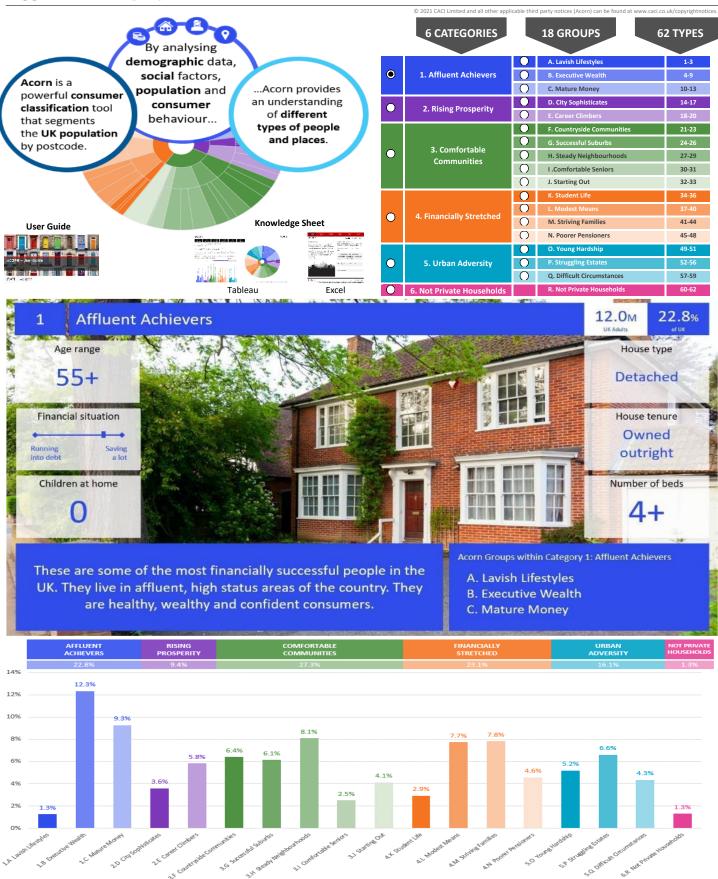






CATEGORY GROUP TYPE MAP WHAT IS ACORN?

ACORN - WHAT IS IT?



United Kingdom