

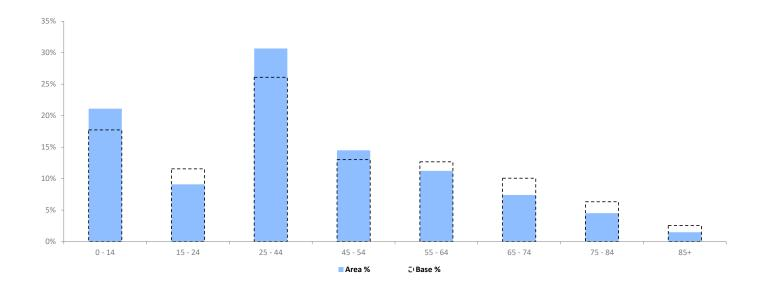
# **POPULATION PROJECTIONS**

© 2022 CACI Limited and all other applicable third party notices (Population Estimates and Projections) can be found at www.caci.co.uk/copyrightnotices.pdf

Area: P00559\_Five Bells, Lower Halling, ME2 1BZ (1 Mile contour)

Base: Great Britain Year: 2021

	Area Profile	Area %	Base %	Index av=100	0 10	0 200
					,	_
0 - 14	1,894	21.1	17.7	119		
15 - 24	815	9.1	11.6	79		
25 - 44	2,752	30.7	26.1	118		
45 - 54	1,300	14.5	13.0	111		
55 - 64	1,007	11.2	12.7	89		
65 - 74	664	7.4	10.1	74		
75 - 84	404	4.5	6.3	71		
85+	133	1.5	2.5	58		
Total population	8,969					





## **CGA LICENCED PREMISES**

© 2022 CACI Limited and all other applicable third party notices (CGA) can be found at www.caci.co.uk/copyrightnotices.pdf

Area: P00559\_Five Bells, Lower Halling, ME2 1BZ (
Base: Great Britain

Year: 2021

Licence Type	Profile	Per 1000 Pop (Area)	Per 1000 Pop (Base)	Index	0	100	200
Pubs & Full On	4	44.6	85.9	52			
Proprietary Club	0	0.0	8.2	0			
Registered Club	2	22.3	30.1	74			
Restaurant	0	0.0	35.3	0			
Residential	0	0.0	3.5	0			

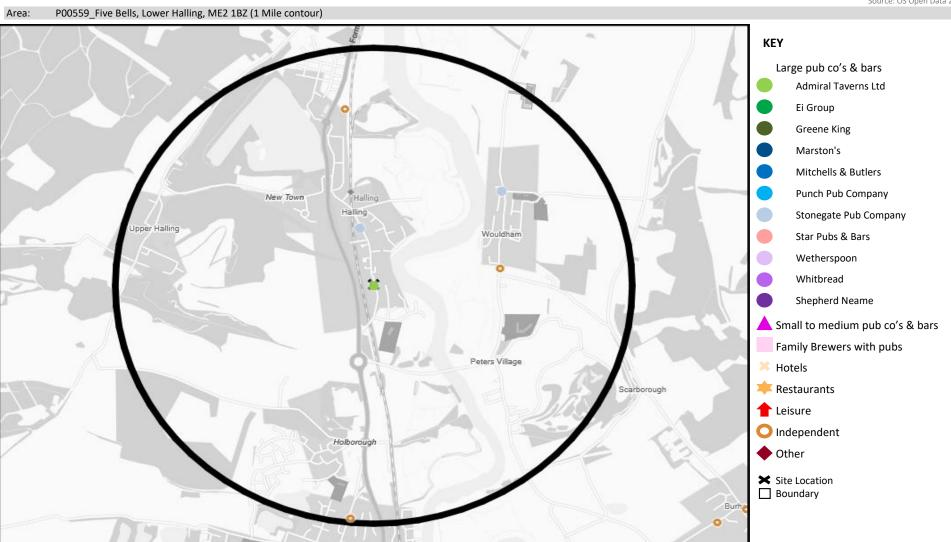
Name	Description	License Type	Owner Name	Postcode
Watermans Arms	Shepherd Neame	Pubs & Full On	Shepherd Neame	ME 1 3TY
New Town Social Club	Independent Free	Registered Club	Independent Free	ME 2 1BA
Homeward Bound	Shepherd Neame	Pubs & Full On	Shepherd Neame	ME 2 1BY
New Bell Inn	Admiral Taverns Ltd	Pubs & Full On	Admiral Taverns Ltd	ME 2 1BZ
Snodland Working Mens Club	Independent Free	Registered Club	Independent Free	ME 6 5PB
Medway Inn	Independent Free	Pubs & Full On	Independent Free	ME 1 3XB



### **MAP OF AREA**

© 2022 CACI Limited and all other applicable third party notices (CGA) can be found at www.caci.co.uk/copyrightnotices.pdf

Source: OS Open Data 2018







CATEGORY GROUP TYPE MAP WHAT IS ACORN?

#### **ACORN CATEGORY PROFILE - HOUSEHOLDS**

© 2022 CACI Limited and all other applicable third party notices (Acorn) can be found at www.caci.co.uk/copyrightnotices.pd

Area: P00559\_Five Bells, Lower Halling, ME2 1BZ (1 Mile contour)

Base: Great Year: 2021

Acorn Cat	egory De	escription	Area Profile	% for Area	% for Base	Index 0	100	200
<b>O</b>	1	Affluent Achievers	565	15.1	22.0	69		
	2	Rising Prosperity	670	17.9	10.1	177		
<b>(</b>	3	Comfortable Communities	1,260	33.7	26.2	129		
<b>(</b> )	4	Financially Stretched	928	24.8	23.7	105		
<b>(</b> )	5	Urban Adversity	309	8.3	17.6	47		
	6	Not Private Households	6	0.2	0.3	48		
O	Graph	•						









CATEGORY GROUP TYPE MAP WHAT IS ACORN?

#### **ACORN GROUP PROFILE - HOUSEHOLDS**

© 2022 CACI Limited and all other applicable third party notices (Acorn) can be found at www.caci.co.uk/copyrightnotices.pdf

Area: P00559\_Five Bells, Lower Halling, ME2 1BZ (1 Mile contour)

Base: Great Britain

Year: 2021



#### Acorn Group Pen Portrait

G

Successful Suburbs

3.2M

6.1%

Home-owning families living comfortably in stable areas in suburban and semi-rural locations. They mainly live in three or four bedroom detached and semi-detached homes of an average value for the locality.









CATEGORY GROUP TYPE MAP WHAT IS ACORN?

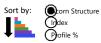
#### **ACORN TYPE PROFILE - HOUSEHOLDS**

P00559\_Five Bells, Lower Halling, ME2 1BZ (1 Mile contour) Area:

Base: Great Britain

2021 Year:





r: 2021							♥ Pofile %
rn Type Description			Area Profile	% for Area	% for Base	Index	0 100
Affluent Achievers  A Lavish Lifestyles							
•	1.A.1 Exclusive end 1.A.2 Metropolita	n money	0 0	0.0 0.0	0.1 0.2	0 0	
.B Executive Wealth	1.A.3 Large house	·	0	0.0	0.9	0	
		intryside commuters	122 0	3.3 0.0	2.6 2.4	<b>125</b> 0	
	1.B.7 Affluent pro		46 14	1.2 0.4	2.2 0.9	56 44	
C Matura Manau		suburban families e of towners	72 16	1.9 0.4	1.5 1.6	<b>126</b> 26	
.C Mature Money	1.C.10 Better-off vil 1.C.11 Settled subu		219 0	5.9 0.0	3.0 2.9	<b>196</b> 0	
	1.C.12 Retired and 1.C.13 Upmarket de	empty nesters	0 76	0.0 2.0	2.5 1.3	0 <b>156</b>	
Rising Prosperity  D City Sophisticates	1.C.13 Opinarket u	7W1312E13	70	2.0	1.5	130	
is city sophisticates	2.D.14 Townhouse	cosmopolitans fessionals in smaller flats	0 0	0.0 0.0	0.7 1.5	0	
	2.D.16 Metropolita 2.D.17 Socialising ye	n professionals	0	0.0 0.0	0.8 1.0	0	
LE Career Climbers	2.E.18 Career drive		554	14.8	1.9	788	
	2.E.19 First time bu 2.E.20 Mixed metro	yers in small, modern homes opolitan areas	116 	3.1 0.0	3.3 1.0	95 0	
Comfortable Communities S.F Countryside Communities						_	
		es and families in rural areas	0	0.0 0.0	1.5 1.1	0	
.G Successful Suburbs		piers in small towns and villages	43	1.2	3.2	36	
	3.G.25 Larger family	r-off families in modern housing y homes, multi-ethnic areas sional families, owner occupied neighbourhoods	0 0	0.0 0.0	2.6 0.8	0	
.H Steady Neighbourhoods	•	mis, conventional attitudes	895 11	23.9	2.4 3.4	<b>988</b> 9	
	3.H.28 Owner occup	pied terraces, average income suburbs, older families	0 176	0.0 4.7	1.6 2.3	0 <b>202</b>	_
3.1 Comfortable Seniors		e, neat and tidy neighbourhoods	0	0.0	2.4	0	
3.J Starting Out		es in purpose-built accommodation	0	0.0	0.5	0	
		milies in terraces, young children ses and starter homes	19 116	0.5 3.1	2.1 2.3	24 <b>138</b>	
Financially Stretched .K Student Life							
	4.K.35 Term-time to		0	0.0 0.0	0.4 0.3	0 0	
I.L Modest Means		ung people in flats and tenements	0	0.0	1.7	0	
		workers in traditional neighbourhoods	91 249	2.4 6.7	1.4 2.6	173 253	
NA Striving Families		er occupied terraces ncy terraces, culturally diverse family areas	196 0	5.2 0.0	2.9 1.0	<b>182</b> 0	
M Striving Families	4.M.41 Labouring se	emi-rural estates oung families in post-war terraces	119 162	3.2 4.3	1.6 1.7	199 259	
	4.M.43 Families in ri	ight-to-buy estates	29 32	0.8 0.9	2.1 2.2	37 39	
.N Poorer Pensioners		n social housing, semis and terraces	6	0.2	0.8	20	
		le in social rented flats older people in smaller semis	0 39	0.0 1.0	1.1 2.3	0 46	
Urban Adversity	4.N.48 Pensioners a	and singles in social rented flats	5	0.1	1.8	8	
O Young Hardship		es in low cost private flats	61	1.6	2.1	76	<u></u>
		ounger people in mixed tenure le in small, low cost terraces	102 0	2.7 0.0	1.7 2.3	<b>156</b> 0	
.P Struggling Estates		ies, many children, terraced housing	67	1.8	1.6	110	
		, purpose-built estates	0	0.0 0.0	0.9 1.2	0	
O Difficult Circumstances		d ethnically diverse in flats large families in social rented semis	0 22	0.0 0.6	0.8 1.6	0 36	
.Q Difficult Circumstances		d flats, families and single parents young families, some receiving benefits	57 0	1.5 0.0	1.5 1.8	<b>100</b> 0	
Not Private Households		eas and high-rise flats	0	0.0	2.0	0	
.R Not Private Households	6.R.60 Active comm	nunal population	0	0.0	0.1	0	
						-	
	6.R.61 Inactive com	nmunal population as without resident population	6 0	0.2 0	0.3 0	58 0	



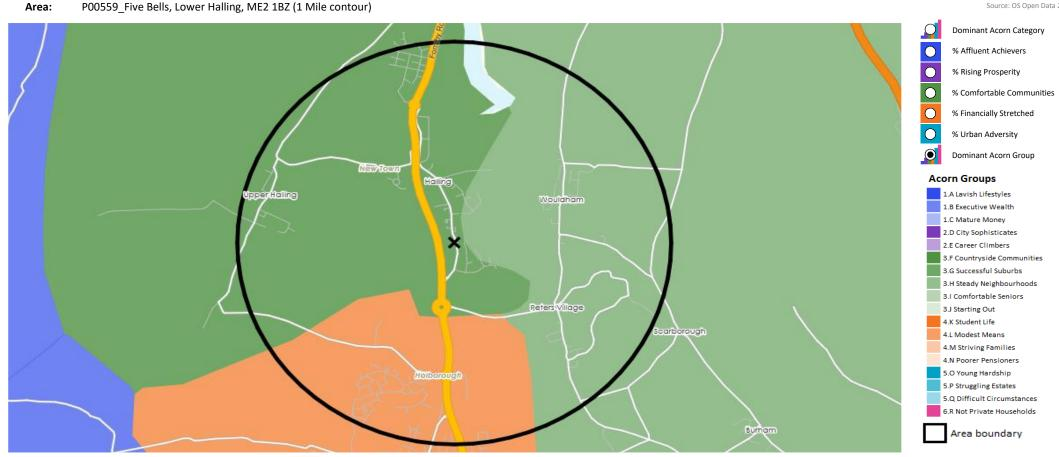


**CATEGORY GROUP TYPE** MAP WHAT IS ACORN?

#### **DOMINANT ACORN GROUP - HOUSEHOLDS**

© 2022 CACI Limited and all other applicable third party notices (Acorn) can be found at www.caci.co.uk/copyrightnotices.pdf

Source: OS Open Data 2018



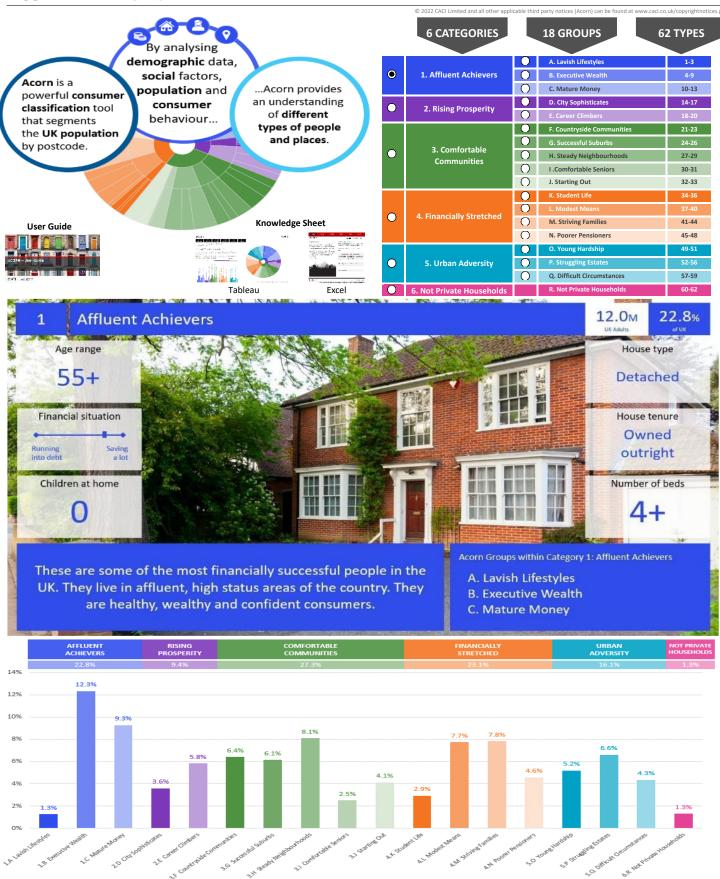






CATEGORY GROUP TYPE MAP WHAT IS ACORN?

#### **ACORN - WHAT IS IT?**



United Kingdom