

### **CGA LICENCED PREMISES**

© 2021 CACI Limited and all other applicable third party notices (CGA) can be found at www.caci.co.uk/copyrightnotices.pdf

Area: ATLT\_Carpenters ArmsDT9 4JD (15 min cont Base: Great Britain

Base: Great Year: 2021

Licence Type	Profile	Per 1000 Pop (Area)	Per 1000 Pop (Base)	Index	0	100	200
Pubs & Full On	69	104.6	84.9	123			
Proprietary Club	5	7.6	8.1	93			
Registered Club	32	48.5	29.9	162			
Restaurant	25	37.9	34.6	110			
Residential	3	4.5	3.5	131			

Name	Description	License Type	Owner Name	Postcode
Railway Hotel	Admiral Taverns Ltd	Pubs & Full On	Admiral Taverns Ltd	BA20 2QN
Beehive	Wadworth & Co Limited	Pubs & Full On	Wadworth & Co Limited	BA20 1BD
Westminster	Independent Free	Pubs & Full On	Independent Free	BA20 1AE
Armoury Inn	Wadworth & Co Limited	Pubs & Full On	Wadworth & Co Limited	BA20 1DY
Yeovil Conservative Club	Independent Free	Registered Club	Independent Free	BA20 2QL
Pall Tavern	Independent Free	Pubs & Full On	Independent Free	BA20 1HW
Black Horse	*Other Small Retail Groups	Pubs & Full On	*Other Small Retail Groups	BA21 4BJ
Yeovil Labour Club	Independent Free	Registered Club	Independent Free	BA20 1JL
Sugar Cane	Independent Free	Restaurant	Independent Free	BA20 1JW
Yeovil Liberal Club	Independent Free	Registered Club	Independent Free	BA20 1LT
Poppins Restaurant	*Other Small Retail Groups	Restaurant	*Other Small Retail Groups	BA20 1LX
Akash Restaurant	Independent Free	Restaurant	Independent Free	BA20 1NA
Terrace Lodge	City Lodge	Pubs & Full On	City Lodge	BA20 1NB
Viceroy	Independent Free	Restaurant	Independent Free	BA20 1NE
Daniel Sushi	Independent Free	Restaurant	Independent Free	BA20 1PF
Green Room	Independent Free	Pubs & Full On	Independent Free	BA20 1PW
Globe And Crown	Dominion Hospitality	Pubs & Full On	Dominion Hospitality	BA20 1QF
Swan Theatre	Independent Free	Pubs & Full On	Independent Free	BA20 1QT
Coopers Mill	Greene King	Pubs & Full On	Greene King	BA20 1QZ
Manor Hotel	Greene King Independent Free	Pubs & Full On	Greene King	BA20 1TG
Butchers Arms Avon & Somerset Police Club	•	Pubs & Full On	Independent Free	BA20 1TQ BA20 1SN
Preston Hotel	Independent Free	Registered Club	Independent Free	
Pen Mill	Independent Free Star Pubs & Bars	Pubs & Full On Pubs & Full On	Independent Free Star Pubs & Bars	BA20 2DL BA21 5DB
Quicksilver Mail	Admiral Taverns Ltd	Pubs & Full On	Admiral Taverns Ltd	BA21 3DB BA20 2RG
- · · · · · · · · · · · · · · · · · · ·				
Yeovil Sports Club Yeovil Bowling & Tennis Club Ld	Independent Free	Registered Club	Independent Free	BA21 3BN BA21 4AS
Yeovil Snooker Club	Independent Free Independent Free	Registered Club Proprietary Club	Independent Free Independent Free	BA21 4A3 BA21 4EJ
South Somerset RAOB Club	Independent Free	Registered Club	Independent Free	BA21 4EJ BA21 4JA
Yeovil Moose Club	Independent Free	Registered Club	Independent Free	BA21 4JA BA21 4LL
Royal Marine Inn	Marston's	Pubs & Full On	Marston's	BA21 5AA
Yeovil Golf Club	Independent Free	Registered Club	Independent Free	BA21 5AA BA21 5BW
Great Western Railway Club	Independent Free	Registered Club	Independent Free	BA21 5DB
Great Lyde	Palmers	Pubs & Full On	Palmers	BA21 5UA
Yellow Wagtail	Wadworth & Co Limited	Pubs & Full On	Wadworth & Co Limited	BA21 5QA
Half Moon Inn	Independent Free	Pubs & Full On	Independent Free	BA21 5TF
Walnut Tree	Independent Free	Pubs & Full On	Independent Free	BA21 711 BA22 7QW
Camelot	Independent Free	Pubs & Full On	Independent Free	BA22 7EX
Sparkford Inn	Marston's	Pubs & Full On	Marston's	BA22 7JH
Mildmay Arms	Independent Free	Pubs & Full On	Independent Free	BA22 7NJ
White Post	Independent Free	Pubs & Full On	Independent Free	BA22 8AR
Marston Inn	Unknown	Pubs & Full On	Unknown	BA22 8BX
Red House	Stonegate Pub Company	Pubs & Full On	Stonegate Pub Company	BA22 9RA
Little Barwick House	Independent Free	Restaurant	Independent Free	BA22 9TD
Royal Oak	*Other Small Retail Groups	Pubs & Full On	*Other Small Retail Groups	BA22 9UD
Bird In Hand	Independent Free	Pubs & Full On	Independent Free	BA 8 0QD
White Horse	Independent Free	Pubs & Full On	Independent Free	BA 8 OBL
Half Moon Inn	Independent Free	Pubs & Full On	Independent Free	BA 8 OEF
Templecombe Sports & Social Club	Independent Free	Registered Club	Independent Free	BA 8 OJZ
Virginia Ash Hotel	Unknown	Pubs & Full On	Unknown	BA 8 OPL
India Cottage	Independent Free	Restaurant	Independent Free	BA 8 OPP
Old Inn	Independent Free	Pubs & Full On	Independent Free	BA 9 8AR
Royal British Legion Club	Independent Free	Registered Club	Independent Free	DT10 2QX
,	1	3	•	



# **CGA LICENCED PREMISES**

© 2021 CACI Limited and all other applicable third party notices (CGA) can be found at www.caci.co.uk/copyrightnotices.pdf

ATLT\_Carpenters ArmsDT9 4JD (15 min cont Area:

Great Britain 2021 Base: Year:

Licence Type	Profile	Per 1000 Pop (Area)	Per 1000 Pop (Base)	Index	0	100	200
Pubs & Full On	69	104.6	84.9	123			
Proprietary Club	5	7.6	8.1	93			
Registered Club	32	48.5	29.9	162			
Restaurant	25	37.9	34.6	110			
Residential	3	4.5	3.5	131			

Name	Description	License Type	Owner Name	Postcode
Trooper Inn	Independent Free	Pubs & Full On	Independent Free	DT10 2JW
Swan Hotel	Unknown	Pubs & Full On	Unknown	DT10 25W
Stalbridge Arms Hotel	Ei Group	Pubs & Full On	Ei Group	DT10 2NF
Skippers	Wadworth & Co Limited	Pubs & Full On	Wadworth & Co Limited	DT 9 3HE
Yetminster Playing Fields Sports Club	Independent Free	Registered Club	Independent Free	DT 9 6LF
Sherborne Football Club Rugby Footbal	•	Registered Club	Independent Free	DT 9 5NS
Sherborne Conservative Club	Independent Free	Registered Club	Independent Free	DT 9 3BJ
Sherborne School Vi Form Club	Independent Free	Registered Club	Independent Free	DT 9 3AP
Cross Keys	Independent Free	Pubs & Full On	Independent Free	DT 9 3BJ
Three Wishes	Independent Free	Restaurant	Independent Free	DT 9 3BJ
Eastbury Hotel	Independent Free	Pubs & Full On	Independent Free	DT 9 3BY
Raf Association Slessor Club	Independent Free	Registered Club	Independent Free	DT 9 3BY
Eastbury House	Independent Free	Residential	Independent Free	DT 9 3BZ
Britannia	Admiral Taverns Ltd	Pubs & Full On	Admiral Taverns Ltd	DT 9 3EH
Weavers Sports & Social Club	Independent Free	Registered Club	Independent Free	DT 9 3EL
George Hotel	Marston's	Pubs & Full On	Marston's	DT 9 3JD
Plume Of Feathers	Wadworth & Co Limited	Pubs & Full On	Wadworth & Co Limited	DT 9 3LN
Half Moon Hotel	Marston's	Pubs & Full On	Marston's	DT 9 3LN
Sherborne Masonic Club	Independent Free	Registered Club	Independent Free	DT 9 3NL
Digby Tap	Independent Free	Pubs & Full On	Independent Free	DT 9 3NS
Bradford Abbas Sport & Recreation Clu	•	Registered Club	Independent Free	DT 9 6RP
Olivers	Independent Free	Restaurant	Independent Free	DT 9 3PU
White Hart	Hall & Woodhouse	Pubs & Full On	Hall & Woodhouse	DT 9 3PX
Grange At Osborne	Independent Free	Pubs & Full On	Independent Free	DT 9 4LA
Carpenters Arms	Admiral Taverns Ltd	Pubs & Full On	Admiral Taverns Ltd	DT 9 4JD
Queens Arms Inn	Independent Free	Pubs & Full On	Independent Free	DT 9 4LR
Kings Arms	Independent Free	Residential	Independent Free	DT 9 4NL
Griffins Head Inn	Independent Free	Pubs & Full On	Independent Free	DT 9 4QE
Compton House Cricket Club	Independent Free	Registered Club	Independent Free	DT 9 4RB
Sherborne Golf Club	Independent Free	Registered Club	Independent Free	DT 9 4RN
Mitre Inn	*Other Small Retail Groups	Pubs & Full On	*Other Small Retail Groups	DT 9 4SA
Rose & Crown	Wadworth & Co Limited	Pubs & Full On	Wadworth & Co Limited	DT 9 4SL
Tippling Philosopher	*Other Small Retail Groups	Pubs & Full On	*Other Small Retail Groups	DT 9 5AQ
Gainsborough Arms	Admiral Taverns Ltd	Pubs & Full On	Admiral Taverns Ltd	DT 9 5BB
Milborne Port Sports And Social Club	Independent Free	Registered Club	Independent Free	DT 9 5EW
White Hart Inn	Independent Free	Pubs & Full On	Independent Free	DT 9 5ND
Rose & Crown Inn	Unknown	Pubs & Full On	Unknown	DT 9 5PD
West End Community Centre	Independent Free	Registered Club	Independent Free	DT 9 6AU
White Hart	Independent Free	Pubs & Full On	Independent Free	DT 9 6LF
Rose & Crown	Admiral Taverns Ltd	Pubs & Full On	Admiral Taverns Ltd	DT 9 6RF
Yess Club	Independent Free	Registered Club	Independent Free	BA21 3AZ
Kings Arms Inn	Hidden Brewery	Pubs & Full On	Hidden Brewery	DT 9 6QD
Chicago Rock	Independent Free	Pubs & Full On	Independent Free	BA20 1NR
Castello	Independent Free	Restaurant	Independent Free	BA20 1DZ
Abbey Friar	Independent Free	Restaurant	Independent Free	DT 9 3EH
William Dampier	Wetherspoon	Pubs & Full On	Wetherspoon	BA20 1LN
Octagon Theatre	Independent Free	Pubs & Full On	Independent Free	BA20 1UX
Cow And Apple	Independent Free	Restaurant	Independent Free	BA20 1HE
Masonic Hall Compasses Club	Independent Free	Registered Club	Independent Free	BA20 1TQ
Yeovil Labour Quendon Centre	Independent Free	Registered Club	Independent Free	BA20 1JW
Ivel Barbarians Rugby Club	Independent Free	Registered Club	Independent Free	BA22 9RA
Texas Rocks	Independent Free	Restaurant	Independent Free	BA20 1LU
Nuffield Health Fitness & Wellbeing Ce	n Cannons Group Ltd	Proprietary Club	Cannons Group Ltd	BA20 1NR



# **CGA LICENCED PREMISES**

© 2021 CACI Limited and all other applicable third party notices (CGA) can be found at www.caci.co.uk/copyrightnotices.pdf

ATLT\_Carpenters ArmsDT9 4JD (15 min cont Area:

Base:

Great Britain 2021 Year:

Licence Type	Profile	Per 1000 Pop (Area)	Per 1000 Pop (Base)	Index	0	100	200
Pubs & Full On	69	104.6	84.9	123			
Proprietary Club	5	7.6	8.1	93			
Registered Club	32	48.5	29.9	162			
Restaurant	25	37.9	34.6	110			
Residential	3	4.5	3.5	131			

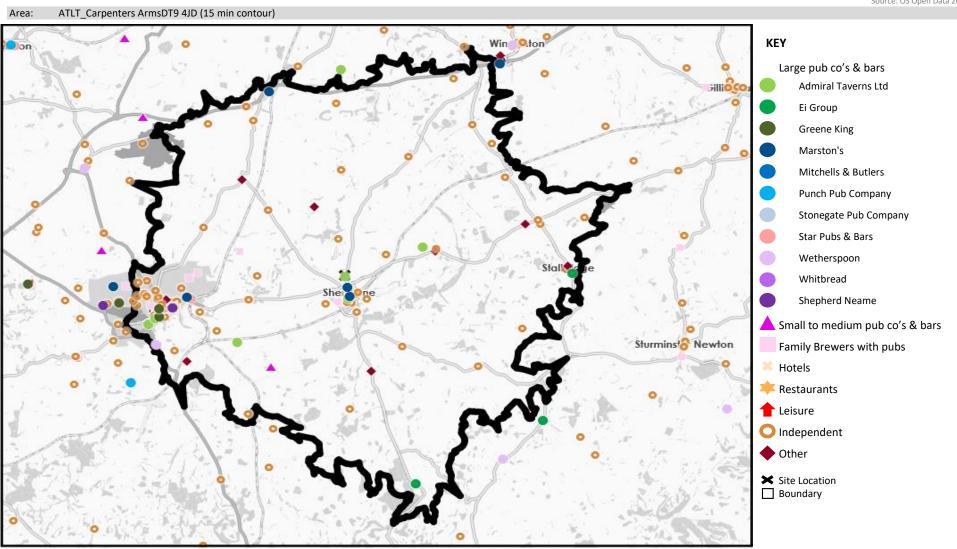
Name	Description	License Type	Owner Name	Postcode
House Many	E: Consum	Duly 0 Full On	El Carrier	DT 0 FON
Hunters Moon	Ei Group	Pubs & Full On	Ei Group	DT 9 5QN
Ask Italian	Azzurri Group Ltd	Restaurant	Azzurri Group Ltd	BA20 1EN
Hollywood Bowl	Original Bowling Company	Proprietary Club	Original Bowling Company	BA20 1NP
Tamburino	Independent Free	Restaurant	Independent Free	BA20 1NB
Da Vinci Restaurant	Independent Free	Restaurant	Independent Free	BA21 4DR
Mem Saab	Independent Free	Restaurant	Independent Free	BA20 1HZ
Karma	Independent Free	Pubs & Full On	Independent Free	BA20 1NR
Green	Independent Free	Restaurant	Independent Free	DT 9 3HY
Westland Leisure Complex	Independent Free	Proprietary Club	Independent Free	BA20 2DD
Henstridge Sports Club	Independent Free	Registered Club	Independent Free	BA 8 0TG
Fortune Palace	Independent Free	Restaurant	Independent Free	DT 9 4RB
Club NEO	Independent Free	Proprietary Club	Independent Free	BA20 1NR
Sparkford Cricket Club	Independent Free	Registered Club	Independent Free	BA22 7JH
Pizza Hut	Pizza Hut UK Ltd	Restaurant	Pizza Hut UK Ltd	BA20 1NP
Folke Golf Centre	Independent Free	Registered Club	Independent Free	DT 9 5HR
Tamburino Gold	Independent Free	Restaurant	Independent Free	DT 9 3NW
Kazbar	Independent Free	Pubs & Full On	Independent Free	BA20 1NB
Keep	Independent Free	Residential	Independent Free	BA20 1QE
Andrea Mattia Alfresco	Independent Free	Restaurant	Independent Free	BA22 7PH
Malee Thai Restaurant	Independent Free	Restaurant	Independent Free	BA20 1NB
Sherborne Castle	Independent Free	Pubs & Full On	Independent Free	DT 9 5NR
Latimer Lodge	Independent Free	Pubs & Full On	Independent Free	BA21 3AQ
Premier Inn	Whitbread Hotels	Pubs & Full On	Whitbread	BA20 1LT
Beefeater	Whitbread	Pubs & Full On	Whitbread	BA20 1LT
Yeovil Sports & Social Club	Independent Free	Registered Club	Independent Free	BA21 3DX
Stockbridge Farm Barn	Independent Free	Pubs & Full On	Independent Free	DT 9 6EP
Nandos	Nandos Restaurants	Restaurant	Nandos Restaurants	BA20 1NB
Kiki	Independent Free	Restaurant	Independent Free	BA20 1EG



### **MAP OF AREA**

© 2021 CACI Limited and all other applicable third party notices (CGA) can be found at www.caci.co.uk/copyrightnotices.pdf

Source: OS Open Data 2018







CATEGORY **GROUP** TYPE MAP WHAT IS ACORN?

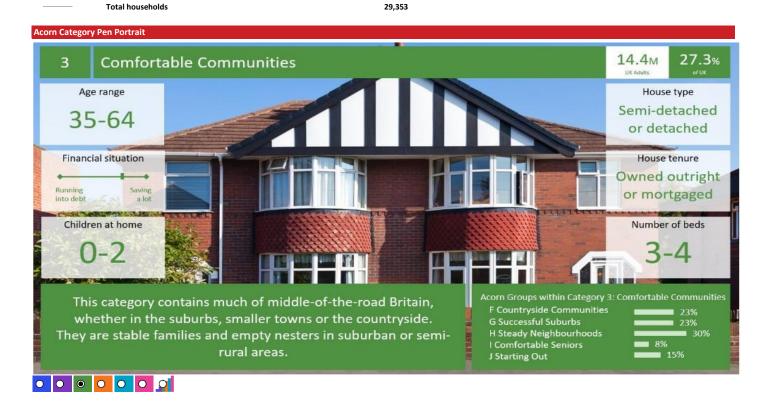
#### **ACORN CATEGORY PROFILE - HOUSEHOLDS**

© 2021 CACI Limited and all other applicable third party notices (Acorn) can be found at www.caci.co.uk/copyrightnotices.pdf

ATLT\_Carpenters ArmsDT9 4JD (15 min contour) Area: Great Britain

Base: 2021 Year:

Acorn Category Description		Area Profile	% for Area	% for Base	Index 0	100	200	
<b>O</b>	1	Affluent Achievers	5,769	19.7	22.0	89		
0	2	Rising Prosperity	452	1.5	10.1	15		
<b>(</b>	3	Comfortable Communities	10,730	36.6	26.2	139		
$\bigcirc$	4	Financially Stretched	8,000	27.3	23.7	115		
0	5	Urban Adversity	4,262	14.5	17.6	82		
	6	Not Private Households	140	0.5	0.3	143		
	Graph							









CATEGORY GROUP TYPE MAP WHAT IS ACORN?

#### **ACORN GROUP PROFILE - HOUSEHOLDS**

© 2021 CACI Limited and all other applicable third party notices (Acorn) can be found at www.caci.co.uk/copyrightnotices.pdf

Area: ATLT\_Carpenters ArmsDT9 4JD (15 min contour)

Base: Great Britain

Base: Great | Year: 2021



Acorn Group Pen Portrait

#### **Countryside Communities**

3.4M



Older people with leisure interests reflecting rural locations. These are areas of the lowest population densities in the country, ranging from remote farming areas to smaller villages and housing on the outskirts of smaller towns.









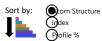
CATEGORY GROUP TYPE MAP WHAT IS ACORN?

#### **ACORN TYPE PROFILE - HOUSEHOLDS**

Area: ATLT\_Carpenters ArmsDT9 4JD (15 min contour)

© 2021 CACI Limited and all other applicable third party notices (Acorn) can be found at www.caci.co.uk/copyrightnotices.pdf

Base: Great Britain Year: 2021



Language	ear: 2021							Pofile %
1.	corn Type Description			Area Profile	% for Area	% for Base	Index	0 100 20
1.4.   Sociolar environment   1.4.								
1.5.4   Asset rich families   G88   2.4   2.6   0.1   1.5		1.A.2	Metropolitan money	0	0.0	0.2	0	
1.010   Settler of Mullagers   1.078   3.0   192   1.078   1		1.B.5 1.B.6 1.B.7 1.B.8	Wealthy countryside commuters Financially comfortable families Affluent professionals Prosperous suburban families	975 209 4 46	3.3 0.7 0.0 0.2	2.4 2.2 0.9 1.5	138 32 2 10	<b>=</b>
2.0   1.1   Tournet positions   1.2   1.		1.C.11 1.C.12	Settled suburbia, older people Retired and empty nesters	314 1,298	1.1 4.4	2.9 2.5	37 <b>178</b>	_=
2.0.15   Younger professionals in smaller flats   0   0.0   0.5   0.0   0.0   0.5   0.0   0.0   0.5   0.0   0.0   0.5   0.0		2.044	Taurahaura sasaran di kana		0.0	0.7		
2.1.8   Career driven young families   381   1.3   1.9   69		2.D.15 2.D.16	Younger professionals in smaller flats Metropolitan professionals	0	0.0 0.0	1.5 0.8	0 0	
3.		2.E.19	First time buyers in small, modern homes	71	0.2	3.3	7	_
3.6_24 Comfortably-Off Families in modern housing   768   2.6   2.6   99   3   3.6_25   Eager family homes, multi-tentin cares   0 0 0 0 0 8   0   3.6_25   Eager family homes, multi-tentin cares   0 0 0 0 0 8   0   3.6_25   Eager family homes, multi-tentin cares   0 0 0 0 0 8   0   3.6_25	3.F Countryside Communities	3.F.22	Older couples and families in rural areas	327	1.1	1.1	105	=
3.1.127   Suburban semis, conventional attitudes   887   3.0   3.4   88   88   3.128   Suburban semis, conventional attitudes   3.1.129   Suburban semis, conventional attitudes   3.1.129   Stabilished suburbs, older families   790   2.7   2.3   116		3.G.25	Larger family homes, multi-ethnic areas	0	0.0	0.8	0	
3.1.30   Older people, neat and tidy neighbourhoods   1.179   4.0   2.4   166		3.H.28	Owner occupied terraces, average income	48	0.2	1.6	10	<del></del> .
3.1.32   Educated Families in terraces, young children   393   1.3   2.1   64								
4.K3t   4.K3t   5   5   5   5   5   5   5   5   5	3.3 Starting Out							_
4.1. Modest Means 4.1.35 Term-time terraces 4.1.36 (Ax.36 Educated young people in flats and tenements 0 0 0.0 0.3 0 1.7 0 1.7 0 1.7 0 0 1.7 0 1.7 0 0 1.7 0 1.7 0 1.7 0 0 1.7 0 1.7 0 0 1.7 0 1.7 0 1.7 0 0 1.7 0 1.7 0 1.7 0 0 1.7 0 1.7 0 0 1.7 0 1.7 0 0 1.7 0 1.7 0 1.7 0 0 1.7 0 1.7 0 1.7 0 0 1.7 0 1.7 0 0 1.7 0 1.7 0 1.7 0 1.7 0 1.7 0 1.7 0 1.7 0 1.7 0 1.7 0 1.7 0 0 1.7 0 1.7 0 1.7 0 1.7 0 1.7 0 1.7 0 1.7 0 1.7 0 1.7 0 1.7 0 0.7 0 1.7 0 1.7 0 1.7 0 1.7 0 1.7 0 1.7 0 1.7 0 1.7 0 1.7 0 1.7 0 0.7 0 1								
AL.37   Low cost flats in suburban areas   427   1.5   1.4   103   1.4   1.3   1.4   1.3   1.4   1.3   1.4   1.3   1.4   1.3   1.4   1.3   1.4   1.3   1.4   1.3   1.4   1.3   1.4   1.3   1.4   1.3   1.4   1.3   1.4	41 Modest Means	4.K.35	Term-time terraces	0	0.0	0.3	0	
A,M.4   Labouring semi-rural estates   992   3.4   1.6   212   4   4   4   4   5   5   5   5   5   5		4.L.38 4.L.39	Semi-skilled workers in traditional neighbourhoods Fading owner occupied terraces	1,140 1,202	3.9 4.1	2.6 2.9	148 142	<u>_</u> =
4.N.45   Elderly people in social housing, semis and terraces   402   1.4   0.8   175   4.N.46   Elderly people in social rented flats   332   1.1   1.1   1.04   4.N.47   Low income older people in smaller semis   680   2.3   2.3   102   4.N.48   Pensioners and singles in social rented flats   201   0.7   1.8   39    Urban Adversity   5.O Young Hardship   5.O.49   Young families in low cost private flats   5.O.50   Struggling younger people in mixed tenure   989   3.4   1.7   193   5.O.51   Young people in small, low cost terraces   162   0.6   2.3   2.4    5.P. Struggling Estates   5.P.52   Poorer families, many children, terraced housing   5.P.53   Low income terraces   0   0.0   0.9   0   5.P.53   Low income terraces   0   0.0   0.9   0   5.P.54   Multi-ethnic, purpose-built estates   0   0.0   0.9   0   5.P.55   Deprived and ethnically diverse in flats   0   0.0   0.8   0   5.P.56   Low income large families in social rented semis   594   2.0   1.6   123    5.Q.57   Social rented flats, families and single parents   405   1.4   1.5   91   5.Q.58   Singles and young families, some receiving benefits   444   1.5   1.8   84   5.Q.59   Deprived areas and high-rise flats   268   0.9   2.0   45    Not Private Households   6.R.60   Active communal population   10   0.0   0.1   59   6.R.61   Inactive communal population   130   0.4   0.3   161   6.R.62   Business areas without resident population   0   0   0   0   6.R.63   Business areas without resident population   0   0   0   0   6.R.64   Inactive communal population   0   0   0   0   6.R.65   Business areas without resident population   0   0   0   0   6.R.66   Communal population   130   0.4   0.3   161   6.R.67   Communal population   130   0.4   0.3   161   6.R.68   Communal population   130   0.4   0.3   161   6.R.69   Communal population   130   0.4   0.3   161   6.R.60   Communal population   130   0.4   0.3   161   6.R.61   Communal population   130   0.4   0.3   161   6.R.62   Communal population   130   0.4   0.3   161   6.R.61   Communal population	4.M Striving Families	4.M.42 4.M.43	Struggling young families in post-war terraces Families in right-to-buy estates	1,094 760	3.7 2.6	1.7 2.1	223 125	
S.O. Young Hardship   S.O. 49   Young families in low cost private flats   968   3.3   2.1   154   1.7   193   1.7   1.7   193   1.7   1.7   193   1.7   1.7   193   1.7   1.7   193   1.7   1	4.N Poorer Pensioners	4.N.46 4.N.47	Elderly people in social rented flats  Low income older people in smaller semis	332 680	1.1 2.3	1.1 2.3	104 102	
S.O.50   Struggling younger people in mixed tenure   989   3.4   1.7   193								
S.P.52   Poorer families, many children, terraced housing   S.P.53   Low income terraces   0 0.00 0.9 0   0.00 0.9   0   0.00 0.9   0   0.00 0.9   0   0.00 0.9   0   0.00 0.9   0   0.00 0.00	5.P Struggling Estates	5.0.50	Struggling younger people in mixed tenure	989	3.4	1.7	193	
5.Q.57   Social rented flats, families and single parents   405   1.4   1.5   91		5.P.53 5.P.54 5.P.55	Low income terraces Multi-ethnic, purpose-built estates Deprived and ethnically diverse in flats	0 0 0	0.0 0.0 0.0	0.9 1.2 0.8	0 0 0	=
6.R Not Private Households 6.R.60   Active communal population   10   0.0   0.1   59   10   10   10   10   10   10   10   1		5.Q.58	Singles and young families, some receiving benefits	444	1.5	1.8	84	_==
Total households 29,353		6.R.61	Inactive communal population	130	0.4	0.3	161	
			Total households	29,353				





**CATEGORY GROUP TYPE** MAP WHAT IS ACORN?

#### **DOMINANT ACORN GROUP - HOUSEHOLDS**

© 2021 CACI Limited and all other applicable third party notices (Acorn) can be found at www.caci.co.uk/copyrightnotices.pdf

Source: OS Open Data 2018



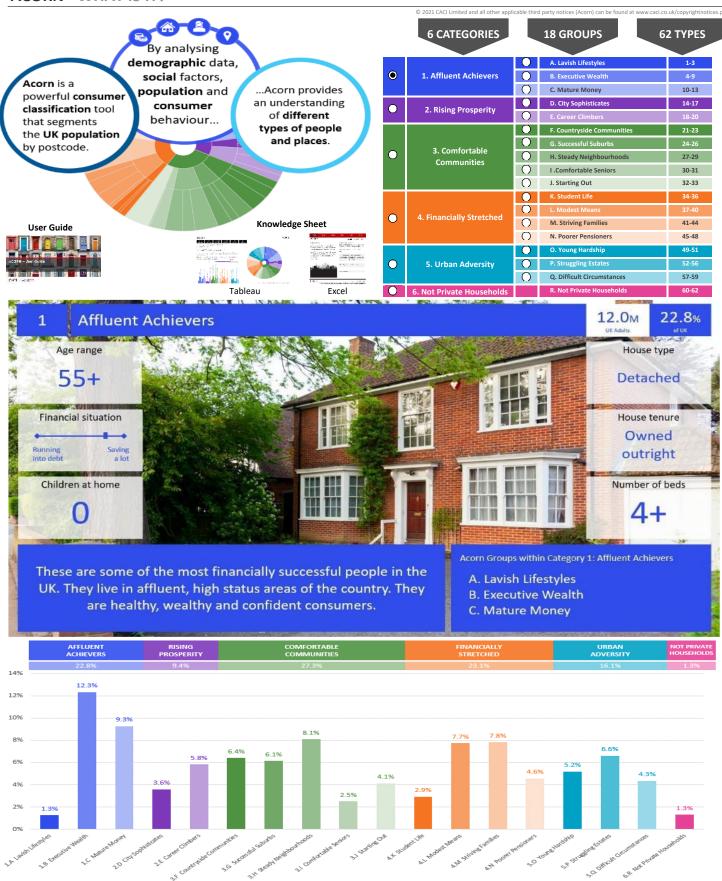






CATEGORY GROUP TYPE MAP WHAT IS ACORN?

#### **ACORN - WHAT IS IT?**



United Kingdom