



CATEGORY **GROUP** TYPE MAP WHAT IS ACORN?

ACORN CATEGORY PROFILE - HOUSEHOLDS

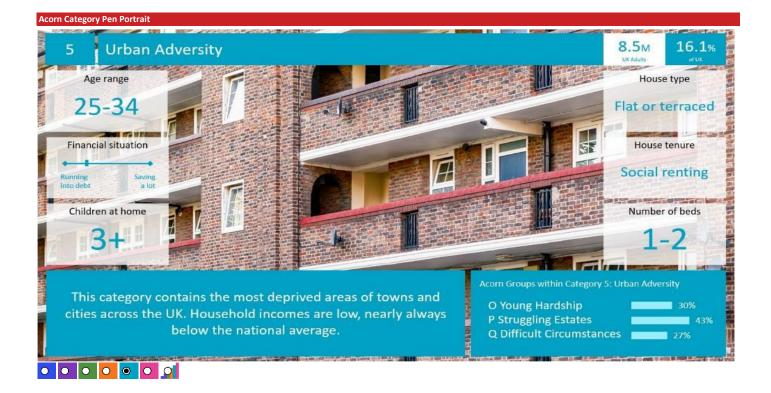
ATOM_Boars HeadSY11 1AF (0.62 Mile contour) Area: Great Britain

Total households

Base: 2021 Year:

Acorn Category Description			Area Profile	% for Area	% for Base	Index 0	100	200
0	1	Affluent Achievers	685	15.8	22.0	72		
Ō	2	Rising Prosperity	40	0.9	10.1	9		
0	3	Comfortable Communities	1,081	24.9	26.2	95		
O	4	Financially Stretched	1,132	26.0	23.7	110		
<u> </u>	5	Urban Adversity	1,401	32.2	17.6	183		
0	6	Not Private Households	7	0.2	0.3	48		
o	Graph	1						

4,346









CATEGORY GROUP TYPE MAP WHAT IS ACORN?

ACORN GROUP PROFILE - HOUSEHOLDS

© 2021 CACI Limited and all other applicable third party notices (Acorn) can be found at www.caci.co.uk/copyrightnotices.pdf

Area: ATOM_Boars HeadSY11 1AF (0.62 Mile contour)

Base: Great Britain Year: 2021

1.B Exc 1.C Ma 2. Rising Prosp 2.D Cit	vish Lifestyles ecutive Wealth ature Money	0 174 511	0.0 4.0 11.8	1.1	0 36	
1.B Ext 1.C Ma 2. Rising Prosp 2.D Cit	ecutive Wealth ature Money perity	174	4.0	11.2		
1.C Ma 2. Rising Prosp 2.D Cit	ature Money perity				36	
2. Rising Prosp	perity	511	11.8			
2.D Cit	•			9.6	122	
	y Sophisticates					
2.E Ca		0	0.0	4.0	0	
	reer Climbers	40	0.9	6.2	15	
3. Comfortable	e Communities					
3.F Co	untryside Communities	82	1.9	5.7	33	
3.G Su	ccessful Suburbs	280	6.4	5.9	109	
3.H Ste	eady Neighbourhoods	233	5.4	7.4	73	
3.I Co	mfortable Seniors	255	5.9	2.9	202	
3.J Sta	arting Out	231	5.3	4.3	122	
4. Financially	Stretched					
4.K Stu	udent Life	0	0.0	2.4	0	
4.L Mo	odest Means	691	15.9	7.9	201	
4.M Str	riving Families	133	3.1	7.5	41	
4.N Po	orer Pensioners	308	7.1	5.9	120	
5. Urban Adve	rsity					
5.O Yo	ung Hardship	1,223	28.1	6.1	458	
5.P Str	ruggling Estates	19	0.4	6.1	7	
5.Q Dif	fficult Circumstances	159	3.7	5.3	68	
6. Not Private	Households					
6.R No	ot Private Households	7	0.2	0.3	48	







CATEGORY GROUP TYPE MAP WHAT IS ACORN?

ACORN TYPE PROFILE - HOUSEHOLDS

ATOM_Boars HeadSY11 1AF (0.62 Mile contour)

Base: Great Britain © 2021 CACI Limited and all other applicable third party notices (Acorn) can be found at www.caci.co.uk/copyrightnotices.pdf





orn Type Description			Area Profile	% for Area	% for Base	Index	0 100
Affluent Achievers							
A Lavish Lifestyles	1.A.1 1.A.2 1.A.3	Exclusive enclaves Metropolitan money Large house luxury	0 0 0	0.0 0.0 0.0	0.1 0.2 0.9	0 0 0	
.B Executive Wealth	1.B.4 1.B.5 1.B.6 1.B.7 1.B.8 1.B.9	Asset rich families Wealthy countryside commuters Financially comfortable families Affluent professionals Prosperous suburban families Well-off edge of towners	156 0 9 0 7 2	3.6 0.0 0.2 0.0 0.2 0.0	2.6 2.4 2.2 0.9 1.5 1.6	137 0 9 0 11 3	\equiv
.C Mature Money	1.C.11 1.C.12	Better-off villagers Settled suburbia, older people Retired and empty nesters Upmarket downsizers	6 48 428 29	0.1 1.1 9.8 0.7	3.0 2.9 2.5 1.3	5 39 397 51	=-
Rising Prosperity D City Sophisticates	2.0.44	Taurahaura asamaralitana		0.0	0.7	0	
F. Caucau Climbana	2.D.15 2.D.16	Townhouse cosmopolitans Younger professionals in smaller flats Metropolitan professionals Socialising young renters	0 0 0	0.0 0.0 0.0 0.0	0.7 1.5 0.8 1.0	0 0 0 0	
.E Career Climbers Comfortable Communities	2.E.18 2.E.19 2.E.20	Career driven young families First time buyers in small, modern homes Mixed metropolitan areas	17 23 0	0.4 0.5 0.0	1.9 3.3 1.0	21 16 0	
.F Countryside Communities	3.F.21 3.F.22 3.F.23	Farms and cottages Older couples and families in rural areas Owner occupiers in small towns and villages	0 0 82	0.0 0.0 1.9	1.5 1.1 3.2	0 0 59	
.G Successful Suburbs	3.G.25	Comfortably-off families in modern housing Larger family homes, multi-ethnic areas Semi-professional families, owner occupied neighbourhoods	156 0 124	3.6 0.0 2.9	2.6 0.8 2.4	136 0 118	
.H Steady Neighbourhoods	3.H.27 3.H.28 3.H.29	Suburban semis, conventional attitudes Owner occupied terraces, average income Established suburbs, older families	207 1 25	4.8 0.0 0.6	3.4 1.6 2.3	138 1 25	
3.I Comfortable Seniors	3.I.30 3.I.31	Older people, neat and tidy neighbourhoods Elderly singles in purpose-built accommodation	158 97	3.6 2.2	2.4 0.5	151 455	
3.J Starting Out	3.J.32 3.J.33	Educated families in terraces, young children Smaller houses and starter homes	94 137	2.2 3.2	2.1 2.3	103 140	_
Financially Stretched .K Student Life							
I.L Modest Means	4.K.34 4.K.35 4.K.36	Student flats and halls of residence Term-time terraces Educated young people in flats and tenements	0 0 0	0.0 0.0 0.0	0.4 0.3 1.7	0 0 0	
	4.L.37 4.L.38 4.L.39 4.L.40	Low cost flats in suburban areas Semi-skilled workers in traditional neighbourhoods Fading owner occupied terraces High occupancy terraces, culturally diverse family areas	55 415 221 0	1.3 9.5 5.1 0.0	1.4 2.6 2.9 1.0	90 363 177 0	_==
M Striving Families	4.M.42 4.M.43	Labouring semi-rural estates Struggling young families in post-war terraces Families in right-to-buy estates Post-war estates, limited means	0 7 89 37	0.0 0.2 2.0 0.9	1.6 1.7 2.1 2.2	0 10 99 39	
.N Poorer Pensioners	4.N.45 4.N.46 4.N.47	Pensioners in social housing, semis and terraces Elderly people in social rented flats Low income older people in smaller semis Pensioners and singles in social rented flats	63 20 55 170	1.4 0.5 1.3 3.9	0.8 1.1 2.3 1.8	185 42 56 222	
Urban Adversity O Young Hardship							
.P Struggling Estates	5.0.50	Young families in low cost private flats Struggling younger people in mixed tenure Young people in small, low cost terraces	269 484 470	6.2 11.1 10.8	2.1 1.7 2.3	288 638 480	
	5.P.53 5.P.54 5.P.55	Poorer families, many children, terraced housing Low income terraces Multi-ethnic, purpose-built estates Deprived and ethnically diverse in flats Low income large families in social rented semis	19 0 0 0	0.4 0.0 0.0 0.0 0.0	1.6 0.9 1.2 0.8 1.6	27 0 0 0 0	
Q Difficult Circumstances	5.Q.57 5.Q.58	Social render flats, families and single parents Singles and young families, some receiving benefits Deprived areas and high-rise flats	55 22 82	1.3 0.5 1.9	1.5 1.8 2.0	83 28 93	-
Not Private Households R Not Private Households	6.R.60	Active communal population	0	0.0	0.1	0	
	6.R.61	Inactive communal population Business areas without resident population	7	0.2	0.3 0	59 0	



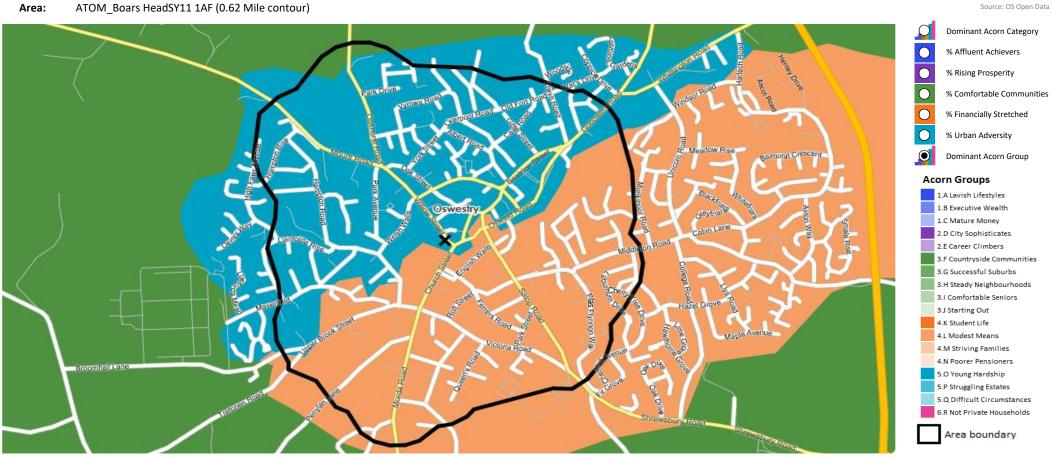


CATEGORY GROUP TYPE MAP WHAT IS ACORN?

DOMINANT ACORN GROUP - HOUSEHOLDS

© 2021 CACI Limited and all other applicable third party notices (Acorn) can be found at www.caci.co.uk/copyrightnotices.pdf

Source: OS Open Data 2018



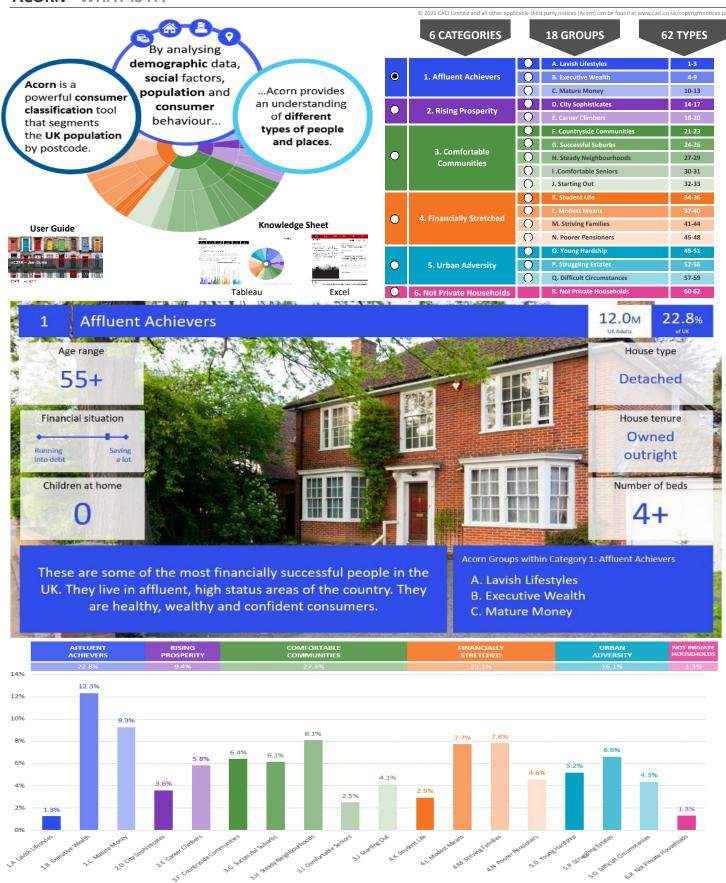






CATEGORY GROUP TYPE MAP WHAT IS ACORN?

ACORN - WHAT IS IT?



United Kingdom



CGA LICENCED PREMISES

© 2021 CACI Limited and all other applicable third party notices (CGA) can be found at www.caci.co.uk/copyrightnotices.pdf

Area: ATOM_Boars HeadSY11 1AF (0.62 Mile contons Base: Great Britain

Year: 2021

Licence Type	Profile	Per 1000 Pop (Area)	Per 1000 Pop (Base)	Index	0	100	200
Pubs & Full On	21	238.2	84.9	281			
Proprietary Club	1	11.3	8.1	139			
Registered Club	2	22.7	29.9	76			
Restaurant	10	113.4	34.6	328			
Residential	0	0.0	3.5	0			

Name	Description	License Type	Owner Name	Postcode
Plough	*Other Small Retail Groups	Pubs & Full On	*Other Small Retail Groups	SY11 1QE
Ye Olde White Lion	Punch Pub Company	Pubs & Full On	Punch Pub Company	SY11 1QL
Railway Tavern	*Other Small Retail Groups	Pubs & Full On	*Other Small Retail Groups	SY11 1HL
Boars Head	Admiral Taverns Ltd	Pubs & Full On	Admiral Taverns Ltd	SY11 1AF
Oswestry Conservative Club	Independent Free	Registered Club	Independent Free	SY11 2PA
Sebastians	Independent Free	Restaurant	Independent Free	SY11 1AQ
Butchers Arms	Amber Taverns	Pubs & Full On	Amber Taverns	SY11 1JL
Three Pigeons	Independent Free	Pubs & Full On	Independent Free	SY11 1NF
George Hotel	Stonegate Pub Company	Pubs & Full On	Stonegate Pub Company	SY11 1PZ
Oswestry Combined Ex-Servicemens Clu		Registered Club	Independent Free	SY11 1PX
Castle Tavern	Unknown	Pubs & Full On	Unknown	SY11 1PZ
Red Lion	*Other Small Retail Groups	Pubs & Full On	*Other Small Retail Groups	SY11 1PZ
Simla Restaurant	Independent Free	Restaurant	Independent Free	SY11 1QG
Oswestry Nahling	Independent Free	Restaurant	Independent Free	SY11 1QG
Golden Lion	*Other Small Retail Groups	Pubs & Full On	*Other Small Retail Groups	SY11 2AA
Raj Mahal Restaurant	Independent Free	Restaurant	Independent Free	SY11 2NN
Black Lion	Independent Free	Pubs & Full On	Independent Free	SY11 2RJ
Oak	Independent Free	Pubs & Full On	Independent Free	SY11 2SU
Olde Vaults	Unknown	Pubs & Full On	Unknown	SY11 2SP
Fox Inn	Independent Free	Pubs & Full On	Independent Free	SY11 2SU
Wynnstay Hotel	Independent Free	Pubs & Full On	Independent Free	SY11 2SZ
Kings Head Inn	Star Pubs & Bars	Pubs & Full On	Star Pubs & Bars	SY11 2SP
Gibsons	Independent Free	Proprietary Club	Independent Free	SY11 1PY
Griffin Inn	Independent Free	Pubs & Full On	Independent Free	SY11 1QA
Knock & Snitch	Independent Free	Pubs & Full On	Independent Free	SY11 2NG
Wilfred Owen	Wetherspoon	Pubs & Full On	Wetherspoon	SY11 1AF
Prezzo	Prezzo plc	Restaurant	Prezzo plc	SY11 2SP
China Palace	Independent Free	Restaurant	Independent Free	SY11 1HL
Red Rose	Independent Free	Restaurant	Independent Free	SY11 1AQ
Townhouse	Independent Free	Restaurant	Independent Free	SY11 1AQ
Lepones	Independent Free	Restaurant	Independent Free	SY11 1RE
Cemist	Independent Free	Pubs & Full On	Independent Free	SY11 2SU
Bastion Alehouse	Independent Free	Pubs & Full On	Independent Free	SY11 2NL
Fired Kitchen	Independent Free	Restaurant	Independent Free	SY11 1QE



MAP OF AREA

© 2021 CACI Limited and all other applicable third party notices (CGA) can be found at www.caci.co.uk/copyrightnotices.pdf Source: OS Open Data 2018

