

CGA LICENCED PREMISES

© 2021 CACI Limited and all other applicable third party notices (CGA) can be found at www.caci.co.uk/copyrightnotices.pdf

Area: ATLT_AngelCF82 7PH (1 Mile contour)
Base: Great Britain
Year: 2021

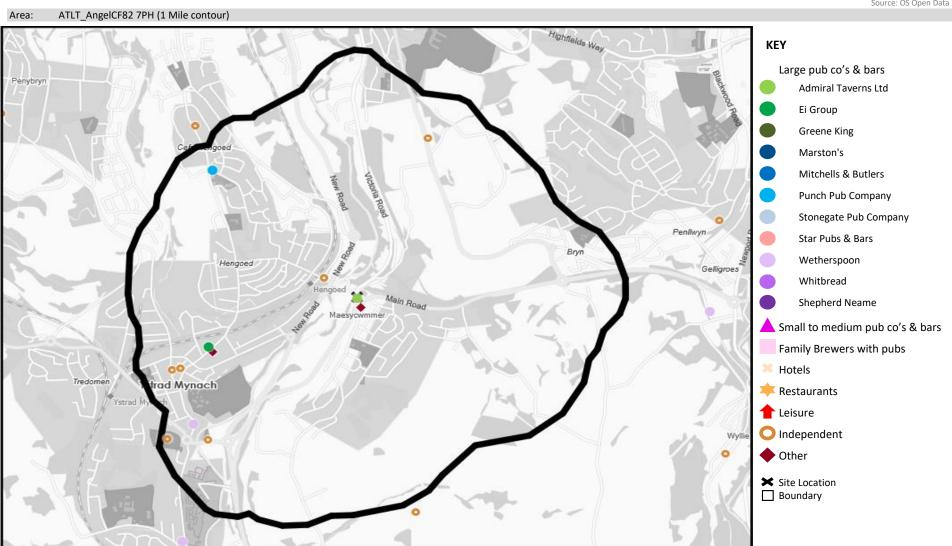
Licence Type	Profile	Per 1000 Pop (Area)	Per 1000 Pop (Base)	Index	0	100	200
Pubs & Full On	7	82.3	84.9	97		100	
Proprietary Club	2	23.5	8.1	289			
Registered Club	2	23.5	29.9	79			
Restaurant	2	23.5	34.6	68			
Residential	0	0.0	3.5	0			

Name	Description	License Type	Owner Name	Postcode
Maesycwmmer Inn	*Other Small Retail Groups	Pubs & Full On	*Other Small Retail Groups	CF82 7PJ
Royal Oak	Stonegate Pub Company	Pubs & Full On	Stonegate Pub Company	CF82 7DY
New Cottage Dance Studios	Independent Free	Proprietary Club	Independent Free	CF82 7ED
Cross Keys Inn	Punch Pub Company	Pubs & Full On	Punch Pub Company	CF82 7HN
Spice Tree	Independent Free	Restaurant	Independent Free	CF82 7PH
Angel Inn	Admiral Taverns Ltd	Pubs & Full On	Admiral Taverns Ltd	CF82 7PH
Coal Hole Inn	Independent Free	Pubs & Full On	Independent Free	NP12 2QE
Penallta Rugby And Football Club	Independent Free	Registered Club	Independent Free	CF82 7XW
Beech Tree Hotel	Ei Group	Pubs & Full On	Ei Group	CF82 7AB
Viceroy Of India	Independent Free	Restaurant	Independent Free	CF82 7AP
Ystrad Mynach Non-Political Club	Independent Free	Registered Club	Independent Free	CF82 7AA
Junction Inn	Independent Free	Pubs & Full On	Independent Free	CF82 7RA
Top Ten Palace	*Other Small Retail Groups	Proprietary Club	*Other Small Retail Groups	CF82 7AE



MAP OF AREA

© 2021 CACI Limited and all other applicable third party notices (CGA) can be found at www.caci.co.uk/copyrightnotices.pdf Source: OS Open Data 2018







ACORN CATEGORY PROFILE - HOUSEHOLDS

© 2021 CACI Limited and all other applicable third party notices (Acorn) can be found at www.caci.co.uk/copyrightnotices.p

Area: ATLT_AngelCF82 7PH (1 Mile contour)

Base: Great Britain Year: 2021

Acorn Cat	egory D	escription	Area Profile	% for Area	% for Base	Index 0	100	200
0	1	Affluent Achievers	321	9.1	22.0	41		
0	2	Rising Prosperity	49	1.4	10.1	14		
0	3	Comfortable Communities	1,192	33.7	26.2	129		
(4	Financially Stretched	1,779	50.4	23.7	212		
\bigcirc	5	Urban Adversity	183	5.2	17.6	29		
0	6	Not Private Households	9	0.3	0.3	76		
O	Grapi	h						









ACORN GROUP PROFILE - HOUSEHOLDS


© 2021 CACI Limited and all other applicable third party notices (Acorn) can be found at www.caci.co.uk/copyrightnotices.pdf

Area: ATLT_AngelCF82 7PH (1 Mile contour)

Base: Great Britain

Year: 2021







acorn

CATEGORY GROUP TYPE MAP WHAT IS ACORN?

ACORN TYPE PROFILE - HOUSEHOLDS

Area: ATLT_AngelCF82 7PH (1 Mile contour)

e: Great Britain

Base: Great Year: 2021



						Pofile %
orn Type Description		Area Profile	% for Area	% for Base	Index	0 100
Affluent Achievers 1.A Lavish Lifestyles						
1.B Executive Wealth	1.A.1 Exclusive enclaves 1.A.2 Metropolitan money 1.A.3 Large house luxury	0 0 0	0.0 0.0 0.0	0.1 0.2 0.9	0 0 0	
	Asset rich families Best rich families Wealthy countryside commuters Financially comfortable families Affluent professionals Prosperous suburban families Well-off edge of towners	44 0 127 0 0 0 4	1.2 0.0 3.6 0.0 0.0	2.6 2.4 2.2 0.9 1.5 1.6	48 0 163 0 0 7	=
1.C Mature Money	1.C.10 Better-off villagers 1.C.11 Settled suburbia, older people 1.C.12 Retired and empty nesters 1.C.13 Upmarket downsizers	7 58 81 0	0.2 1.6 2.3 0.0	3.0 2.9 2.5 1.3	7 57 92 0	=
Rising Prosperity 2.D City Sophisticates						
	2.D.14 Townhouse cosmopolitans 2.D.15 Younger professionals in smaller flats 2.D.16 Metropolitan professionals 2.D.17 Socialising young renters	0 0 0 0	0.0 0.0 0.0 0.0	0.7 1.5 0.8 1.0	0 0 0	
2.E Career Climbers	2.E.18 Career driven young families 2.E.19 First time buyers in small, modern homes 2.E.20 Mixed metropolitan areas	45 4 0	1.3 0.1 0.0	1.9 3.3 1.0	68 3 0	
Comfortable Communities 3.F Countryside Communities						
3.G Successful Suburbs	3.F.21 Farms and cottages 3.F.22 Older couples and families in rural areas 3.F.23 Owner occupiers in small towns and villages	13 0 134	0.4 0.0 3.8	1.5 1.1 3.2	25 0 120	
	3.G.24 Comfortably-off families in modern housing 3.G.25 Larger family homes, multi-ethnic areas 3.G.26 Semi-professional families, owner occupied neigh	263 0 bourhoods 0	7.4 0.0 0.0	2.6 0.8 2.4	282 0 0	
3.H Steady Neighbourhoods	3.H.27 Suburban semis, conventional attitudes 3.H.28 Owner occupied terraces, average income 3.H.29 Established suburbs, older families	535 2 95	15.1 0.1 2.7	3.4 1.6 2.3	440 4 115	
3.I Comfortable Seniors	3.I.30 Older people, neat and tidy neighbourhoods 3.I.31 Elderly singles in purpose-built accommodation	88 0	2.5 0.0	2.4 0.5	103 0	
3.J Starting Out	3.J.32 Educated families in terraces, young children Smaller houses and starter homes	0 62	0.0 1.8	2.1 2.3	0 78	
Financially Stretched 4.K Student Life						
4.L Modest Means	4.K.34 Student flats and halls of residence 4.K.35 Term-time terraces 4.K.36 Educated young people in flats and tenements	0 0 0	0.0 0.0 0.0	0.4 0.3 1.7	0 0 0	
	4.L.37 Low cost flats in suburban areas 4.L.38 Semi-skilled workers in traditional neighbourhood 4.L.39 Fading owner occupied terraces 4.L.40 High occupancy terraces, culturally diverse family	570	0.5 13.1 16.1 0.0	1.4 2.6 2.9 1.0	36 498 560 0	
I.M Striving Families	4.M.41 Labouring semi-rural estates 4.M.42 Struggling young families in post-war terraces 4.M.43 Families in right-to-buy estates 4.M.44 Post-war estates, limited means	0 5 356 0	0.0 0.1 10.1 0.0	1.6 1.7 2.1 2.2	0 8 485 0	=-
4.N Poorer Pensioners	4.N.45 Pensioners in social housing, semis and terraces 4.N.46 Elderly people in social rented flats 4.N.47 Low income older people in smaller semis 4.N.48 Pensioners and singles in social rented flats	0 0 315 53	0.0 0.0 8.9 1.5	0.8 1.1 2.3 1.8	0 0 392 85	
Urban Adversity 5.0 Young Hardship						
	5.O.49 Young families in low cost private flats 5.O.50 Struggling younger people in mixed tenure 5.O.51 Young people in small, low cost terraces	16 42 40	0.5 1.2 1.1	2.1 1.7 2.3	21 68 50	
5.P Struggling Estates	5.P.52 Poorer families, many children, terraced housing 5.P.53 Low income terraces 5.P.54 Multi-ethnic, purpose-built estates 5.P.55 Deprived and ethnically diverse in flats 5.P.56 Low income large families in social rented semis	0 0 0 0 85	0.0 0.0 0.0 0.0 2.4	1.6 0.9 1.2 0.8 1.6	0 0 0 0 146	
5.Q Difficult Circumstances	5.Q.57 Social rented flats, families and single parents 5.Q.58 Singles and young families, some receiving benefi 5.Q.59 Deprived areas and high-rise flats	0 0 0	0.0 0.0 0.0	1.5 1.8 2.0	0 0 0	
Not Private Households 6.R Not Private Households						
	6.R.60 Active communal population 6.R.61 Inactive communal population 6.R.62 Business areas without resident population	0 9 0	0.0 0.3 0	0.1 0.3 0	0 93 0	
	Total households	3,533				





DOMINANT ACORN GROUP - HOUSEHOLDS

© 2021 CACI Limited and all other applicable third party notices (Acorn) can be found at www.caci.co.uk/copyrightnotices.pdf

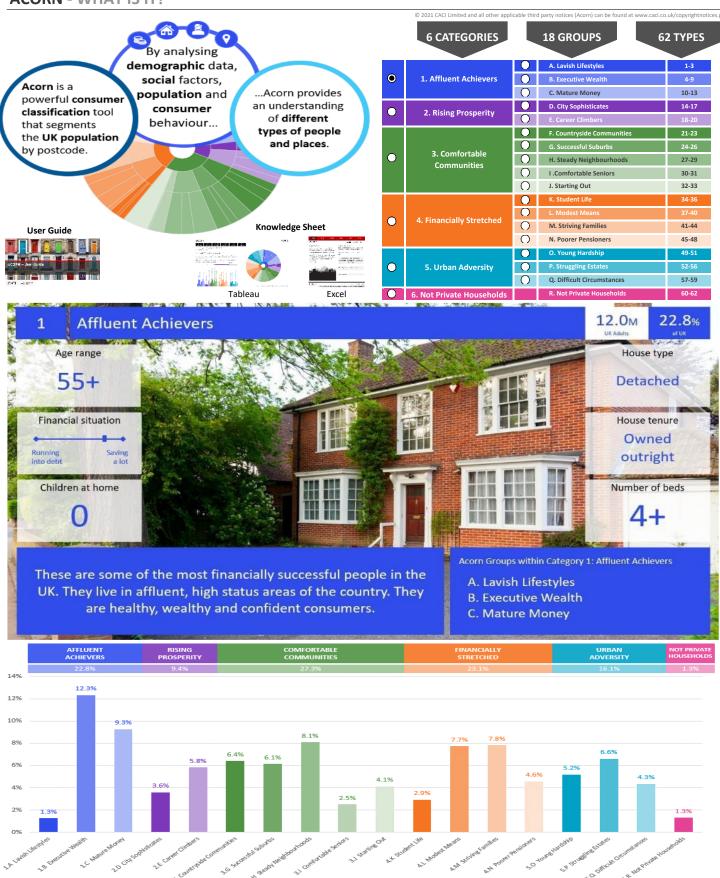








ACORN - WHAT IS IT?



United Kingdom